

CITY COUNCIL 345 6th Street, Suite 100, Bremerton, WA 98337 - Phone (360) 473-5280

## WEDNESDAY, NOVEMBER 1, 2023 CITY COUNCIL HYBRID MEETING AGENDA

Most Council Members and staff will be participating in the meeting in-person, and the public is invited to attend. Or beginning at 5:30 PM, the public may participate remotely through one of the following options:

- To stream online only (via BKAT Feed, with no interaction possible): <a href="https://bremerton.vod.castus.tv/vod/?live=ch1&nav=live">https://bremerton.vod.castus.tv/vod/?live=ch1&nav=live</a>
- Members of the public are invited to join the Zoom Meeting by clicking on the link below: https://us02web.zoom.us/j/89694813320?pwd=Z0JvSXNhSFp1c0xhL1NxUjRhN20xUT09
- Or One tap mobile:
  US: +12532050468,,89694813320#,...\*173061# or +12532158782,,89694813320#,...\*173061#
- Or Telephone: Dial (for higher quality, dial a number based on your current location):
   US: +1 253 205 0468 or +1 253 215 8782 or +1 669 444 9171 or +1 669 900 6833

Webinar ID: 896 9481 3320

Passcode: 173061

Public questions or comments may be submitted ahead of time to <a href="City.Council@ci.bremerton.wa.us">City.Council@ci.bremerton.wa.us</a>

- 1. BRIEFING: 5:00 5:30 P.M. in COUNCIL CONFERENCE ROOM 603
  - A. Review of Agenda
  - B. General Council Business (Only as necessary...)
- 2. CALL TO ORDER: 5:30 P.M. in FIRST FLOOR CHAMBERS
- 3. MAYOR'S REPORT
- 4. CONSENT AGENDA
  - A. Claims & Check Register
  - B. Corrections to Minutes of Meeting September 20, 2023 Pulled
  - C. Minutes of Meeting October 18, 2023
  - D. Minutes of Special Meeting October 23, 2023
  - E. Minutes of Study Session October 25, 2023
  - F. Minutes of Special Meeting October 26, 2023
  - G. Confirm Appointment of Kristen Sluiter to the Bremerton Parks & Recreation Commission
  - H. Supplemental Agreement No. 1 with DKS Associates, Inc. for Pedestrian Crossing Safety Project
  - <u>I.</u> Goods & Services Agreement for Purchase of a Cummins Emergency Generator for Lift Station CE-1
  - J. Change Order No. 2 to the Public Works Agreement with Utter Associates, Inc for Design and Installation of Audio-Visual Equipment at the Bremerton Municipal Court

### Continued on next page...

Americans with Disabilities Act (ADA) accommodations provided upon request. Those requiring special accommodations please contact the City Clerk at (360) 473-5323 at least 24 hours prior to the meeting.

- K. Ordinance No. 5484 to amend and re-establish City Rates and Fees for 2024
- <u>L.</u> Ordinance No. <u>5485</u> to amend and re-establish Utility Assessments, Rates, and Fees, and Charges for 2024
- M. Ordinance No. 5486 to levy Property Taxes for Collection in 2024
- 5. <u>PUBLIC RECOGNITION</u> To address the Council on any issues not already on the agenda. Please state your name for the record, and limit your comments to under 3-minutes...

### 6. PUBLIC HEARINGS

- <u>A.</u> Public Hearing on Revenue Sources for the Proposed FY-2024 City of Bremerton Budget (*To receive public comment only; No action to be taken by the Council...*)
- B. Public Hearing (1st of 2) on the Proposed FY-2024 City of Bremerton Budget (To receive public comment only; No action to be taken by the Council until November 15...)
- C. Public Hearing on Resolution No. <u>3368</u> to approve Community Development Block Grant/HOME Funding Recommendations for inclusion in the 2024 CDBG/HOME Action Plan

### 7. **GENERAL BUSINESS**

A. Resolution No. <u>3367</u> to approve the Extension of Wastewater Utility Services to the Fisher Plat located within the East Bremerton Urban Growth Area

### 8. COUNCIL MEMBER REPORTS

### 9. EXECUTIVE SESSION

A. 30-Minutes to discuss Potential and Pending Litigation as allowed under RCW 42.30.110 (1)(i); With action anticipated...

### 10. ADJOURNMENT OF CITY COUNCIL BUSINESS MEETING



SUBJECT: Claims & Check Register	Study Session Date: COUNCIL MEETING Date: Department: Presenter: Phone:	N/A November 1, 2023 Legal Services Angela Hoover (360) 473-5323
SUMMARY: Approval of the following checks and electrons 1. Check Numbers 404693-404869 and grand total amount of \$2,709,877.26 2. Regular Payroll for pay period ending 3. Retiree Payroll for pay period ending	d EFT Numbers V38590-V38592 G g October 15, 2023 in the amoun	nt of \$1,059,919.92
ATTACHMENTS:		
FISCAL IMPACTS (Include Budgeted Am	ount):	
STUDY SESSION AGENDA:	imited Presentation ☐ Full F	Presentation
STUDY SESSION ACTION: ⊠ Consent A	genda	☐ Public Hearing
RECOMMENDED MOTION:		
Move to approve the consent agenda as pre	esented.	
COUNCIL ACTION: Approve De	eny 🗌 Table 🔲 Contin	ue

Form Updated 01/02/2018



**SUBJECT:** Corrections to Minutes of Study Session Date: N/A Meeting – September 20, 2023 COUNCIL MEETING Date: November 1, 2023 Department: City Council Council President Presenter: Phone: (360) 473-5280 **SUMMARY:** The Minutes of Meeting held on September 20, 2023 previously approved on October 4, 2023 are attached with the following corrections: 1) Item 6A – Motion to Postpone Vote Tally corrected: 3-Yes; 4-No 2) Item 6B – Motion to Postpone Change to Yes Vote – Dennehy Vote Tally corrected: 3-Yes; 4-No **ATTACHMENTS:** Meeting Minutes FISCAL IMPACTS (Include Budgeted Amount): None STUDY SESSION AGENDA:  $\boxtimes$  N/A STUDY SESSION ACTION: □ Consent Agenda ☐ General Business ☐ Public Hearing **RECOMMENDED MOTION:** Move to amend the motion passed on October 4, 2023 to approve the September 20, 2023 meeting minutes and amend the minutes to correct: 1. Item 6A – Motion to Postpone vote tally from 4-Yes and 3-No to 3-Yes and 4-No; and 2. Item 6B - Motion to Postpone Dennehy's vote from a No vote to a Yes vote, and vote tally from 2-Yes and 5-No to 3-Yes and 4-No. **COUNCIL ACTION:** Approve ☐ Deny ☐ Continue ☐ No Action Table

Form Updated 11/3/17

<b>SUBJECT:</b> Minutes of Meeting – October 18, 2023	Study Session Date: COUNCIL MEETING Date: Department: Presenter: Phone:	November 1, 2023 City Council
SUMMARY: The Minutes of Meeting held on 0	October 18, 2023 are attached	i.
ATTACHMENTS: Meeting Minutes		
FISCAL IMPACTS (Include Budgeted Amount	): None	
STUDY SESSION AGENDA: 🗵 N/A		
STUDY SESSION ACTION: ⊠ Consent Age	nda □ General Business	☐ Public Hearing
RECOMMENDED MOTION:		
Move to approve the October 18, 2023 Meeting	y Minutes as presented.	
COUNCIL ACTION: Approve Deny	☐ Table ☐ Contin	ue
Form Updated 11/3/17		

### CITY COUNCIL HYBRID MEETING MINUTES

Wednesday, October 18, 2023

The weekly meeting of the City Council of the City of Bremerton was called to order Wednesday, October 18, 2023, at 5:00 PM in Council Conference Room 603 of the NORM DICKS GOVERNMENT CENTER, 345 6<sup>th</sup> Street, Bremerton, Washington, with Council President Jeff Coughlin presiding. Council Members present were Jennifer Chamberlin, Denise Frey, Quinn Dennehy (arrived at 5:53 PM remotely), Michael Goodnow, and Eric Younger. Council Member Anna Mockler was absent. Also present were City Attorney Kylie Finnell; City Clerk Angela Hoover; Financial Services Director Mike Riley; Legislative Assistant Christine Grenier; and IT Manager Dave Sorensen. At 5:30 PM, the meeting moved to the First Floor Meeting Chambers.

<u>President Coughlin</u> announced the City Council is conducting the Council Meeting in-person with an option for the public to join in person, participate via Zoom, or view on BKAT, because Community involvement is encouraged; and lastly, provided a reminder that now that it is election season, to refrain from any comments on political campaigns or ballot measures.

### MAYOR'S REPORT – Mayor Wheeler highlighted...

- Salvation Army emergency shelter will be open from November 1 through April 30
- Update on Quincy Square Project
- Update on E.11<sup>th</sup> & Perry Avenue Construction Project
- 2024 Budget will be available tonight

### **CONSENT AGENDA**

- **4A –** Check Numbers 404462 through 404692 and Electronic Fund Transfers V39411 through V39532 in the grand total amount of \$3,887,895.32; Regular Payroll for pay period ending September 30, 2023 in the amount of \$1,037,532.34; and Regular Payroll payout for pay period ending September 30, 2023 in the amount of \$5,321.70
- **4B** Minutes of Meeting October 4, 2023
- **4C –** Minutes of Study Session October 11, 2023
- **4D –** Renewal of Professional Services Agreement with Kitsap Humane Society for Animal Control Services
- **4E –** Acceptance of Defense Communities Compatibility Account Grant for Construction of the Quincy Square Project; and Capital Agreement with WA State Department of Commerce
- **4F –** Public Works Agreement with Precision Concrete Cutting, Inc. for the 2023 2025 Sidewalk Trip Hazard Removal Unit Priced Contract
- 4G Resolution No. 3366 to repeal Resolution No. 3349; and adopt updated Council Rules & Procedures

Comments and guestions were provided by Roy Runyon (Items 4D & 4G)...

5:40 PM M/S/C/U (Frey/Chamberlin) Move to approve the CONSENT AGENDA as presented.

Voted in Favor of Motion: Chamberlin, Frey, Goodnow, Younger, Coughlin Motion carried unanimously.

<u>PUBLIC RECOGNITION</u> – Comments from the public were submitted by <u>Charles Michel</u>; <u>Roosevelt Smith</u>; <u>Patrick Cooper</u>; <u>Paul Dutky</u>; <u>Raye Madley</u>; <u>Jane Rebelowski</u>; <u>Rudy Hess</u>; <u>James Trafficant</u>; <u>Mark Lavean</u>; <u>Mike Simpson</u>; <u>Roy Runyon</u>; and <u>Robert Harris</u>...With responses provided by <u>President Coughlin</u>; <u>Mayor Wheeler</u>; and <u>Eric Younger</u>. City Council Reg. Mtg. Minutes Wednesday, October 18, 2023 Page 2 of 3

### **PUBLIC HEARING**

6A – PUBLIC HEARING ON RESOLUTION NO. 3367 TO AUTHORIZE THE EXTENSION OF WASTEWATER UTILITY SERVICES TO THE FISHER PLAT LOCATED WITHIN THE EAST BREMERTON URBAN GROWTH AREA: Managing Engineer Janelle Hitch explained that an applicant has requested wastewater service for properties that are outside of the City limits within the East Bremerton Urban Growth Area (UGA) and within the City's Sewer Service Area. The applicant has requested an extension of City sewer service to this property and is proposing 189 single-family residences in conformance with Kitsap County zoning.

Pursuant to the Bremerton Municipal Code (BMC) 15.03.040, properties located outside of the City limits must annex to obtain wastewater services; however, per BMC 15.03.040(b) the City Council can may approve service in certain circumstances, including when annexation is infeasible. Staff have analyzed the subject properties and consider annexation infeasible at this time. The action before the Council is to approve a Resolution for a Policy Exception to provide Wastewater service within the East Bremerton UGA.

Additional presentations were provided by <u>Matt Rasmusson</u> (Team 4 Engineering); <u>Jon Rose</u> (Alchemy Development); and <u>Gary Anderson</u> (Team 4 Engineering).

<u>President Coughlin</u> explained that the purpose of the Public Hearing is to accept public comment; with no action to be taken by Council tonight...

Comments and questions from the public were provided by Anthony Augello; Ray Wexin; Blake Hoffer; Anita Sanchez; Sarah Hoffer; Kathie Lustig; Judith Kristman; Mike Simonds; Eric Nemieth; Jane Rebelowski; Christy Cline; Dan; Roy Runyon; Adrianne Horton; Jill Biel; Hesper Koeler; Mike Simpson; Jan Miller; and Travis Duke.

<u>President Coughlin</u> closed the Public Hearing; announced that this item will be heard at the next Study Session; and then reopened Public Recognition.

### **PUBLIC RECOGNITION**

Comments from the public were submitted by <u>Adrian Wright</u>; and <u>Joseph</u>...With a response provided by <u>President Coughlin</u>...

**GENERAL BUSINESS** – There were no General Business items...

### **COUNCIL MEMBER REPORTS**

<u>Eric Younger</u> appreciated the speakers who let their voices be heard tonight; and responded to Mr. Runyon's earlier question about the Kitsap Humane Society contract.

<u>Michael Goodnow</u> was pleased with everyone who participated tonight.

**Quinn Dennehy** found earlier comments offensive, but acknowledged first amendment rights; and announced new business Shotsky's and that Mid-Town Market will be reopening soon.

<u>Denise Frey</u> thanked everyone for their input tonight; and emphasized how ethics is factored into decisions.

<u>Jennifer Chamberlin</u> recognized the many issues involved in this decision; was grateful for feedback she received on how she questioned Judge Flood (on September 20); and thanked public comment tonight.

**<u>Jeff Coughlin</u>** shared highlights from a recent Main Street Conference he attended.

City Council Reg. Mtg. Minutes Wednesday, October 18, 2023 Page 3 of 3

<u>President Coughlin</u> announced that following adjournment, an Exempt Closed Session would be held as allowed under RCW 42.30.140 (4)(b) to discuss Labor Negotiations or Proceedings; (1st of 3) Budget Workshops to discuss the 2024 Budget and General Fund would be held on Monday, October 23 beginning at 3:00 PM in the Meeting Chambers; and the next Study Session on Wednesday, October 25 beginning at 5:00 PM will be held in the 6th Floor Council Conference Room of the Norm Dicks Government Center, and the public is welcome and encouraged to attend.

With no further business. President Coughlin adjourned the Council Meeting at 8:02 PM.

with no further business, <b>President Cougnilin</b>	adjourned the Council Meeting at 8:02 PM.
	Prepared and Submitted by:
	Christine Grenier
	CHRISTINE GRENIER Legislative Assistant
APPROVED by the City Council on the 1st day	of November, 2023.
JEFF COUGHLIN, City Council President	
Attest:	
ANGELA HOOVER, City Clerk	
JC:AH:ls:cg	



<b>SUBJECT:</b> Minutes of Special Meeting – October 23, 2023	Study Session Date: COUNCIL MEETING Date: Department: Presenter: Phone:	November 1, 2023 City Council
SUMMARY: The Minutes of the Budget Works	shop held on October 23, 202	3 are attached.
ATTACHMENTS: Meeting Minutes		
FISCAL IMPACTS (Include Budgeted Amount	): None	
STUDY SESSION AGENDA: ⊠ N/A		
STUDY SESSION ACTION: ⊠ Consent Age	nda 🔲 General Business	☐ Public Hearing
RECOMMENDED MOTION:		
Move to approve the October 23, 2023 Special	Meeting Minutes as presente	d.
COUNCIL ACTION: Approve Deny	☐ Table ☐ Contin	nue    No Action
Form Updated 11/3/17		

### CITY COUNCIL BUDGET WORKSHOP MINUTES

Monday, October 23, 2023

A Budget Workshop of the City Council of the City of Bremerton was called to order on Monday, October 23, 2023 at 3:38 PM in the 6th Floor Conference Room of the Norm Dicks Government Center at 345 6<sup>th</sup> Street, with Council President Jeff Coughlin presiding. Council Members present were Eric Younger, Anna Mockler, Michael Goodnow, Quinn Dennehy (remotely), Denise Frey, and Jennifer Chamberlin. Legislative Assistant Christine Grenier was available to provide staff support.

President Coughlin announced that the meeting start time was delayed (from 3:00 PM) and location changed (from the First Floor Chambers to the 6th Floor Conference Room) due to technical difficulties; and that tonight's Budget Workshop will include presentations on the General Fund.

Financial Services Director Mike Riley and Budget Analyst Karen Wikle were introduced to lead the discussions first by first providing the background on the 2024 Budget process, the schedule which will include additional discussions on Public Works (October 26) and for general questions (November 2); followed by an overview on General Government Funds. A presentation was then provided on the Financial Services Department; followed by the following General Fund Departments:

- Legal Department City Attorney Kylie Finnell
- Department of Community Development Director Andrea Spencer
- Municipal Court Judge Tracy Flood

JC:AH:ls:cg

Police Department – Police Chief Tom Wolfe

President Coughlin called a break from 5:08 to 5:20 PM...

- Fire Department Fire Chief Pat McGanney
- Parks & Recreation Department Director Jeff Elevado

President Coughlin announced the next Study Session on Wednesday, October 25 beginning at 5:00 PM in the Council Conference Room and that the public is welcome to attend in person or remotely.

With no further business, President Coughlin adjourned the Budget Workshop at 6:49 PM. Prepared and Submitted by: Christine Grenier CHRISTINE GRENIER Legislative Assistant APPROVED by the City Council on the 1st day of November, 2023 JEFF COUGHLIN, Council President ATTEST: ANGELA HOOVER, City Clerk



SUBJECT: Minutes of Study Session -	Study Session Date:	N/A
October 25, 2023	COUNCIL MEETING Date:	November 1, 2023
	Department:	
	Presenter:	
	Phone.	(360) 473-5280
SUMMARY: The Minutes of Study Session he	eld on October 25, 2023 are at	tached.
ATTACHMENTS: Meeting Minutes		
FISCAL IMPACTS (Include Budgeted Amount	): None	
STUDY SESSION AGENDA: ⊠ N/A		
STUDY SESSION ACTION: ⊠ Consent Age	nda   General Business	☐ Public Hearing
RECOMMENDED MOTION:		
Move to approve the October 25, 2023 Meeting	g Minutes as presented.	
COUNCIL ACTION: Approve Deny	√ □ Table □ Contin	nue
Form Updated 11/3/17		

### CITY COUNCIL STUDY SESSION MINUTES

Wednesday, October 25, 2023

A Study Session of the City Council of the City of Bremerton was called to order on Wednesday, October 25, 2023 at 5:01 PM in Council Conference Room 603 located in the Norm Dicks Government Center at 345 6<sup>th</sup> Street, with Council President Jeff Coughlin presiding. Other Council Members present were Eric Younger, Anna Mockler, Denise Frey, and Jennifer Chamberlin. Council Members Michael Goodnow and Quinn Dennehy were absent. Legislative Assistant Christine Grenier provided staff support.

<u>President Coughlin</u> established that the Study Session is open for the public to attend in person or view remotely, but there will be no opportunities for input, the content of these items is subject to change, no action is anticipated...

He further established that a recording will be available online within a few days following the meeting. And any of the items approved for action by the Council tonight, will be placed on the **November 1, 2023** City Council Meeting Agenda or as otherwise determined...

And lastly, provided reminders that the microphones are sensitive and do pick-up side conversations and other sounds in the room; and that now that it is election season, to refrain from any comments on political campaigns or ballot measures.

### A. BRIEFINGS ON AGENDA BILL ITEMS

- Confirm Appointment of Kristen Sluiter to the Bremerton Parks & Recreation Commission Consent Agenda
- 2. Supplemental Agreement No. 1 with DKS Associates, Inc. for Pedestrian Crossing Safety Project *Consent Agenda*
- 3. Goods & Services Agreement for Purchase of a Cummins Emergency Generator for Lift Station CE-1 *Consent Agenda*
- 4. Resolution to authorize the Extension of Wastewater Utility Services to the Fisher Plat located within the East Bremerton Urban Growth Area *General Business*

President Coughlin called a break from 6:20 to 6:30 PM ...

- Change Order No. 2 to Public Works Agreement with Utter Associates, Inc. for Design and Installation of Audio-Visual Equipment at the Bremerton Municipal Court Consent Agenda
- 6. Update on Oyster Bay Avenue Site Preparation & Homeless Shelter Development *Information only*
- 7. Proposed *Public Hearing* on Resolution to approve Community Development Block Grant/HOME Funding Recommendations for inclusion in the 2024 CDBG/HOME Action Plan

At 7:05 PM, <u>President Coughlin</u> welcomed Presenters for Item B, then at 7:47 PM, presentations continued with Item A8...

- 8. Proposed **Public Hearing** on Revenue Sources for the 2024 City of Bremerton Budget
- 9. Ordinance to amend and re-establish City Rates & Fees for 2024 Consent Agenda
- Ordinance to amend and re-establish Utility Assessments, Rates, Fees & Charges for 2024 Consent Agenda

City Council Study Session Minutes Wednesday, October 25, 2023 Page 2 of 2

11. Ordinance to levy Property Taxes for Collection in 2024 Consent Agenda

### B. DIVERSITY, EQUITY & INCLUSION PROJECT UPDATE & DISCUSSION

Facilitated by <u>Melanie Ryan</u>, Chief Executive Officer for MFR Coaching & Consulting;
 and <u>Lucretia Roberston</u>, Principal of Clarity Partnerships

### C. GENERAL COUNCIL BUSINESS

- 1. Discussion on Charter Section 18 relating to the City Auditor *Information only*
- 2. Discussion on possible definitions for Livability relating to the Joint Transportation Compatibility Plan *Information only*
- 3. Discussion on Social Media Guidelines for Elected Officials
- 4. Discussion on City Communications Position
- 5. Audit Committee Briefing (Last Meeting 10/16/2023) Chair Anna Mockler
- 6. Public Works Committee Briefing (Last Meeting 10/17/2023) Chair Anna Mockler
- 7. Regional and Other Committee/Board Briefings
- 8. Other General Council Business was also briefly discussed.

<u>President Coughlin</u> established the next Budget Workshop would be held on Thursday, October 26 beginning at 3:00 PM in the First Floor Meeting Chambers, and the public is invited to attend in person or remotely; and the next Council Meeting would be held on Wednesday, November 1, 2023 beginning at 5:30 PM in the First Floor Meeting Chambers of the Norm Dicks Government Center, and that the public is invited to attend in person or remotely.

With no further business, the Study Session was adjourned at 9:38 PM

Trial no farmer backness, the Grady Coccient	mao aajoamoa at o.oo i iii.
	Prepared and Submitted by:
	Christine Grenier
	CHRISTINE GRENIER, Legislative Assistant
APPROVED by the City Council on the 1st da	ay of November, 2023.
JEFF COUGHLIN, Council President	•
ATTEST:	
ANGELA HOOVER, City Clerk	
JC:AH:ls:cg	



SUBJECT: Minutes of Special Meeting – October 26, 2023	Study Session Date: COUNCIL MEETING Date: Department: Presenter: Phone:	N/A November 1, 2023 City Council Council President (360) 473-5280
SUMMARY: The Minutes of the Budget Works	shop held on October 26, 202	3 are attached.
ATTACHMENTS: Meeting Minutes		
FISCAL IMPACTS (Include Budgeted Amount	): None	
STUDY SESSION AGENDA: ⊠ N/A		
STUDY SESSION ACTION: ⊠ Consent Age	nda □ General Business	☐ Public Hearing
RECOMMENDED MOTION:		
Move to approve the October 26, 2023 Special	Meeting Minutes as presente	d.
COUNCIL ACTION: Approve Deny	☐ Table ☐ Contin	ue   No Action
Form Updated 11/3/17		

### CITY COUNCIL BUDGET WORKSHOP MINUTES

Thursday, October 26, 2023

A Budget Workshop of the City Council of the City of Bremerton was called to order on Thursday, October 26, 2023, at 3:00 PM in the First Floor Meeting Chambers of the Norm Dicks Government Center at 345 6<sup>th</sup> Street, with Council President Jeff Coughlin presiding. Council Members present were Anna Mockler, Quinn Dennehy (remotely), Denise Frey, and Jennifer Chamberlin (remotely). Council Members Eric Younger and Michael Goodnow were absent. Legislative Assistant Christine Grenier was available to provide staff support.

It was established that the City Council is conducting the Budget Workshop in-person with a remote option also available, and that it is open for the public to attend, but there will be no opportunities for input; the content of these items is subject to change; and no action is anticipated.

Financial Services Director Mike Riley and Budget Analyst Karen Wikle introduced Public Works Director Tom Knuckey to lead the presentations on the Public Works & Utilities Department.

President Coughlin called a break from 5:02 to 5:25 PM...

**Quinn Dennehy** left the meeting at 5:02 PM and did not return...

President Coughlin announced the next Council Meeting would be held on Wednesday, November 1, 2023 beginning at 5:30 PM in the First Floor Meeting Chambers and that the public is welcome to attend in person or remotely.

With no further business, <b>President Co</b>	oughlin adjourned the Budget Workshop at 6:40 PM
	Prepared and Submitted by:
	Christine Grenier
	CHRISTINE GRENIER Legislative Assistant
APPROVED by the City Council on the	1 <sup>st</sup> day of November, 2023
JEFF COUGHLIN, Council President	
ATTEST:	
ANGELA HOOVER, City Clerk	

JC:AH:ls:cg

SUBJECT:	Study Session Date:	October 25, 2023
Confirm Appointment of Kristen Sluiter to the	COUNCIL MEETING Date:	November 1, 2023
Bremerton Parks & Recreation Commission	Department:	Executive
	Presenter:	Mayor Wheeler
	Phone:	(360) 473-5266
SUMMARY:		
The Mayor is seeking confirmation for the appo	pintment of Kristen Sluiter to tl	ne Bremerton Parks &
Recreation Commission. The term expires Se	otember 29, 2026.	
ATTACUMENTS: Application to the commissi	on is eveilable in the Meyer's	affi a a
ATTACHMENTS: Application to the commissi	on is available in the mayor s	office.
FISCAL IMPACTS (Include Budgeted Amou	nt): None.	
,	•	
STUDY SESSION AGENDA:   Limi	ted Presentation   Full F	Presentation
STODI SESSION AGENDA.		- resemation
<b>STUDY SESSION ACTION:</b> ⊠ Consent Age	nda 🗆 General Business	□ Public Hearing
RECOMMENDED MOTION:		
Move to confirm the appointment of Kristen Slu	iter to the Bremerton Parks &	Recreation Commission
for the term expiring September 29, 2026.		
COUNCIL ACTION: Approve Deny	☐ Table ☐ Contir	nue    No Action
COUNCIL ACTION: Approve Deny	☐ Table ☐ Contir	nue    No Action



SUBJECT:	Study Session Date:	October 25, 2023
Supplemental Agreement No. 1 with DKS	COUNCIL MEETING Date:	November 1, 2023
Associates, Inc. for Pedestrian Crossing	Department:	PW&U-Engineering
Safety Project	Presenter:	Chris Dimmitt
	Phone:	(360) 473-2307
SUMMARY: In November 2022, the City executed a contract Safety Project in the amount of \$220,049.25. To value by \$66,493.87 to a new total of \$286,543 Right-Of-Way (ROW) services. The supplement terms and conditions.	ne proposed Supplement No. 12; the work includes additio	1 increases the contract nal design work and
ATTACHMENTS: 1) Supplement No. 1 with DKS Associates, Inc.		
FISCAL IMPACTS (Include Budgeted Amour Improvement Program (HSIP) Grant.	t): This project is fully funder	d by a Highway Safety
STUDY SESSION AGENDA:   Limit	ed Presentation ☐ Full F	Presentation
STUDY SESSION ACTION: ⊠ Consent Ager	da	☐ Public Hearing
RECOMMENDED MOTION:		
Move to approve Supplement No.1 between the Pedestrian Crossing Safety Project; and author with substantially the same terms and condition	ze the Mayor to finalize and e	
COUNCIL ACTION:	☐ Table ☐ Contin	nue    No Action

Form Updated 11/09/2021



	T		
Supplemental Agreement	Organization and Address  DKS Associates 719 2nd Ave, Suite 1250 Seattle, WA 98104  Phone: 206-328-9800		
Number 01			
Original Agreement Number			
315042			
Project Number	Execution Date	Completion Date	
HSIP-000S(629)	11/02/2022	12/31/2024	
Project Title	New Maximum Amount Payable		
Systemic Pedestrian Treatments - Rectangular Rapid Flashing Beacons	\$ 286,543.12		
Description of Work The project will install Rectangular Rapid Flashing the city of Bremerton. The project will include ther associated with the RRFB enhanced marked crossw	moplastic marked crosswalk		
The Local Agency of <u>City of Bremerton</u>			
desires to supplement the agreement entered in to v	with DKS Associates		
	as Agreement No. <u>315042</u>		
All provisions in the basic agreement remain in effec	ct except as expressly modif	ied by this supplement.	
The changes to the agreement are described as follows:	ows:		
Section 1, SCOPE OF WORK, is hereby changed to read: See Exhibit A attached			
Section IV, TIME FOR BEGINNING AND COMPLET for completion of the work to read: No changes	<b>II</b> FION, is amended to change	the number of calendar days	
,	III		
Section V, PAYMENT, shall be amended as follows: See Exhibit D attached.			
as set forth in the attached Exhibit A, and by this reference made a part of this supplement. If you concur with this supplement and agree to the changes as stated above, please sign in the Appropriate spaces below and return to this office for final action.			
By: Richard Hutchinson, DKS Associates	By: Greg Wheeler, May	or City of Bremerton	
Consultant Signature	Approving	Authority Signature	

Date

## Exhibit "A" Summary of Payments

	Basic Agreement	Supplement #1	Total
Direct Salary Cost	47,576.53	6,202.45	53,778.98
Overhead (Including Payroll Additives)	86,527.44	11,280.40	97,807.84
Direct Non-Salary Costs	72,623.86	47,274.34	119,898.20
Fixed Fee	13,321.42	1,736.69	15,058.11
Total	220,049.25	66,493.87	286,543.12

### **EXHIBIT A**

### **SCOPE OF WORK**

## City of Bremerton - Systemic Pedestrian Treatments- RRFB Bremerton, WA

### Supplement #1

### November 1, 2023

### **Project Description**

The City of Bremerton (CITY) requested the DKS team (CONSULTANT) re-design the curb ramps at the southeast and southwest corner of the Perry Ave and Stone Way intersection to fit with the Kitsap County sidewalk improvement design north of the intersection crossing the city limits.

During the design, it was identified that the project needs right-of-way acquisitions for one (1) parcel and eight (8) Temporary Construction Easements (TCE). The original scope of work assumes two (2) TCEs in support of the City's project objectives.

All other assumptions from the base contract are still in effect with the exception of tasks and deliverables delineated in this supplement.

## **Task 1: Project Management**

The CONSULTANT will perform project management and administration tasks for the sub-consultants contract and additional scope of work.

The CONSULTANT will work with the CITY to coordinate with the County's design north of the Perry Ave and Stone Way intersection.

## Task 5: 90% Design

The CONSULTANT will revise the 90% PS&E packages for the curb ramp re-design at Perry Ave and Stone Way. Both southeast and southwest corners will be revised to two curb ramp designs from the current combined signal ramp design. The CONSULTANT will also add the crosswalk pavement markings on the east and west leg of the intersection connecting to the County designed curb ramp on the north side of Stone Way.

Fee covers redesign of 4 curb ramps at Stone Way and Perry Ave. All other deliverables are unchanged from base contract.

#### Task 5 Deliverables:

The curb ramps redesign will be part of the 90% PS&E package. No separated design deliverables.

## Task 6: 100% Design and Bid Documents

The CONSULTANT will incorporate the four curb ramp design at Stone Way and Perry Ave. Both southeast and southwest corners are changed to two curb ramp designs. The crosswalk pavement markings are added on the east and west leg of the intersection connecting to the County designed curb ramp on the north side of Stone Way.

Fee covers redesign of 4 curb ramps at Stone Way and Perry Ave. All other deliverables are unchanged from base contract.

#### Task 5 Deliverables:

The curb ramps and pavement marking design will be part of the 100% design and final bid documents. No separated design deliverables.

## Task 8: Right-of-Way Services

#### **ROW Plans**

The original contract set aside a \$5,500 fee for ROW confirmation, plans, and obtaining title reports assuming (2) temporary construction easements. As the design is being finalized, the project identified one parcel that need exhibits, maps and legal descriptions; and eight Temporary Construction Easements (TCE) will be required for construction.

The CITY authorizes the CONSULTANT to use the \$5,500 set-aside budget for ROW plans. This task revision includes additional budget to cover 6 additional TCEs and one acquisition.

#### **ROW Services**

• The right-of-way needs for 30% plans have been developed. The ROW services scope is amended based on (6) additional temporary construction easements and one fee takes – a total of six additional parcels in support of the CITY's project objectives

Regarding the six (6) additional parcels requiring fee takes and temporary construction
easements, it is assumed they are non-complex in nature, will amount to less than \$25,000
each, and therefore valuations can be provided via Administrative Offer Summary (AOS) reports.
It is understood that federal funding will be a component of the program and therefore that
WSDOT Right-of-Way Certification will be required

### **Project Management**

- Attend kick-off meeting with the CITY to obtain further project background and discuss design impacts and communications approaches for each property/business owner and tour each project site.
- Lead regular acquisition status meetings, provide verbal and written status reporting, a total of two 30-minutes status meetings and 6 monthly reports for the acquisition of ROW from six additional parcels.
- Coordinate with design team, project team, city's public outreach teams in settlement and mitigation strategies for an additional six parcels.
- Provide oversight into State and Federal compliance issues and requirements for six additional parcels.

### Valuation Services

- Complete Administrative Offer Summaries (AOS's) for six additional parcels resulting with a total of eight AOS reports based on WSDOT and Uniform Relocation Act requirements.
- Perform market data research, improvements valuations, for (6) additional acquisitions.
- Integrate valuation findings into final valuation determinations and offer packages for CITY review/approval for six additional parcels.
- Title Review and Offer Package Preparations for six additional parcels.
- Review preliminary title reports, confirm vesting interest of each parcel affected for six additional parcels.
- Prepare acquisition files according to WSDOT, CITY and Uniform Relocation Act standards for six additional parcels.
- Prepare offer packages, conveyance documents, notices and all other documentation associated
  with the negotiations process. If acquisitions require the need for fee takes and permanent
  easements from additional parcels, an additional budget will be negotiated before commencing
  work

Negotiations/Settlement Justifications

- Contact property owners, impacted by CITY's acquisition, present offer packages for six additional parcels.
- Negotiate and settlement terms for TCE and/or permits, perform property research, counteroffer justifications and other data to reach settlement for six additional parcels.
- Conduct a minimum of three (3) significant and meaningful contacts with each property owner before recommendation of impasse in negotiations for six additional parcels.
- If it becomes apparent that negotiations have reached an impasse and sufficient time has
  passed for the property owner to make a settlement decision, the CONSULTANT shall provide
  written notice to the CITY of impasse in negotiations and recommendation for condemnation
- If the CITY choses to continue negotiations as opposed to filing condemnation, an additional budget to extend negotiation efforts will be negotiated.
- Prepare Administrative Justification Settlement Memorandums, per CITY, WSDOT and Uniform
   Act requirements for one parcel resulting in no changes to scope our hours.
- Facilitate execution of all conveyance documents, prepare CITY payment vouchers and coordinate with CITY on owner settlement payments for six additional parcels.

### WSDOT Certification Oversight/Project Close Out

- Prepare all acquisition files for WSDOT Local Area Coordinator (LAC) Review for six additional parcels.
- Coordinate with WSDOT LAC on certification issues and concerns that arise, as needed
- Provide CITY with final, closed out, acquisition files, both digital and hard copies for six additional parcels.

### **Assumptions**

- All negotiations shall continue to follow the CITY's approved ROW procedures. This includes
  negotiations being conducted by a WSDOT certified real estate agent and diaries kept for all
  interactions with property owners
- Any title clearance to be performed by CITY
- Right-of-way plans and right of way legal descriptions to be provided by CONSU LTANT's team
- CITY will facilitate payment of claims to affected property owners.
- Consultant will order and pay for six additional (6) Preliminary Title Reports (PTR's) necessary to confirm all affected ownerships. Cost of PTR's is included in this Scope and Fee Proposal. Any title clearance action is not included in this scope of work
- All valuations are assumed to less than \$25,000. If above, scope and fee proposal is subject to revision to account for appraisal and appraisal review costs, per Uniform Act Requirements. An additional budget to include appraisal fees will be negotiated prior to commencing work

• Scope and Fee Proposal in Amendment 1 is based on design assumptions based on the 30% plan submittal.

### Task 8 Deliverables:

- Draft ROW plans in conjunction with the 30% milestone
- Final ROW plans in conjunction with 100% PS&E milestone
- Developing project funding estimate (PFE) for WSDOT approval
- Obtaining ROW certification from WSDOT for the project
- Permitting, licensing, recording fees or closing costs are not included.

### **HOUR AND FEE ESTIMATE**

## **EXHIBIT D**

Project: City of Bremerton Systemic Pedestrian Treatments RRFB Supplement #1

10-Oct-23

**DKS Associates** 

					Labor	Hour Estima	te							Total Fee
Task	Description	Principal Engineer \$ 101.65		Senior Engineer \$ 59.66	Project Engineer \$ 51.25		CAD Technician \$ 36.63	Project Coordinato \$ 39.1	Admin \$ 40.43	Hours	Direct Labor Cost	Overhead 181.87%	Profit 28%	Effective multiplier 3.0987
Task 1	l - Project Management													
1.1	General Project Management	0	8	0	0	0	0	3	0	11	732.57	1,332.33	205.12	2,270.01
1.2	QA/QC	0	4	8	0	0	0	0	0	12	784.84	1,427.39	219.76	2,431.98
1.3	Coordination and Meetings (1)	0	4	2	0	0	0	0	0	6	426.88	776.37	119.53	1,322.77
	Task Totals	0	16	10	0	0	0	3	0	29	1,944.29	3,536.08	544.40	6,024.77
Task 5	5: 90% Design													
5.1	90% Design Plans		3	8	8	20	18			57	2,721.49	4,949.57	762.02	8,433.08
5.2	90% Specifications		0	0		0		0		0	-	-	-	-
5.3	90% Construction Cost Estimate		0	1		2				3	154.08	280.23	43.14	477.45
5.4	Draft MEF Document					0				0	-	-	-	-
	Task Total	0	3	9	8	22	18	0	0	60	\$ 2,875.57	\$ 5,229.80	\$ 805.16	\$ 8,910.53
Task 6	6: 100% Design and Bid Documents													
6.1	100% Design Plans		1	3	2	12	6			24	1,144.67	2,081.81	320.51	3,546.99
6.2	100% Specifications		0	0		0		0		0	-	-	-	-
6.3	100% Construction Cost Estimate		0	0		1		0		1	47.21	85.86	13.22	146.29
6.4	Final MEF Document		0	0		0				0	-	-	-	-
6.5	Bid Ready Package			1		2	1			4	190.71	346.84	53.40	590.95
	Task Total	0	1	4	2	15	7	0	0	29	\$ 1,382.59	\$ 2,514.52	\$ 387.13	\$ 4,284.23
	3 - Right-of-Way Services													
	ROW Plans (KPG)													
8.2	ROW Services (Abeyta)													
	Task Total	0	0	0	0	0	0	0	0	0	\$ -	\$ -	\$ -	\$ -
	sum	0	20	23	10	37	25	3	0	118	\$ 6,202.45	\$ 11,280.40	\$ 1,736.69	\$ 19,219.53

Sub Consultants:

KPG PSOMAS: Task 8.1 - ROW Plans Abeyta: Task 8.2 - ROW services \$ 3,943.37 \$ 43,330.97

ODC:

Milage/Print

Grand Total \$ 66,493.87

## **KPG PSOMAS**

### **COST COMPUTATIONS**

Client: DKS

**Project: Bremerton Systemic Pedestrian Treatments RRFB** 

Supplemental Budget for Right of Way Plans and Legal Descriptions

**DATE: October 2023** 

		Labor Hour Estimate							
Task No.	Task Description	Survey Manager	Survey Crew II (W/Equip)	Survey Crew I (W/Equip)	Project Surveyor	Senior Survey Technician			nd Labor Fee by Task
		\$82.73	\$82.00	\$64.50	\$54.06	\$45.12	Hours		Fee
Task 1	Task 12 Right-of-Way Plans								
12.1	ROW Rearch		Done u	nder previo	ous task		0	\$	-
12.2	ROW Plans Preparation					24	24	\$	1,082.88
12.3	Legal Descrriptions and Exhibits					5	5	\$	225.60
	Task Total	0	0	0	0	29	29	\$	1,308.48
	Total Labor Hours and Fee	0	0	0	0	29	29	\$	1,308.48
ICR Overhead @ 1.7337% =							\$	2,268.51	
Fixed Fee @ 28% =							\$	366.37	
Total KPG (DL + OH + Fixed Fee) =							\$	3,943.37	
		Subcon	sultants						
N/A									
Total Subconsultant Expense							nt Expense	\$	-
Reimbursable Direct Non-Salary Costs									
Mileage at current IRS rate								\$	-
Reproduction Allowance								\$	-
Total Reimbursable Expense							\$	-	
Total Estimated Budget								\$	3,943.37

Note: this budget is a supplement to the \$5,500 originally allocated for ROW plans and Legal Description Preparation

Prepared for: DKS Supplement 1 NEGOTIATION SERVICES

## City of Bremerton - Systemic Pedestrian Treatments- RRFB

			\$61.53	\$50.32	SR				
m 1: Project Administration	Prop Mgt	Admin	SR/PM Agent	Acq Agent	Acq Agent	Title	REO	Escrow	Total
Coord with City and DKS (three additional hours).			3	0					3
Certification Assistance / Coordination with City and WSDOT - four additional hours			4	0					4
Clerical -			0	0					0
Contract Admin and Management of overall ROW activities (5 additional hours)			5	0					5
Administrative Offer Summary Reports (8) Parcels (60 additional hours)			24	32					56
Progress Reporting, Meetings & Kick-off Meetings - (5 additional hours)			5	0					5
Prepare one ROW Funding Estimate - [8 Parcels: 1 fee take and 7 TCE(s)] = 12 additional hours			12	0					12
Coord w/Subconsultants-			0	0					0
Hours:	0	0	53	32	0	0	0	0	85
Direct Labor \$:	0.00	0.00	3,261.09	1,610.24	0.00	0.00	0.00	0.00	\$ 4,871.33
m 2: Right-of-Way Acquisition									
Title, Plans, and Appr. Review - six additional parcels = 44 additional hours			22	22					44
Pre-Offer/File Setup/Document Prep - 8 packages/files for (7) parcels with TCE(s) & 1 parcel with a Fee Take = 52 additional hours			25	25					50
Negotiations (TCEs from seven tax parcels and fee take from one parcel) = 108 additional hours.			53	55					108
Administrative Settlement Memorandums (1 Parcel) No additional hours.			0						
Clearing Title - City assumes the risk and/or is responsible for clearing title.			0	0					0
Condemn Support -			0	0					0
Data/file & Diary Management, Maintenance for City & WSDOT = six additional parcesl = 28 additional hours.			14	14					28
Hours:	0	0	114	116	0	0	0	0	230
Direct Labor \$:		0.00	7,014.42	5,837.12					\$ 12,851.5
rect Labor Totals:									
Hours:	0	C	167	148	0	0	0	0	315
Dollars:		0.00		0		<del>                                     </del>	— <u> </u>	<del>l      </del>	\$ 17,722.87

I Breakdov	wn:
------------	-----

Summary	
Direct Salary Cost	\$ 17,722.87
Overhead Cost @ 110.00%	\$ 19,495.16
Fee @ 26%	\$ 4,607.95
Labor	\$ 41,825.97
Expenses	\$ 1,505.00
Subconsultant	\$ -
Contract Total	\$ 43,330.97

Direct Salary Cost:	\$ 17,722.87
Direct Labor Rate:	\$ 17,722.87
Audited Overhead Rate: 110%	\$ 19,495.16
Profit: 26%	\$ 4,607.95
Composite Multiplier: 136%	\$ 41,825.97
*Total Labor Fee:	\$ 41,825.97
Expenses:	
Review Appraisal	\$ -
Appraisal	\$ -
Mileage/Travel	\$ 825.00
Reprographic, Copy, & Printing	\$ 300.00
Courier Overnight Postage	\$ 380.00
Subtotal:	\$ 1,505.00
*TOTAL	\$ 43,330.97

SUBJECT:	Study Session Date:	October 25, 2023
Goods & Services Agreement for Purchase	COUNCIL MEETING Date:	November 1, 2023
of a Cummins Emergency Generator for	Department:	PW&U/WWTP
Lift Station CE-1	Presenter:	Eric J. Burris
	Phone:	(360) 473-5448
<b>SUMMARY:</b> The emergency generator at lift supported by the manufacturer. The City has ensure compatibility with other equipment, are received a quote from Cummins in the amout Washington state sales tax for a replacement installation and performance testing of the new companion of	s standardized on Cummins emond to help ensure parts and servent of \$113,011.08 including ship t generator for this location. Sta	ergency generators to rice availability. Staff ping and applicable
ATTACHMENTS: 1) Goods and Services Ag Source Memo	greement; 2) Sales quote from 0	Cummins; 3) Sole
FISCAL IMPACTS (Include Budgeted Amo	ount): Funds are available from	Wastewater Capital
STUDY SESSION AGENDA:   Liu	mited Presentation   □ Full F	Presentation
STUDY SESSION ACTION: ⊠ Consent Ag	enda	☐ Public Hearing
RECOMMENDED MOTION:		
Move to approve the purchase of a Cummins Agreement for \$113,011.08 including tax, and purchase with substantially the same terms a	d authorize the Mayor to finalize	
COUNCIL ACTION: Approve Der	ny 🗌 Table 🔲 Contin	ue

Form Updated 01/02/2018

### GOODS AND SERVICES AGREEMENT

THIS AGREEMENT, is entered into between the City of Bremerton, a Washington Municipal Corporation ("City"), and **Cummins** ("Vendor"), whose mailing address is:500 **Jackson Street, Columbus, Ohio 47201-6258** 

The parties agree as follows:

**I. VENDOR SERVICES.** The Vendor shall provide the following goods and materials and/or perform the following services for the City:

New Generator at Lift Station CE-1 per quote #Q-183740-20230630-1314, dated June 30th, 2023. These terms and conditions shall incorporate and include Cummins terms and conditions attached as Exhibit A.

- **II. TIME OF COMPLETION.** Vendor shall complete the work and provide all goods, materials and services within **30 45 calendar days** calendar days from the date all parties have signed this Agreement.
- **III. COMPENSATION.** The City shall pay the Vendor the total amount of \$113,011.08, including applicable Washington State Sales Tax, for the goods, materials and services contemplated in this Agreement. The City shall pay the Vendor the following amounts according to the following schedule:

## To be Invoiced Within 30 Days of Delivery payment due net 30

- A. <u>Defective or Unauthorized Work</u>. The City reserves its right to withhold payment from Vendor for any defective or unauthorized goods, materials or services. If Vendor is unable, for any reason, to complete any part of this Agreement, the City may obtain the goods, materials or services on its own or from a third party, and Vendor shall be liable to the City for any additional costs incurred by the City. "Additional costs" shall mean all reasonable costs, including legal costs and attorney fees, incurred by the City beyond the maximum Agreement price specified above. The City further reserves its right to deduct the cost to complete this Agreement, including any Additional Costs, from any and all amounts due or to become due the Vendor.
- **IV. INDEPENDENT CONTRACTOR.** Vendor is and shall be at all times acting as an independent contractor and not as an employee of the City. The Vendor shall secure at its expense, and shall be responsible for all payments of income tax, social security, state disability insurance compensation, unemployment compensation, and all other payroll deductions for the Vendor, officer, agents, employees and subcontractors. The Vendor shall also secure all applicable business licenses, if required, in connection with the contract services, including all required licenses for Vendor's officers, agents, employees and subcontractors.

Page 1 of 9

- **V. TERMINATION.** The City may terminate this Agreement for good cause. "Good cause" shall include, without limitation, any one or more of the following events:
- A. The Vendor's refusal or failure to supply a sufficient number of properly skilled workers or proper materials for completion of this Agreement.
- B. The Vendor's failure to complete this Agreement within the time specified in this Agreement.
- C. The Vendor's failure to make full and prompt payment to subcontractors or for material or labor.
  - D. The Vendor's failure to comply with federal, state or local laws, rules or regulations.
  - E. The Vendor's filing for bankruptcy or becoming adjudged bankrupt.

If the City terminates this Agreement for good cause, the Vendor shall not receive any further monies due under this Agreement until the goods, materials, and services required by this Agreement are completed and fully performed by the City or a third party of the City's choosing.

- VI. **CHANGES.** The City may issue a written change order for any change in the goods, materials or services to be provided during the performance of this Agreement. If the Vendor determines, for any reason, that a change order is necessary, Vendor must submit a written change order request to an authorized agent of the City within fourteen (14) calendar days of the date Vendor knew or should have known of the facts and events giving rise to the requested change. If the City determines that the change increases or decreases the Vendor's costs or time for performance, the City will make an equitable adjustment. The City will attempt, in good faith, to reach agreement with the Vendor on all equitable adjustments. However, if the parties are unable to agree, the City will determine the equitable adjustment as it deems appropriate. The Vendor shall proceed with the change order work upon receiving either a written change order from the City or an oral order from the City before actually receiving the written change order. If the Vendor fails to require a change order within the time allowed, the Vendor waives its right to make any claim or submit subsequent change order requests for that portion of the contract work. If the Vendor disagrees with the equitable adjustment the Vendor must complete the change order work; however, the Vendor may elect to protest the adjustment as provided below:
- A. <u>Procedure and Protest by the Vendor.</u> If the Vendor disagrees with anything required by a change order, another written order, or an oral order from the City, including any direction, instruction, interpretation, or determination by the City, the Vendor shall:
  - 1. Immediately give a signed written notice of protest to the City;
- 2. Supplement the written protest within fourteen (14) calendar days with a written statement that provides the following information:
  - a. The date of the Vendor's protest.

- b. The nature and circumstances that caused the protest.
- c. The provisions in this Agreement that support the protest.
- d. The estimated dollar cost, if any, of the protested work and how that estimate was determined.
- e. An analysis of the progress schedule showing the schedule change or disruption if the Vendor is asserting a schedule change or disruption.
- 3. The Vendor shall keep complete records of extra costs and time incurred as a result of the protested work. The City shall have access to any of the Vendor's records needed for evaluating the protest.

The City will evaluate all protests, provided the procedures in this section are followed. If the City determines that a protest is valid, the City will adjust payment for work or time by an equitable adjustment. No adjustment will be made for an invalid protest.

- B. <u>Vendor's Duty to Complete Protested Work</u>. In spite of any protest, the Vendor shall proceed promptly to provide the goods, materials and services required by the City under this Agreement.
- C. <u>Vendor's Acceptance of Changes</u>. The Vendor accepts all requirements of a change order by: (1) endorsing it, (2) writing a separate acceptance, or (3) not protesting in the way this section provides. A change order that is accepted by Vendor as provided in this section shall constitute full payment and final settlement of all claims for contract time and for direct, indirect and consequential costs, including costs of delays related to any work, either covered or affected by the change.
- D. <u>Failure to Protest Constitutes Waiver</u>. By not protesting as this section provides, the Vendor also waives any additional entitlement and accepts from the City any written or oral order (including directions, instructions, interpretations, and determination).
- E. <u>Failure to Follow Procedures Constitutes Waiver</u>. By failing to follow the procedures of this section, the Vendor completely waives any claims for protested work and accepts from the City any written or oral order (including directions, instructions, interpretations, and determination).
- VII. CLAIMS. The Vendor shall give written notice to the City of all claims other than change orders within fourteen (14) calendar days of the occurrence of the events giving rise to the claims. Any claim for damages, additional payment for any reason, or extension of time, whether under this Agreement or otherwise, shall be conclusively deemed to have been waived by the Vendor unless a timely written claim is made in strict accordance with the applicable provisions of this Agreement; or, if (and only if) no such provision is applicable, unless that claim is set forth in detail in writing and received by the City within seven (7) calendar days from the date Vendor knew, or should have known, of the facts giving rise to the claim. At a minimum, a Vendor's written claim must include the information set forth regarding protests in Section VI(A)(2)(a)-(e).

FAILURE TO PROVIDE A COMPLETE, WRITTEN NOTIFICATION OF CLAIM

WITHIN THE TIME ALLOWED SHALL BE AN ABSOLUTE WAIVER OF ANY CLAIMS ARISING IN ANY WAY FROM THE FACTS OR EVENTS SURROUNDING THAT CLAIM OR CAUSED BY THAT DELAY.

Vendor must, in any event, file any claim or bring any suit arising from or connected with this Agreement within 120 calendar days from the date the contract work is complete.

**VIII. WARRANTY.** Goods purchased hereunder are accompanied by an express written manufacturer's warranty ("Warranty) and, except as previously provided in this Agreement, is the only warrant offered on such goods. The Vendor shall correct all defects in workmanship and materials during the term of the Warranty set forth in Vendor's Quotation ("Warranty Term") in accordance with the Warranty Term. Defects corrected under the Warranty are warranted for the time remaining under the Warranty Term. The Vendor shall begin to correct any defects within seven (7) calendar days of its receipt of notice from the City of the defect. If the Vendor does not accomplish the corrections within a reasonable time, the City may complete the corrections at the expense of Vendor.

**IX. INDEMNIFICATION.** Vendor shall defend, indemnify and hold the City, its officers, officials, employees, agents and volunteers harmless from any and all third party claims, injuries, damages, losses or suits, including all legal costs and attorney fees, arising out of or in connection with bodily injury, death or tangible property damage to the extend caused by defective goods manufactured by Vendor and delivered to City under this Agreement.. Vendor's obligation to indemnify shall not extend to that portion of damages caused by the City's sole negligence.

The City's inspection or acceptance of any of Vendor's work when completed shall not be grounds to avoid any of these covenants of indemnification.

Should a court of competent jurisdiction determine that this Agreement is subject to RCW 4.24.115, then, in the event of liability for damages arising out of bodily injury to persons or damages to property caused by or resulting from the concurrent negligence of the Vendor and the City, its officers, officials, employees, agents and volunteers, the Vendor's liability hereunder shall be only to the extent of the Vendor's negligence.

IT IS FURTHER SPECIFICALLY AND EXPRESSLY UNDERSTOOD THAT THIS INDEMNIFICATION CONSTITUTES THE VENDOR'S WAIVER OF IMMUNITY UNDER INDUSTRIAL INSURANCE, TITLE 51 RCW, SOLELY FOR THE PURPOSES OF THIS INDEMNIFICATION. THE PARTIES ACKNOWLEDGE THAT THEY HAVE MUTUALLY NEGOTIATED THIS WAIVER.

The provisions of this section shall survive the expiration or termination of this Agreement.

**X. INSURANCE.** The Vendor shall procure and maintain for the duration of this Agreement, insurance against claims for injuries to persons or damage to property that may arise from or in connection with the performance of the contract work by the Vendor, its agents, representatives, employees or subcontractors.

Before beginning work on the project described in this Agreement, the Vendor shall provide a <u>Certificate of Insurance</u> evidencing:

- A. <u>Automobile Liability</u> insurance with limits no less than \$1,000,000 combined single limit per accident for bodily injury and property damage; and
- B. <u>Commercial General Liability</u> insurance written on an occurrence basis with limits no less than \$1,000,000 combined single limit per occurrence and \$2,000,000 aggregate for personal injury, bodily injury, and property damage. Coverage shall include but not be limited to: blanket contractual; products/completed operations/broad form property damage; and employer's liability.
- C. <u>Excess Liability</u> insurance with limits not less than \$1,000,000 limit per occurrence and aggregate.
- D. <u>Professional Liability</u> insurance with limits no less than \$1,000,000 limit per occurrence/claim.
- E. <u>Workers Compensation</u> insurance as statutorily required by the Industrial Insurance Act of the State of Washington, Title 51, Revised Code of Washington and employer's liability with limits not less than \$1,000,000.

Any payment of deductible or self-insured retention shall be the sole responsibility of the Vendor.

All required policies shall be provided on an "occurrence" basis except professional liability insurance (if required), which shall be provided on a "claims-made" basis.

The City shall be named as an additional insured on the Commercial General Liability insurance policy, as respects work performed by or on behalf of the Vendor and a copy of the endorsement naming the City as additional insured shall be attached to the <u>Certificate of Insurance</u>. The City reserves the right to receive a certified copy of all the required insurance policies.

The Vendor's Commercial General Liability insurance shall contain a clause stating that coverage shall apply separately to each insured against whom claim is made or suit is brought, except with respects to the limits of the insurer's liability.

The Vendor's insurance shall be primary and non-contributory insurance as respects the City and shall contain a waiver of subrogation against the City for claims arising out of any operations, liabilities and obligations to which coverage applies. It shall be an affirmative obligation upon Vendor to advise the City's Risk Manager by fax at (360) 473-5161, or by certified mail, return receipt requested to City of Bremerton, Attn: Risk Management, 345 6<sup>th</sup> Street, Suite 100, Bremerton, WA 98337 within two days of the cancellation, suspension or substantive change of any insurance policy required herein, and failure to do so shall be construed to be a breach of this Agreement.

The City also reserves its unqualified right to require at any time and for any reason, proof of coverage in the form of a duplicate of the insurance policy with all endorsements as evidence of coverage.

### XI. MISCELLANEOUS.

- A. <u>Licenses and Taxes.</u> Vendor shall possess a current Bremerton Business License and any regulatory license required to fulfill Vendor's obligations under this Agreement. B&O taxes shall be paid when due, and Vendor, by this Agreement, assigns any payments due under this Agreement to the City Clerk for payment of such taxes which have been declared delinquent.
- B. <u>Conflict and Precedence.</u> In the event of a conflict between the contract documents, the document which rates higher on the following list shall take precedence:
  - 1. Amendments / Change Orders to Goods and Services Agreement
  - 2. Goods and Services Agreement
  - 3. Specifications
  - 4. Terms and Conditions
  - 5. Vendor's Proposal
- C. <u>Documents Incorporated by Reference.</u> The following documents are incorporated by reference, including but not limited to:
  - 1. Terms and Conditions,
  - 2. Specifications,
  - 3. Proposal, and
  - 4. Non-Collusion Affidavit.
- D. <u>Use of Photographs and Images</u>. Vendor shall not use or distribute photographs or images depicting City officials, personnel, property, or equipment whether prepared by Vendor or provided by City without prior written consent of the City. The City will not unreasonably withhold its consent.
- E. <u>Equal Employment Opportunity Statement.</u> In the hiring of employees for the performance of work under this Agreement, the Vendor, its subcontractors, or any person acting on behalf of Vendor shall not discriminate in any employment practice on the basis of age (40+), sex, race, creed, color, national origin, sexual orientation/gender identity, marital status, military status, or the presence of any physical, mental or sensory disability.
- F. <u>ADA Statement.</u> The City of Bremerton does not discriminate on the basis of disability in programs and activities, which it operates pursuant to the requirements of the Americans with Disabilities Act of 1990, and ADA Amendments Act. This policy extends to both employment and admission to participation in the programs, services and activities of the City of Bremerton. Reasonable accommodation for employees or applicants for employment will be provided.
- G. <u>Compliance with Laws</u>. Vendor shall comply with all federal, state and local laws, rules and regulations throughout every aspect in the performance of this Agreement.

- H. <u>Prevailing Wages</u>. Vendor shall file a "Statement of Intent to Pay Prevailing Wages" with the State of Washington Department of Labor & Industries prior to commencing the contract work. Vendor shall pay prevailing wages and comply with Chapter 39.12 of the Revised Code of Washington, as well as any other applicable prevailing wage rate provisions. The latest prevailing wage rate revision issued by the Department of Labor and Industries is attached.
- I. <u>Work Performed at Vendor's Risk</u>. Vendor shall take all precautions necessary and shall be responsible for the safety of its employees, agents, and subcontractors in the performance of this Agreement. All work shall be done at Vendor's own risk, and Vendor shall be responsible for any loss of or damage to materials, tools, or other articles used or held for use in connection with the work.
- J. <u>Governing Law.</u> This Agreement shall be governed and construed in accordance with the laws of the State of Washington. If any dispute arises between the City and Vendor under any of the provisions of this Agreement, resolution of that dispute shall be available exclusively under the jurisdiction, venue and rules of the Kitsap County Superior Court, Kitsap County, Washington.
- K. <u>Attorney's Fees</u>. In any claim or lawsuit for damages arising from the parties' performance of this Agreement, each party shall be responsible for payment of its own legal costs and attorney's fees incurred in defending or bringing such claim or lawsuit; however, nothing in this subsection shall limit the City's right to indemnification under Section IX of this Agreement.
- L. <u>Written Notice</u>. All communications regarding this Agreement shall be sent to the parties at the addresses listed below, unless otherwise notified. Any written notice shall become effective upon delivery, but in any event three (3) calendar days after the date of mailing by registered or certified mail, and shall be deemed sufficiently given if sent to the addressee at the address stated in this Agreement.

Notices to be sent to: Notices to be sent to:

CITY: VENDOR:

Attn:Eric Burris Attn: Zach Schulte
City of Bremerton Cummins

345 6<sup>th</sup> Street, Suite 100 500 Jackson St

Bremerton, WA 98337-1891 Columbus, Ohio 47201-6258

- M. <u>Assignment</u>. Any assignment of this Agreement by the Vendor without the written consent of the City shall be void.
- N. <u>Modification</u>. No waiver, alteration, or modification of any of the provisions of this Agreement shall be binding unless in writing and signed by a duly authorized representative of the City and Vendor.

- O. <u>Severability</u>. If any one or more sections, subsections, or sentences of this Agreement are held to be unconstitutional or invalid, that decision shall not affect the validity of the remaining portion of this Agreement and the remainder shall remain in full force and effect.
- P. <u>Suspension & Debarment</u>. For contracts involving Washington State or Federal funding, Vendor hereby certifies, by signing this agreement, that neither it nor its principals are presently debarred, suspended, proposed for debarment, declared ineligible, or voluntarily excluded from participation in this transaction by any Washington State, Federal department, or agency. Vendor shall provide immediate written notice to the City if at any time it learns that it is or has become ineligible for certification. Should Vendor enter into a covered transaction with another firm, Vendor agrees by signing this agreement that it will verify that the firm with whom it intends to do business is not debarred, suspended, ineligible, excluded or disqualified.
- Q. <u>Entire Agreement</u>. The written provisions and terms of this Agreement, together with any attached Exhibits, supersede all prior verbal statements by any representative of the City, and those statements shall not be construed as forming a part of or altering in any manner this Agreement. This Agreement and any attached Exhibits contain the entire Agreement between the parties. Should any language in any Exhibit to this Agreement conflict with any language contained in this Agreement, the terms of this Agreement shall prevail.
- LIMITATION OF LIABILITY. NOTWITHSTANDING ANY OTHER TERM OF THIS AGREEMENT, IN NO EVENT SHALL VENDOR, ITS OFFICERS, DIRECTORS, EMPLOYEES, OR AGENTS BE LIABLE TO CITY OR ANY THIRD PARTY FOR ANY INDIRECT, INCIDENTAL, SPECIAL, PUNITIVE, OR CONSEQUENTIAL DAMAGES OF ANY KIND (INCLUDING WITHOUT LIMITATION DOWNTIME, LOSS OF PROFIT OR REVENUE, LOSS OF DATA, LOSS OF OPPORTUNITY, DAMAGE TO GOODWILL, ENHANCED DAMAGES, MONETARY REQUESTS RELATING TO RECALL EXPENSES AND REPAIRS TO PROPERTY, AND/OR DAMAGES CAUSED BY DELAY) IN ANY WAY RELATED TO OR ARISING FROM VENDOR'S SUPPLY OF EQUIPMENT UNDER THIS AGREEMENT OR THE USE OR PERFORMANCE OF EQUIPMENT SUPPLIED UNDER THIS AGREEMENT. IN NO EVENT SHALL VENDOR'S LIABILITY TO CITY OR ANY THIRD PARTY CLAIMING DIRECTLY THROUGH CITY OR ON CITY'S BEHALF UNDER THIS AGREEMENT EXCEED THE TOTAL COST OF EQUIPMENT SUPPLIED BY CUMMINS UNDER THIS AGREEMENT GIVING RISE TO THE CLAIM. BY ACCEPTANCE OF THIS AGREEMENT, CITY ACKNOWLEDGES CITY'S SOLE RECOVERY AGAINST VENDOR FOR ANY LOSS SHALL BE THE REMEDY PROVIDED HEREIN EVEN IF THE EXCLUSIVE REMEDY UNDER THE WARRANTY IS DEEMED TO HAVE FAILED OF ITS ESSENTIAL PURPOSE.

IN WITNESS WHEREOF, the parties below have executed this Agreement.

CITY OF BREMERTON	CUMMINS		
By:	By:		
Print Name:	Print Name:		
Its:	Its:		
Date:	Date:		
APPROVED AS TO FORM:	ATTEST:		
By:KYLIE J. FINNELL, Bremerton City Attorney	By:ANGELA HOOVER, City Clerk		

 $R: \label{legal} Legal \label{legal} Rev.\ O4\ 2023. docx$ 



June 30, 2023

## Prepared by

Zach Schulte (206) 794-9801 zach.t.schulte@cummins.com

We are pleased to provide you this quotation based on your inquiry.

Item	Description	Qty
1	DFEK Commercial Diesel Generator Set, 500kW Standby 60Hz  U.S. EPA, Stationary Emergency Application 500DFEK, Diesel Genset, 60Hz, 500kW-Standby Rating Duty Rating - Standby Power (ESP) Emission Certification, EPA, Tier 2, NSPS CI Stationary Emergency Listing - UL 2200 Cert - Seismic, IBC2000, IBC2003, IBC2006, IBC2009, IBC2011 None-Vibration Isolators-Normal Duty Voltage - 277/480, 3 Phase, Wye, 4 Wire Alternator - 60Hz, 12 Lead, Extended Range, 105C Housing-None Enclosure Paint-None Fuel Water Separator Control Mounting - Front Facing PowerCommand 2.3 Controller LCD Control Display Relays - Genset Status, User Configured Alarm - Audible, Engine Shutdown Signals - Auxiliary, 8 Inputs/8 Outputs Relay - Alarm Shutdown Control Display Language - English Circuit Breaker or Entrance Box or Terminal Box - Left Only Circuit Breaker or Terminal Box Right-None Bottom Entry, Left Circuit Breaker or Terminal Box Right-None Bottom Entry, Left Circuit Breaker or Terminal Box or Terminal Box, Right-None Indication - Ground Fault Exhaust Connector - NPT Engine Air Cleaner - Normal Duty Engine Cooling - Radiator, 40C Ambient Shutdown - Low Coolant Level Coolant Heater - 208/240/480 Volts AC, 40F Minimum Ambient Temperature Genset Warranty - 2 Years Base Literature - English Packing - None	1
2	OTECE, OTEC Transfer Switch-Electronic Control: 1200A  OTEC1200, Transfer Switch-, PowerCommand, 1200 Amp Listing - UL 1008/CSA Certification IBC Seismic Certification Application - Utility to Genset Cabinet - Type 1  Cable Lugs - Mechanical, 4 - 600MCM/Pole Poles - 3 (Solid Neutral) Frequency - 60 Hz System - 3 Phase, 3 or 4 Wire Voltage - 480 Volts AC Genset Starting Battery - 24V DC PC40 Control Auxiliary Relay - Switch in Emergency Position - 24 Volts DC	1



	Auxiliary Relay - Switch In Normal Position - 24 Volts DC Interface - Communications Network, MODBUS RTU Module Relay - Elevator Signal Transfer Switch Warranty - 2 Year Comprehensive	
3	Vibration Isolator, Seismic-2000lbs, 1.11" Deflection, 1802lbs/in Spring Rate	6
4	Battery Charger-10Amp, 120/208/240VAC, 12/24V, 50/60Hz	1
5	Exhaust silencer and flex, shipped loose and installed by others	1
6	Battery boxes and racks	1
7	Delivery to site, off-loading by others	1
8	Generator batteries, Group 8D	2
9	Start up and system testing with a 2 hour load bank test.	1

TOTAL: \$ 103,490.00

Tax 9.2%: 9,521.08

Grand Total: "113,011.08

Quote value does not include any tax.

## **EXCEPTIONS AND CLARIFICATIONS:**

No specifications or electrical drawings provided or reviewed for this proposal.

#### **COVID 19 SUPPLEMENTAL STATEMENT**

AS A RESULT OF THE OUTBREAK OF THE DISEASE COVID-19 ARISING FROM THE NOVEL CORONAVIRUS, TEMPORARY DELAYS IN DELIVERY, LABOUR OR SERVICES FROM CUMMINS AND ITS SUB-SUPPLIERS OR SUBCONTRACTORS MAY OCCUR. AMONG OTHER FACTORS, CUMMINS' DELIVERY OBLIGATIONS ARE SUBJECT TO CORRECT AND PUNCTUAL SUPPLY FROM OUR SUB-SUPPLIERS OR SUBCONTRACTORS, AND CUMMINS RESERVES THE RIGHT TO MAKE PARTIAL DELIVERIES OR MODIFY ITS LABOUR OR SERVICE. WHILE CUMMINS SHALL MAKE EVERY COMMERCIALLY REASONABLE EFFORT TO MEET THE DELIVERY, SERVICE OR COMPLETION OBLIGATIONS SET FORTH HEREIN, SUCH DATES ARE SUBJECT TO CHANGE.

## INTERNATIONAL BUILDING CODE (IBC) CERTIFICATION

The products in this quotation identified as meeting the requirements of the 2009 IBC have been certified by their respective manufactures via a combination of analytical testing and shaker table testing. Not all products have been shaker table tested. **OFFICE OF STATEWIDE HEALTH PLANNING AND DEVELOPMENT (OSHPD)** 

OSHPD seismic requirements are continuing to evolve. Please contact Cummins for the most current requirements for meeting OSHPD applications.

## SELECTIVE COORDINATION FOR NATIONAL ELECTRIC CODE (NEC) ARTICLE 700 AND 701 LOADS

Cummins generators are equipped with the manufacturer's recommended circuit breaker. Information regarding this device can be supplied upon request. This quotation is not valid if any changes to this circuit breaker(s) is required to coordinate with other devices in the electrical distribution system. If changes are required, the customer must provide a copy of the coordination study listing the manufacturers part number of the disconnect device to be supplied with the generator and a revised quotation will be issued.

## TRANSFER SWITCH WITHSTAND AND CLOSE RATINGS

Transfer switch(es), if included in this quotation, require a withstand and closing rating (WCR) capable of meeting the available upstream fault current (kAIC). The WCR may be based on a specific breaker rating or a time-based rating, and it is the responsibility of a qualified facility designer or engineer to verify compatibility. In the event that the proposed transfer switch(es) are not compatible, the transfer switch(es) will need to be re-quoted to ensure compatibility. A full listing of the WCR can be provided upon request and will be included as part of the submittal package.

#### **CUMMINS STANDARD EXCLUSIONS**

#### **Exhaust System**

All off-engine piping, hangers, flanges, gaskets, bolts, insulation, other materials and labor to install.

#### **Fuel System**

All fuel piping and materials not limited to; supply, return, venting, valves, coolers, filters, pumps, fittings, primary fuel regulator, storage tank & senders, external to genset package. All fuel for testing and initial fill. Fuel tank vent extensions and flame arrestors unless specifically listed in the Bill of Materials.

## **Cooling System**

Intake louvers, exhaust louvers, air dampers, sheet metal ducting, flex adapters, sound attenuators/baffles. All off engine piping, flexible connections, labor and coolant for remote cooling systems.





#### **Electrical**

All off-engine wiring, field terminations of wiring, and lugs other than those detailed in our submittal. Mounting Mounting bolts and anchors. Vibration isolators (if included) may be shipped loose for installation at the jobsite by others. Seismic engineering calculations.

## **Electrical Testing**

Not limited to International Electrical Testing Association (NETA), infrared scanning, harmonic content or other independent agency testing of switchgear, switchboards, protective relays, circuit breaker, electrical coordination studies, arc flash studies and reactive load site testing.

#### **Environmental Testing**

Environmental Protection Agency (EPA), local air quality district or other Authority Having Jurisdiction (AHJ), including acoustical.

## **Programming**

All protective relay settings, breaker settings, PLC programming or other user configurable device programming.

#### Documentation

Electronic submittals and operation and maintenance manuals will be provided. Printed copies are available upon request, additional charges may apply.

#### Miscellaneous

Site specific labeling. Exhaust backpressure, airflow restriction or vibration analysis

#### Design

Cummins is not responsible for system design or engineering and does not guarantee system performance standards. Cummins will supply documentation and reasonable assistance to others responsible for system engineering, design and performance.

#### **Taxes and Permit**

Any applicable sales tax, permits, fees, licenses.

#### **Bonds**

Any bid bond, payment or performance bond or other type of bond.

All items listed above are excluded and will only be supplied by Cummins if agreed upon, in writing, by a sales representative for Cummins.

## LEAD TIME:

#### Submittal

Typical submittal lead time is 3 - 4 weeks after receipt of purchase order.

#### Equipment

Current lead-time for the generator is 45 - 47 weeks after submittal approval and release for production.

Please feel free to contact me if you require any additional information; or if you have any further questions or concerns that I may be of assistance with.

Thank you for choosing Cummins.


#### Submitted by:

Zach Schulte, Territory Manager zach.t.schulte@cummins.com (206) 794-9801

**SUBMITTALS.** An order for the equipment covered by this quotation will be accepted on a hold for release basis. Your order will not be released and scheduled for production until written approval to proceed is received in our office. Such submittal approval shall constitute acceptance of the terms and conditions of this quotation unless the parties otherwise agree in writing.

THERE ARE ADDITIONAL CONTRACT TERMS AND CONDITIONS ATTACHED TO THIS QUOTATION, INCLUDING LIMITATIONS OF WARRANTIES AND LIABILITIES, WHICH ARE EXPRESSLY INCORPORATED HEREIN. BY ACCEPTING THIS QUOTATION, CUSTOMER ACKNOWLEDGES THAT THE CONTRACT TERMS AND CONDITIONS HAVE BEEN READ, FULLY UNDERSTOOD AND ACCEPTED.

Authorized Signature	 Date	



Project: City of Bremerton WWTP CE1 Quotation: Q-183740-20230630-1314

<Rest of the page is intentionally left blank>





## TERMS AND CONDITIONS FOR SALE OF POWER GENERATION EQUIPMENT

These Terms and Conditions for Sale of Power Generation Equipment, together with the quote ("Quote"), sales order ("Sales Order"), and/or credit application ("Credit Application") on the front side or attached hereto, are hereinafter collectively referred to as this "Agreement" and shall constitute the entire agreement between the customer identified in the Quote ("Customer") and Cummins Inc. ("Cummins") and supersede any previous representation, statements, agreements or understanding (oral or written) between the parties with respect to the subject matter of this Agreement. Customer shall be deemed to have made an unqualified acceptance of these Terms and Conditions and it shall become a binding agreement between the parties on the earliest of the following to occur: (i) Cummins' receipt of Customer's purchase order or purchase order number; (ii) Customer's signing or acknowledgment of this Agreement; (iii) Cummins' release of equipment to production pursuant to Customer's oral or written instruction or direction; (iv) Customer's payment of any amounts due to Cummins; or (v) any other event constituting acceptance under applicable law. No prior inconsistent course of dealing, course of performance, or usage of trade, if any, constitutes a waiver of, or serves to explain or interpret, the Terms and Conditions set forth in this Agreement. Electronic transactions between Customer and Cummins will be solely governed by the Terms and Conditions of this Agreement, and any terms and conditions on Customer's website or other internet site will be null and void and of no legal effect on Cummins. In the event Customer delivers, references, incorporates by reference, or produces any purchase order or document, specifications, agreement (whether upstream or otherwise), or any other terms and conditions related thereto, then such specifications, terms, document, or other agreement: (i) shall be null and void and of no legal effect on Cummins, and (ii) this Agreement shall remain the governing terms of the transaction.

- 1. SCOPE. Cummins shall supply power generation equipment and any related parts, materials and/or services expressly identified in this Agreement (collectively, "Equipment"). No additional services, parts or materials are included in this Agreement unless mutually agreed upon by the parties in writing. A Sales Order for Equipment is accepted on a hold for release basis. The Sales Order will not be released and scheduled for production until written approval to proceed is received from Customer. A Quote is limited to the plans and specifications section specifically referenced in the Quote. No other sections shall apply. Additional requirements for administrative items may require additional costs. The Quote does not include off unit wiring, off unit plumbing, offloading, rigging, installation, exhaust insulation or fuel, unless otherwise stated and mutually agreed to in writing by the parties. Unless otherwise agreed by Cummins in writing, this Quote is valid for a maximum period of thirty (30) days from the date appearing on the first page of this Quote ("Quote Validation Period"). At the end of the Quote Validation Period, this Quote will automatically expire unless accepted by Customer prior to the end of the Quote Validation Period. The foregoing notwithstanding, in no event shall this Quote Validation Period be deemed or otherwise considered to be a firm offer period nor to establish an option contract, and Cummins hereby reserves its right to revoke or amend this Quote at any time prior to Customer's acceptance.
- 2. SHIPPING; DELIVERY; DELAYS. Unless otherwise agreed in writing by the parties, Equipment shall be delivered FOB origin, freight prepaid to first destination. For consumer and mobile products, freight will be charged to Customer. Unless otherwise agreed to in writing by the parties, packaging method, shipping documents and manner, route and carrier and delivery shall be as Cummins deems appropriate. Cummins may deliver in installments. A reasonable storage fee, as determined in Cummins' sole discretion, may be assessed if delivery of the Equipment is delayed, deferred, or refused by Customer. In the event Customer fails to take any or all shipments of Equipment ordered hereunder within thirty (30) days of the agreed upon delivery date, Cummins shall have the right, in its sole discretion to either (i) charge a minimum storage fee in the amount of one and one-half percent (1.5%) per month of the total quoted amount; or (ii) consider the Equipment abandoned and, subject to local laws, may (a) make the Equipment available for auction or sale to other customers or the public, or (b) otherwise use, destroy, or recycle the Equipment at Customer's sole cost and expense. The foregoing remedies shall be without prejudice to Cummins' right to pursue other remedies available under the law, including without limitation, recovery of costs and/or losses incurred due to the storage, auction, sale, destruction, recycling, or otherwise of the Equipment. Offloading, handling, and placement of Equipment and crane services are the responsibility of Customer and not included unless otherwise stated. All shipments are made within normal business hours, Monday through Friday. Any delivery, shipping, installation, or performance dates indicated in this Agreement are estimated and not guaranteed. Further, delivery time is subject to confirmation at time of order and will be in effect after engineering drawings have been approved for production. Cummins shall use commercially reasonable efforts to meet estimated dates, but shall not be liable to customer or any third party for any delay in delivery, shipping, installation, or performance, however occasioned, including any delays in performance that result directly or indirectly from acts of Customer or any unforeseen event, circumstance, or condition beyond Cummins' reasonable control including, but not limited to, acts of God, actions by any government authority, civil strife, fires, floods, windstorms, explosions, riots, natural disasters, embargos, wars, strikes or other labor disturbances, civil commotion, terrorism, sabotage, late delivery by Cummins' suppliers, fuel or other energy shortages, or an inability to obtain necessary labor, materials, supplies, equipment or manufacturing facilities. AS A RESULT OF COVID-19 RELATED EFFECTS OR INDUSTRY SUPPLY CHAIN DISRUPTIONS, TEMPORARY DELAYS IN DELIVERY, LABOR OR SERVICES FROM CUMMINS AND ITS SUB-SUPPLIERS OR SUBCONTRACTORS MAY OCCUR. AMONG OTHER FACTORS, CUMMINS' DELIVERY OBLIGATIONS ARE SUBJECT TO CORRECT AND PUNCTUAL SUPPLY FROM OUR SUB-SUPPLIERS OR SUBCONTRACTORS, AND CUMMINS RESERVES THE RIGHT TO MAKE PARTIAL DELIVERIES OR MODIFY ITS LABOR OR SERVICE. WHILE CUMMINS SHALL MAKE COMMERCIALLY REASONABLE EFFORTS TO MEET THE DELIVERY, SERVICE OR COMPLETION



OBLIGATIONS SET FORTH HEREIN, SUCH DATES ARE SUBJECT TO CHANGE. IN THE EVENT DELIVERY, SHIPPING, INSTALLATION, OR PERFORMANCE IS DELAYED, HOWEVER OCCASSIONED, DUE TO EVENTS BEYOND CUMMINS' REASONABLE CONTROL, THEN THE DATE OF DELIVERY, SHIPPING, INSTALLATION, OR PERFORMANCE FOR THE EQUIPMENT OR SERVICES SHALL BE EQUITABLY EXTENDED FOR A PERIOD EQUAL TO THE TIME LOST, PLUS REASONABLE RAMP-UP.

- 3. PAYMENT TERMS; CREDIT; RETAINAGE. Unless otherwise agreed to by the parties in writing and subject to credit approval by Cummins, payments are due thirty (30) days from the date of the invoice. If Customer does not have approved credit with Cummins, as solely determined by Cummins, payments are due in advance or at the time of supply of the Equipment. If payment is not received when due, in addition to any rights Cummins may have at law, Cummins may charge Customer eighteen percent (18%) interest annually on late payments, or the maximum amount allowed by law. Customer agrees to pay Cummins' costs and expenses (including reasonable attorneys' fees) related to Cummins' enforcement and collection of unpaid invoices, or any other enforcement of this Agreement by Cummins. Retainage is not acceptable nor binding, unless required by statute or accepted and confirmed in writing by Cummins prior to shipment. If Customer fails to make any payments to Cummins when due and payable, and such failure continues for more than sixty (60) days from the date of the invoice, or less if required by applicable law, then Cummins may, at Cummins' sole discretion and without prejudice to any other rights or remedies, either (i) terminate this Agreement; or (ii) postpone delivery of any undelivered Equipment in Cummins' possession and/or suspend its services until payment for unpaid invoices is received.
- **4. TAXES; EXEMPTIONS.** Unless otherwise stated, the Quote excludes all applicable local, state and federal sales and/or use taxes, permits and licensing. Customer must provide a valid resale or exemption certificate prior to shipment of Equipment or applicable taxes will be added to the invoice.
- **5. TITLE; RISK OF LOSS.** Unless otherwise agreed in writing by the parties, title and risk of loss for the Equipment shall pass to Customer upon delivery of the Equipment by Cummins to freight carrier or to Customer at pickup at Cummins' facility.
- 6. INSPECTION AND ACCEPTANCE. Customer shall inspect the Equipment upon delivery, before offloading, for damage, defects, and shortage. Any and all claims which could have been discovered by such inspection shall be deemed absolutely and unconditionally waived unless noted by Customer on the bill of lading. Where Equipment is alleged to be non-conforming or defective, written notice of defect must be given to Cummins within three (3) days from date of delivery after which time Equipment shall be deemed accepted. Cummins shall have a commercially reasonable period of time in which to correct such non-conformity or defect. If non-conformity or defect is not eliminated to Customer's reasonable satisfaction, Customer may reject the Equipment (but shall protect the Equipment until returned to Cummins) or allow Cummins another opportunity to undertake corrective action. In the event startup of the Equipment is included in the services, acceptance shall be deemed to have occurred upon successful startup.
- 7. LIEN; SECURITY AGREEMENT. Customer agrees that Cummins retains all statutory lien rights. To secure payment, Customer grants Cummins a Purchase Money Security Interest in the Equipment. If any portion of the balance is due to be paid following delivery, Customer agrees to execute and deliver such security agreement, financing statements, deed of trust and such other documents as Cummins may request from time to time in order to permit Cummins to obtain and maintain a perfected security interest in the Equipment; or in the alternative, Customer grants Cummins a power of attorney to execute and file all financing statements and other documents needed to perfect this security interest. Cummins may record this Agreement, bearing Customer's signature, or copy of this Agreement in lieu of a UCC-1, provided that it shall not constitute an admission by Cummins of the applicability or non-applicability of the UCC nor shall the failure to file this form or a UCC-1 in any way affect, alter, or invalidate any term, provision, obligation or liability under this Agreement. The security interest shall be superseded if Customer and Cummins enter into a separate security agreement for the Equipment. Prior to full payment of the balance due, Equipment will be kept at Customer's location noted in this Agreement, will not be moved without prior notice to Cummins, and is subject to inspection by Cummins at all reasonable times.

05.01.2023

- 8. CANCELLATION; CHARGES. Orders placed with and accepted by Cummins may not be cancelled except with Cummins' prior written consent. If Customer seeks to cancel all or a portion of an order placed pursuant to this Agreement, and Cummins accepts such cancellation in whole or in part, Customer shall be assessed cancellation charges as follows: (i) 10% of total order price if cancellation is received in Cummins' office after Cummins has provided submittals and prior to releasing equipment to be manufactured; (ii) 25% of total order price if cancellation is received in Cummins' office after receipt of submittal release to order, receipt of a purchase order for a generator already on order with the factory, or is asked to make any hardware changes to the equipment already on order with the factory; (iii) 50% of total order price if cancellation is received in Cummins' office sixty (60) or fewer days before the scheduled shipping date on the order; or (iv) 100% of total order price if cancellation is received in Cummins' office after the equipment has shipped from the manufacturing plant.
- 9. TERMINATION. Cummins may, at any time, terminate this Agreement for convenience upon sixty (60) days' written notice to Customer. If the Customer defaults by (i) breaching any term of this Agreement, (ii) becoming insolvent or declared bankrupt, or (iii) making an assignment for the benefit of creditors, Cummins may, upon written notice to Customer, immediately terminate this Agreement. Upon such termination for default, Cummins shall immediately cease any further performance under this Agreement, without further obligation or liability to Customer, and Customer shall pay Cummins for any Equipment or services supplied under





this Agreement, in accordance with the payment terms detailed in Section 3. If a notice of termination for default has been issued and is later determined, for any reason, that the Customer was not in default, the rights and obligations of the parties shall treat the termination as a termination for convenience.

10. MANUALS. Unless otherwise stated, electronic submittals and electronic operation and maintenance manuals will be provided, and print copies may be available upon Customer's request at an additional cost.

- 11. TRAINING; START UP SERVICES; INSTALLATION. Startup services, load bank testing, and owner training are not provided unless otherwise stated. Site startup will be subject to the account being current and will be performed during regular Cummins business hours, Monday to Friday. Additional charges may be added for work requested to be done outside standard business hours, on weekends, or holidays. One visit is allowed unless specified otherwise in the Quote. A minimum of two-week prior notice is required to schedule site startups and will be subject to prior commitments and equipment and travel availability. A signed site check sheet confirming readiness will be required, and Cummins personnel may perform an installation audit prior to the startup being completed. Any issues identified by the installation audit shall be corrected at the Customer's expense prior to the start-up. Portable load banks for site test (if offered in the Quote) are equipped with only 100 feet of cable. Additional lengths may be arranged at an extra cost. Cummins is not responsible for any labor or materials charged by others associated with start-up and installation of Equipment, unless previously agreed upon in writing. Supply of fuel for start-up and/or testing, fill-up of tank after start up, or change of oil is not included unless specified in the Quote, All installation/execution work at the site including, but not limited to: civil, mechanical, electrical, supply of wall thimbles, exhaust extension pipe, elbows, hangers, expansion joints, insulation and cladding materials, fuel/oil/cooling system piping, air ducts, and louvers/dampers is not included unless specified in the Ouote. When an enclosure or subbase fuel tank (or both) are supplied, the openings provided for power cable and fuel piping entries, commonly referred to as "stubups", must be sealed at the site by others before commissioning. All applications, inspections and/or approvals by authorities are to be arranged by Customer.
- 12. MANUFACTURER'S WARRANTY. Equipment purchased hereunder is accompanied by an express written manufacturer's warranty ("Warranty") and, except as expressly provided in this Agreement, is the only warranty offered on the Equipment. A copy of the Warranty is available upon request. While this Agreement and the Warranty are intended to be read and applied in conjunction, where this Agreement and the Warranty conflict, the terms of the Warranty shall prevail.
- 13. WARRANTY PROCEDURE. Prior to the expiration of the Warranty, Customer must give notice of a warrantable failure to Cummins and deliver the defective Equipment to a Cummins location or other location authorized and designated by Cummins to make the repairs during regular business hours. Cummins shall not be liable for towing charges, maintenance items such as oil filters, belts, hoses, etc., communication expenses, meals, lodging, and incidental expenses incurred by Customer or employees of Customer, "downtime" expenses, overtime expenses, cargo damages and any business costs and losses of revenue resulting from a warrantable failure.

## 14. LIMITATIONS ON WARRANTIES.

THE REMEDIES PROVIDED IN THE WARRANTY AND THIS AGREEMENT ARE THE SOLE AND EXCLUSIVE WARRANTIES AND REMEDIES PROVIDED BY CUMMINS TO THE CUSTOMER UNDER THIS AGREEMENT. EXCEPT AS SET OUT IN THE WARRANTY AND THIS AGREEMENT, AND TO THE EXTENT PERMITTED BY LAW, CUMMINS EXPRESSLY DISCLAIMS ALL OTHER REPRESENTATIONS, WARRANTIES, ENDORSEMENTS, AND CONDITIONS OF ANY KIND, EXPRESS OR IMPLIED, INCLUDING, WITHOUT LIMITATION, ANY STATUTORY OR COMMON LAW IMPLIED REPRESENTATIONS, WARRANTIES AND CONDITIONS OF FITNESS FOR A PURPOSE OR MERCHANTABILITY.

The limited warranty does not cover Equipment failures resulting from: (a) inappropriate use relative to designated power rating; (b) inappropriate use relative to application guidelines; (c) inappropriate use of an EPA-SE application generator set relative to EPA's standards; (d) normal wear and tear; (e) improper and/or unauthorized installation; (f) negligence, accidents, or misuse; (g) lack of maintenance or unauthorized or improper repair; (h) noncompliance with any Cummins published guideline or policy; (i) use of improper or contaminated fuels, coolants, or lubricants; (j) improper storage before and after commissioning; (k) owner's delay in making Equipment available after notification of potential Equipment problem; (l) replacement parts and accessories not authorized by Cummins; (m) use of battle short mode; (n) owner or operator abuse or neglect such as: operation without adequate coolant, fuel, or lubricants; over fueling; over speeding; lack of maintenance to lubricating, fueling, cooling, or air intake systems; late servicing and maintenance; improper storage, starting, warm-up, running, or shutdown practices, or for progressive damage resulting from a defective shutdown or warning device; or (o) damage to parts, fixtures, housings, attachments and accessory items that are not part of the generating set.

15. INDEMNITY. Customer shall indemnify, defend and hold harmless Cummins from and against any and all claims, actions, costs, expenses, damages and liabilities, including reasonable attorneys' fees, brought against or incurred by Cummins related to or arising out of this Agreement or the Equipment supplied under this Agreement (collectively, the "Claims"), where such Claims were caused or contributed to by, in whole or in part, the acts, omissions, fault or negligence of the Customer. Customer shall present any Claims covered by this indemnity to its insurance carrier unless Cummins directs that the defense will be handled by Cummins' legal counsel at Customer's expense.

Project: City of Bremerton WWTP CE1
Quotation: Q-183740-20230630-1314



#### 16. LIMITATION OF LIABILITY

NOTWITHSTANDING ANY OTHER TERM OF THIS AGREEMENT, IN NO EVENT SHALL CUMMINS, ITS OFFICERS, DIRECTORS, EMPLOYEES, OR AGENTS BE LIABLE TO CUSTOMER OR ANY THIRD PARTY, WHETHER IN CONTRACT OR IN TORT OR UNDER ANY OTHER LEGAL THEORY (INCLUDING, WITHOUT LIMITATION, STRICT LIABILITY OR NEGLIGENCE), FOR ANY INDIRECT, INCIDENTAL, SPECIAL, PUNITIVE, LIQUIDATED, OR CONSEQUENTIAL DAMAGES OF ANY KIND (INCLUDING WITHOUT LIMITATION DOWNTIME, LOSS OF PROFIT OR REVENUE, LOSS OF DATA, LOSS OF OPPORTUNITY, DAMAGE TO GOODWILL, ENHANCED DAMAGES, MONETARY REQUESTS RELATING TO RECALL EXPENSES AND REPAIRS TO PROPERTY, AND/OR DAMAGES CAUSED BY DELAY), OR IN ANY WAY RELATED TO OR ARISING FROM CUMMINS' SUPPLY OF EQUIPMENT UNDER THIS AGREEMENT OR THE USE OR PERFORMANCE OF EQUIPMENT SUPPLIED UNDER THIS AGREEMENT. IN NO EVENT SHALL CUMMINS' LIABILITY TO CUSTOMER OR ANY THIRD PARTY CLAIMING DIRECTLY THROUGH CUSTOMER OR ON CUSTOMER'S BEHALF UNDER THIS AGREEMENT EXCEED THE TOTAL COST OF EQUIPMENT SUPPLIED BY CUMMINS UNDER THIS AGREEMENT GIVING RISE TO THE CLAIM. BY ACCEPTANCE OF THIS AGREEMENT, CUSTOMER ACKNOWLEDGES CUSTOMER'S SOLE REMEDY AGAINST CUMMINS FOR ANY LOSS SHALL BE THE REMEDY PROVIDED HEREIN.

17. DEFAULT; REMEDIES. Customer shall be in breach and default if: (a) any of the payments or amounts due under this Agreement are not paid; (b) Customer fails to comply, perform, or makes any misrepresentation relating to any of the Customer's obligations or covenants under this Agreement; or (c) prior to full payment of the balance due, Customer ceases to do business, becomes insolvent, makes an assignment for the benefit of its creditors, appoints a receiver, commences an action for dissolution or liquidation, or becomes subject to bankruptcy proceedings, or the Equipment is attached, levied upon, seized under legal process, is subjected to a lien or encumbrance, or transferred by operation of law or otherwise to anyone other than Cummins. Upon the occurrence of any event of Customer's default, Cummins, at its sole option and without notice, shall have the right to exercise concurrently or separately any one or all of the following remedies, which shall be cumulative and not alternative: (a) to declare all sums due, and to become due, under this Agreement immediately due and payable; (b) to commence legal proceedings, including collection actions and specific performance proceedings, to enforce performance by Customer of any and all provisions of this Agreement, and to be awarded damages or injunctive relief for the Customer's breach; (c) to require the Customer to deliver the Equipment to Cummins' branch specified on the face of this Agreement; (d) to exercise one or more of the rights and remedies available to a secured party under applicable law; and (e) to enter, without notice or liability or legal process, onto any premises where the Equipment may be located, using force permitted by law, and there to disconnect, remove and repossess the Equipment, the Customer having waived further right to possession after default. A waiver of any event of default by Cummins shall not be a waiver as to any other or subsequent default. 18. CUSTOMER REPRESENTATIONS; RELIANCE. Customer is responsible for obtaining, at its cost, permits, import licenses, and other consents in relation to the Equipment, and if requested by Cummins, Customer shall make these permits, licenses, and consents available to Cummins prior to shipment. Customer represents that it is familiar with the Equipment and understands operating instructions and agrees to perform routine maintenance services. Until the balance is paid in full, Customer shall care for the Equipment properly, maintain it in good operating condition, repair and appearance; and Customer shall use it safely and within its rated capacity and only for purpose it was designed. Even if Customer's purchase of Equipment from Cummins under this Agreement is based, in whole or in part, on specifications, technical information, drawings, or written or verbal advice of any type from third parties, Customer has sole responsibility for the accuracy, correctness and completeness of such specifications, technical information, drawings, or advice. Cummins make no warranties or representations respecting the accuracy, correctness and completeness of any specifications, technical information, drawings, advice or other information provided by Cummins. Cummins makes no warranties or representations respecting the suitability, fitness for intended use, compatibility, integration or installation of any Equipment supplied under this Agreement. Customer has sole responsibility for intended use, for installation and design and performance where it is part of a power, propulsion, or other system. Limitation of warranties and remedies and all disclaimers apply to all such technical information, drawings, or advice. Customer acknowledges and agrees by accepting delivery of the Equipment that the Equipment purchased is of the size, design, capacity and manufacture selected by the Customer, and that Customer has relied solely on its own judgment in selecting the Equipment.

19. CONFIDENTIALITY. Each party shall keep confidential any information received from the other that is not generally known to the public and at the time of disclosure, would reasonably be understood by the receiving party to be proprietary or confidential, whether disclosed in oral, written, visual, electronic, or other form, and which the receiving party (or agents) learns in connection with this Agreement including, but not limited to: (a) business plans, strategies, sales, projects and analyses; (b) financial information, pricing, and fee structures; (c) business processes, methods, and models; (d) employee and supplier information; (e) specifications; and (f) the terms and conditions of this Agreement. Each party shall take necessary steps to ensure compliance with this provision by its employees and agents.

20. GOVERNING LAW AND JURISDICTION. This Agreement and all matters arising hereunder shall be governed by, interpreted, and construed in accordance with the laws of the State of Indiana without giving effect to any choice or conflict of law provision. The parties agree that the federal and state courts of the State of Indiana shall have exclusive jurisdiction to settle any dispute or claim



arising in connection with this Agreement or any related matter, and hereby waive any right to claim such forum would be inappropriate, including concepts of forum non conveniens.

- **21. INSURANCE.** Upon Customer's request, Cummins will provide to Customer a Certificate of Insurance evidencing Cummins' relevant insurance coverage.
- **22. ASSIGNMENT.** This Agreement shall be binding on the parties and their successors and assigns. Customer shall not assign this Agreement without the prior written consent of Cummins.
- **23. INTELLECTUAL PROPERTY.** Any intellectual property rights created by either party, whether independently or jointly, in the course of the performance of this Agreement or otherwise related to Cummins pre-existing intellectual property or subject matter related thereto, shall be Cummins' property. Customer agrees to assign, and does hereby assign, all right, title, and interest to such intellectual property to Cummins. Any Cummins pre-existing intellectual property shall remain Cummins' property. Nothing in this Agreement shall be deemed to have given Customer a license or any other rights to use any of the intellectual property rights of Cummins.
- **24. PRICING.** To the extent allowed by law, actual prices invoiced to Customer may vary from the price quoted at the time of order placement, as the same will be adjusted for prices prevailing on the date of shipment due to economic and market conditions at the time of shipment. Subject to local laws, Cummins reserves the right to adjust pricing on goods and services due to input and labor cost changes and/or other unforeseen circumstances beyond Cummins' control.
- 25. MISCELLANEOUS. Cummins shall be an independent contractor under this Agreement. All notices under this Agreement shall be in writing and be delivered personally, mailed via first class certified or registered mail, or sent by a nationally recognized express courier service to the addresses set forth in this Agreement. No amendment of this Agreement shall be valid unless it is writing and signed by an authorized representative of the parties hereto. Failure of either party to require performance by the other party of any provision hereof shall in no way affect the right to require such performance at any time thereafter, nor shall the waiver by a party of a breach of any of the provisions hereof constitute a waiver of any succeeding breach. Any provision of this Agreement that is invalid or unenforceable shall not affect the validity or enforceability of the remaining terms hereof. These terms are exclusive and constitute the entire agreement. Customer acknowledges that the provisions were freely negotiated and bargained for, and Customer has agreed to purchase of the Equipment pursuant to these Terms and Conditions. Acceptance of this Agreement is expressly conditioned on Customer's assent to all such Terms and Conditions. Neither party has relied on any statement, representation, agreement, understanding, or promise made by the other except as expressly set out in this Agreement. In the event Cummins incurs additional charges hereunder due to the acts or omissions of Customer, the additional charges will be passed on to the Customer, as applicable. Headings or other subdivisions of this Agreement are inserted for convenience of reference and shall not limit or affect the legal construction of any provision hereof. The Parties' rights, remedies, and obligations under this Agreement which by their nature are intended to continue beyond the termination or cancellation of this Agreement, including but not limited to the Section 16. Limitation of Liability provision contained herein, shall survive the expiration, termination, or cancellation of this Agreement. 26. COMPLIANCE. Customer shall comply with all laws applicable to its activities under this Agreement, including, without limitation, any and all applicable federal, state, and local anti-bribery, environmental, health, and safety laws and regulations then in effect. Customer acknowledges that the Equipment, and any related technology that are sold or otherwise provided hereunder may be subject to export and other trade controls restricting the sale, export, re-export and/or transfer, directly or indirectly, of such Equipment or technology to certain countries or parties, including, but not limited to, licensing requirements under applicable laws and regulations of the United States, the United Kingdom and other jurisdictions. It is the intention of Cummins to comply with these laws, rules, and regulations. Any other provision of this Agreement to the contrary notwithstanding, Customer shall comply with all such applicable all laws relating to the cross-border movement of goods or technology, and all related orders in effect from time to time, and equivalent measures. Customer shall act as the importer of record with respect to the Equipment and shall not resell, export, re-export, distribute, transfer, or dispose of the Equipment or related technology, directly or indirectly, without first obtaining all necessary written permits, consents, and authorizations and completing such formalities as may be required under such laws, rules, and regulations. In addition, Cummins has in place policies not to distribute its products for use in certain countries based on applicable laws and regulations including but not limited to UN, U.S., UK, and European Union regulations. Customer undertakes to perform its obligations under this Agreement with due regard to these policies. Strict compliance with this provision and all laws of the territory pertaining to the importation, distribution, sales, promotion and marketing of the Equipment is a material consideration for Cummins entering into this Agreement with Customer and continuing this Agreement for its term. Customer represents and warrants that it has not and shall not, directly or through any intermediary, pay, give, promise to give or offer to give anything of value to a government official or representative, a political party official, a candidate for political office, an officer or employee of a public international organization or any other person, individual or entity at the suggestion, request or direction or for the benefit of any of the above-described persons and entities for the purposes of inducing such person to use his influence to assist Cummins in obtaining or retaining business or to benefit Cummins or any other person in any way, and will not otherwise breach any applicable laws relating to anti-bribery. Any failure by Customer to comply with these provisions will constitute a default giving Cummins the right to immediate termination of this Agreement and/or the right to elect not to recognize the warranties associated with the Equipment.

Project: City of Bremerton WWTP CE1
Quotation: Q-183740-20230630-1314



Customer shall accept full responsibility for any and all civil or criminal liabilities and costs arising from any breaches of those laws and regulations and will defend, indemnify, and hold Cummins harmless from and against any and all fines, penalties, claim, damages, liabilities, judgments, costs, fees, and expenses incurred by Cummins or its affiliates as a result of Customer's breach.

27. To the extent applicable, this contractor and subcontractor shall abide by the requirements of 41 CFR §§ 60-1.4(a), 60-300.5(a) and 60-741.5(a). These regulations prohibit discrimination against qualified individuals based on their status as protected veterans or individuals with disabilities and prohibit discrimination against all individuals based on their race, color, religion, sex, sexual orientation, gender identity or national origin. Moreover, these regulations require that covered prime contractors and subcontractors take affirmative action to employ and advance in employment individuals without regard to race, color, religion, sex, sexual orientation, gender identity, national origin, protected veteran status or disability. The employee notice requirements set forth in 29 CFR Part 471, Appendix A to Subpart A, are hereby incorporated by reference into this contract.



## Public Works and Utilities Department

100 Oyster Bay Ave. N. • Bremerton, WA 98312 • (360) 473-5920 • FAX (360) 473-5360

DATE: August 3, 2022

TO: Procurement File

FROM: Cami Apfelbeck, Water Utility Manager

Eric Burris, Wastewater Utility Manager

SUBJECT: Sole Source Determination

In accordance with Bremerton Municipal Code 2.76.090, Sole Source Purchases, the purpose of this memorandum is to document the necessity of sole source procurement methodology for the purchase of Cummins generators and generator services.

Reasoning (check all supporting options below):

$\boxtimes$ Compatibility to existing City standard or to existing equipment, inventory, systems, data, programs or service. (Attach the business case for the standard and attach a copy of the standard if it is written).
$\Box$ Licensed or patented product with only one dealer. (Include a statement explaining why this particular licensed or patented product the only one suitable for your purpose)
☐ Authorized service provider, repair and/or warranty services. The City requires service or repair support for products or equipment owned by the City, and the vendor is either a factory authorized warranty service provider or that particular vendor is required for warranty services according to the conditions of a current City contract.
$\square$ Unique design: Requires unique features that are essential aesthetic requirements, or not practical to match to existing design or equipment, such as artwork. Describe.
$\square$ Special bargain: This might include a surplus item, an auction sale, used equipment, returned "open box" purchase, or other similar one-time bargains. Describe.
☐ Delivery date: Only one supplier can meet required delivery date. Explain why this delivery date is essential. This can only be used in limited circumstances, for delivery deadlines that are the result of an unanticipated situation, and not a circumstance that could have been reasonably anticipated or averted by advance City planning.
☐ Project or research continuity: Product, systems, services or data must comply with an ongoing project, research, data, testing or analysis without a compromise in the integrity of the project. Also, this should be a situation that cannot be replicated by another company because there is a



## Public Works and Utilities Department

that clearly shows such a requirement is imposed by the funding source.

100 Oyster Bay Ave. N. • Bremerton, WA 98312 • (360) 473-5920 • FAX (360) 473-5360

legal or physical obstruction to disclosing the project information to allow another company the opportunity to replicate. Examples include situations where a company has legal and/or proprietary rights to customization such as software code, or to data; or testing or data is collected through a unique measuring instrument that cannot be accurately duplicated and offered by another vendor.

□ Requirement by funding source: Lender, grantor (such as federal government) or other provider of funds requires the specific product, service or system. Attach a copy of the document

$\square$ Legal monopoly: Only one supplier, such as electricity, water, or sewage.
☐ Trial and evaluation projects: A limited duration, limited scope pilot, trial or evaluation of
product, range of products or services. A trial or evaluation project would typically be part
establishing a standard for a City department, or to pilot a particular product or services for a Ci
need. Describe the pilot, specify the scope of the pilot, and attach information to confirm that the
pilot is part of a purposeful department pilot initiative.

Other. Describe. Why is this the only company that can provide the sole source product or service? The reference section reference section explains why a particular product, manufacturer or service is necessary. The section below discusses why the company you request is the only available company.

## Cost/Quote support:

See attached quotes and service agreements. Our staff believes this is a fair and reasonable price.

Therefore, it is my determination that it is in the City's best interests to purchase Cummins generators and generator services through direct negotiation, pursuant to BMC 2.76.090 and 2.76.010, and that sole source purchase of these Cummins generators and generator services is justified for this procurement.

Recommended by:

Cami Apfelbeck Digitally signed by Cami Apfelbeck Date: 2022.08.03 11:35:35 -07'00'

Cami Apfelbeck, Water Utility Manager

Eric J. Burris Digitally signed by Eric J. Burris Date: 2022.08.03 12:11:49

Eric Burris, WWTP Manager

Approved by:

Tom Knuckey Digitally signed by Tom Knuckey Date: 2022.08.03 13:45:52 -07'00'

Thomas Knuckey, Public Works and Utilities Director

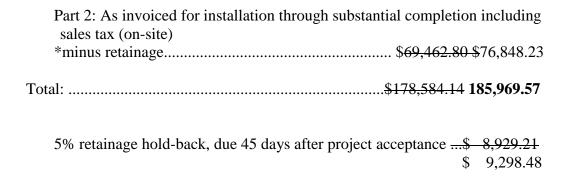
## AGENDA BILL CITY OF BREMERTON CITY COUNCIL

# **4**J

SUBJECT: Change Order No. 2 to the Publi Agreement with Utter Associates Design and Installation of Audio- Equipment at the Bremerton Mu	s, Inc for Visual	COUNCIL MEE	ession Date: ETING Date: Department: Presenter: Phone:	October 25, 2023 November 1, 2023 Municipal Court Melinda Monroe (360) 473-5306	
SUMMARY: The City's contractor, Utter Associated amount of \$7,358.43 bringing the total contract price to: \$185,969. requiring City Council approval. order 1 included a re-routing of cabling and connecting equipmed change was not provided to the upon and this request is consider were not as-builts for planning.	nicipal Court, are total changes 57. This is an action the Contractor conduit directly to the not included City until our Se	nd made a requito the agreeme ggregated 21% has agreed to the IT room a in the original optember close-	est for a final ant to \$33,369 increase to the his final contrand Change of the reach both. All work is	change order in the 57 and bringing the ne original contract of act amount. Change der 2 includes extray the contractor. This signed off and agr	e new cost e a is
ATTACHMENTS: Change order 2					
FISCAL IMPACTS (Include Bud	dgeted Amoun	t): no change			
STUDY SESSION AGENDA:	⊠ Limite	ed Presentation	ı □ Full F	resentation	
STUDY SESSION ACTION:	☑ Consent Age	nda □ Ge	neral Busines	s 🗆 Public He	aring
RECOMMENDED MOTION:					
Move to approve Change Order 2 to the Public Works Agreement with Utter Associates in the amount of \$7,385.43 and authorize the Mayor to finalize and execute the agreement with substantially the same terms and conditions as presented.					
COUNCIL ACTION:	e 🗌 Deny	☐ Table	☐ Contin	ue	n
Form Updated 11/09/2021					

## CONTRACT MODIFICATION AGREEMENT NO. 2 TO THE PUBLIC WORKS AGREEMENT BETWEEN THE CITY OF BREMERTON AND UTTER ASSOCIATES, INC.

PROJECT: Municipal Court Audio Visual Systems Upgrade - contract number: 6487 **CONSULTANT: Utter Associates, Inc.** DATE: October 4, 2023 THIS CONTRACT MODIFICATION AGREEMENT SPECIFICALLY AMENDS THE AGREEMENT (the "Contract") entered into between the City of Bremerton and Utter Associates, Inc. as entered into on February 16, 2023 and as modified on April 4, 2023. All provisions in the Contract shall remain in full force and effect except as expressly modified by this document. For valuable consideration and by mutual consent of the parties, the modifications to the Contract are as follows: I. Section <u>I. Scope</u>, is modified as follows: See additional Scope of Work items as attached in Exhibit A. Section \_\_\_\_\_\_, is modified as follows: NO CHANGE Section \_\_\_\_\_\_, is modified as follows: The original contract amount was one hundred fifty-two thousand and six-hundred Dollars (\$152,600.00). Modification No. 1 to this agreement resulted in an increase to the total contract price making the new total contract amount: one-hundred seventy-eight thousand, five hundred eighty-four dollars and fourteen cents (\$178,584.14). The City shall pay the Contractor for the additional work described above, based on time and materials, an amount not to exceed seven thousand three-hundred and eighty-five dollars and forty-three cents, (\$7,385.43) including sales tax and permits, for a total amended contract amount of one-hundred eighty-five thousand, nine hundred sixty-nine dollars and fifty-seven cents (\$185,969.57), including this Contract Modification. C. Payment Schedule: 20% due 15 days after contract signing ...... \$29,709.45 Part 1: As invoiced for design, system integration, equipment, removal, bonding, delivery and sales tax (up to on-site work)\* minus



Progress Payments. Contractor shall invoice the City for completed work per payment schedule in Exhibits A and B and at the above payment schedule, as soon as possible, after the first of each month, the Contractor shall submit to the City an invoice for payment for the Work performed for each Project in the preceding month less any retainage held per the schedule and rates in Exhibit A and Exhibit B.

II.

Contractor accepts all requirements of this Contract Modification by endorsing below. Contractor further agrees that this Contract Modification constitutes full and final settlement of all of the Consultant's claims for contract time and for all costs of any kind, including without limitation, costs of delays related to any work either covered or affected by this Contract Modification, claims related to on-site or home office overhead, or lost profits. This Contract Modification does not limit the City's right to bring a claim for past performance.

The undersigned Contractor approves the foregoing Contract Modification as to the changes, if any, in the contract price specified for each item, including any and all supervision costs and other miscellaneous costs relating to the change in work, and as to the extension of time allowed, if any, for completion of the entire work due to said Contract Modification.

This document will become a supplement of the contract and all provisions will apply hereto. It is understood that this Contract Modification shall be effective when approved by the City of Bremerton.

The parties whose names appear below warrant that they are authorized to enter into a contract modification that is binding on the parties of this contract. In addition, Contractor warrants that it has or will inform the surety of this change, and shall take appropriate action to modify any bonds required under the contract to address this change.

IN WITNESS WHEREOF, the parties have executed this Contract Modification on the day and year first written above.

UTTER ASSOCIATES, INC	THE CITY OF BREMERTON
By:	By:
Print Name:	Print Name:
Its:	Its:
Date:	Date:
APPROVED AS TO FORM:	ATTEST:
By:	Ву:
KYLIE J. FINNELL, Bremerton City Attorney	
	•

 $R: Legal \land Egal \land Ega$ 

## AGENDA BILL CITY OF BREMERTON CITY COUNCIL



SUBJECT:	Study Session Date:	October 25, 2023
Ordinance No. 5484 to amend and	COUNCIL MEETING Date:	November 1, 2023
re-establish City Rates and Fees for 2024	Department:	All
·	Presenter:	Mike Riley
	Phone:	(360) 473-5303
<b>SUMMARY:</b> Each year, as part of the budget process, rates and fees for services and make attached included recommended changes to fee	recommendations on any cha	anges needed. The
ATTACHMENTS: 1. Ordinance No. 5484; and	2) Exhibit A <i>Updated 11/1/2</i>	3 12:56 PM
FISCAL IMPACTS (Include Budgeted Amour demand for services. The 2024 proposed budgerelated rate tables.	•	•
STUDY SESSION AGENDA:	ted Presentation ⊠ Full I	Presentation
STUDY SESSION ACTION: ⊠ Consent Agen	da ☐ General Business	☐ Public Hearing
RECOMMENDED MOTION:		
Move to pass Ordinance No. 5484 amending ar	nd re-establishing City Rates	and Fees for 2024.
COUNCIL ACTION: Approve Deny	☐ Table ☐ Contir	nue 🔲 No Action

Form Updated 01/02/2018

## **ORDINANCE NO. 5484**

AN ORDINANCE of the City Council of the City of Bremerton, Washington, amending and reestablishing rates and fees for services established in Ordinance No. 5460 relating to Animal Control, Bremerton Kitsap Access Television ("BKAT"), Department of Community Development, Department of Financial Services, Fire Department, Gold Mountain Golf Course, Ivy Green Cemetery, Kitsap Conference Center, Municipal Court, Parking, Parks and Recreation Department, Police Department, Public Records, Department of Public Works and Utilities, Tax & License, Telecommunications, Transportation Benefit District, and other related services.

WHEREAS, the City Council, by this ordinance, desires to amend and reestablish the rates and fees established in Ordinance No. 5460; NOW THEREFORE,

THE CITY COUNCIL OF THE CITY OF BREMERTON, WASHINGTON, DOES HEREBY ORDAIN AS FOLLOWS:

<u>SECTION 1.</u> <u>Rate Tables Amended and Reestablished.</u> The rates and fees relating to Animal Control, Bremerton Kitsap Access Television ("BKAT"), Department of Community Development, Department of Financial Services, Fire Department, Gold Mountain Golf Course, Ivy Green Cemetery, Kitsap Conference Center, Municipal Court, Parking, Parks and Recreation Department, Police Department, Public Records, Department of Public Works and Utilities, Tax & License, Telecommunications, Transportation Benefit District, and other related services, as set forth in **Exhibit A** of Ordinance No. 5460, are hereby amended and reestablished in their entirety as set forth in the attached **Exhibit A** of this ordinance, said exhibit is incorporated herein by this reference.


<u>SECTION 2.</u> <u>Rate Tables - Effective Date</u>. The amendment and reestablishment of rate tables as set forth in Section 1 above shall be effective January 1, 2024.

<u>SECTION 3.</u> <u>Corrections.</u> The City Clerk and codifiers of this ordinance are authorized to make necessary corrections to this ordinance including, but not limited to, the correction of scrivener, clerical, typographical, and spelling errors, references, ordinance numbering, section/subsection numbers and any references thereto.

<u>SECTION 4.</u> <u>Severability.</u> If any one or more sections, subsections, or sentences of this ordinance are held to be unconstitutional or invalid, such decision shall not affect the validity of the remaining portion of this ordinance and the same shall remain in full force and effect.

**SECTION 5.** Effective Date. This ordinance shall take effect and be in force ten (10) days from and after its passage, approval and publication as provided by law.

PASSED by the City Council the		day of November, 2023.
		IEEE COLICIII DU C
		JEFF COUGHLIN, Council President
Approved this _	day of Nov	ember, 2023.
		GREG WHEELER, Mayor
ATTEST:		APPROVED AS TO FORM:
ANGELA HOOVER,	City Clerk	KYLIE FINNELL, City Attorney
PUBLISHED the	day of	, 2023.
EFFECTIVE the		, 2023.
ORDINANCE NO		



# 2023 RATES & FEES 2024 RATES & FEES

City of Bremerton

Ordinance No. 5460

## **TABLE OF CONTENTS**

Rate Table	Page
ANIMAL CONTROL	1
BREMERTON KITSAP ACCESS TELEVISION (BKAT)	2
DEPARTMENT OF COMMUNITY DEVELOPMENT	3
DEPARTMENT OF FINANCIAL SERVICES	11
FIRE DEPARTMENT	12
GOLD MOUNTAIN GOLF COURSE	14
IVY GREEN CEMETERY	15
KITSAP CONFERENCE CENTER	16
MUNICIPAL COURT	17
PARKING	18
PARKS & RECREATION DEPARTMENT	20
POLICE DEPARTMENT	26
PUBLIC RECORDS	27
DEPARTMENT OF PUBLIC WORKS & UTILITIES	28
TAX & LICENSE	29
TELECOMMUNICATIONS	30
TRANSPORTATION BENEFIT DISTRICT	31

## **TABLE A ANIMAL CONTROL FEES**

1.	Licenses for Dogs and Cats	
	a) For Each Cat Spayed or Neutered (Upon Proof of Spaying or Neutering)	
	Annual	\$ <del>7.50</del> 7.00
	- 3-Years	\$15.0 <u>0</u>
	– Lifetime	\$25.00
	b) For Each Dog Spayed or Neutered (Upon Proof of Spaying or Neutering)	
	Annual	\$ <del>12.50</del> 12.00
	– 3-Year	\$25.00
	<ul> <li>Lifetime</li> </ul>	\$45.00
	c) For Each Cat Not Spayed or Neutered	\$ <del>37.50</del> 40.00
	d) For Each Dog Not Spayed or Neutered	\$ <del>37.50</del> 50.00
	e) Senior Citizen Permanent Dog/Cat	\$ <del>12.50</del> 12.00
	f) Replacement Tag	\$ <del>1.00</del> 3.00
	g) Additional License Fee (for late renewal)	\$10.00
2.	License for Chickens	
	a) Annually up to five (5) chickens	\$12.50
	b) Senior permanent for up to five (5) chickens	\$12.50
3.	Impound and Redemption Fees - Domestic Animals	
	a) Impound	\$45.00
	b) Vaccination	\$45.00
	c) Boarding (per day)	\$20.00
	d) Medical care	Case dependent
_	e) Microchip	\$30.00
4.	Impound and Redemption Fees - Livestock	+
	a) Impound	\$60.00
	b) Boarding (per day)	\$40.00
	c) Medical care	Case dependent
	d) Special Transportation fee	\$120.00

2023 Rates & Fees 1 | P a g e

## TABLE B BREMERTON KITSAP ACCESS TELEVISION (BKAT)

1. PRE-PRODUCTION (STANDARD RATE)		
a) Equipment Consultation		\$109.00/hour
b) Program Development		\$109.00/hour
c) Research		\$109.00/hour
d) Location Scout (RT travel billed separately)		\$109.00/hour
e) Scripting		\$109.00/hour
f) Graphics Development		\$109.00/hour
, companies de l'organisme		φ = 00 10 0 / 110 u.
2. PRODUCTION (STANDARD RATE)*		
a) Set-up, Shooting, Breakdown		\$109.00/hour
b) Production		\$109.00/hour
c)b)_BreakdownTravel (portal to portal)		\$109.00/hour
*minimum of 2 hours for any productions Production at Standard Rat		
location/client-owned equipment or zoom coverage for government	: meetings with	n 1 staff onsite, 1 staff
on call or rate for BKAT studio production		
2 DECEMENTAL PROPERTY		
3. PRODUCTION (FIELD RATE)		¢120.00/barra
a) BKAT-owned equipment, 1 staff filming onsite		\$130.00/hour
b) BKAT-owned equipment with crew of 2-5 filming onsite \$		\$183.00/hour
LIVE STREAM SURCHARGE		
<u>LIVE STREAM SURCHARGE</u> (Support & Data Costs)		\$27.60/hour
		327.00/110u1
Live stream surcharge applies to live field productions only		
WEEKEND/HOLIDAY SURCHARGE		
(Friday after 5pm, Saturday, Sunday or Holiday		
Multiplied by applicable Standard and/or Field Production rates		1.5 x rate/hour
Multiplied by applicable Standard and/or Field Froduction rates		1.5 X Tate/Hour
3.4. POST PRODUCTION		
a) Edit		\$109.00/hour
b) Voice Over		\$109.00/hour
b)c) File processing, Playback Scheduling, Indexing, Archiving		\$109.00/hour
b)c) The processing, Flayback Scheduling, Indexing, Archiving		\$103.00/110a1
4.5. BKAT MEMBER TRAINING		
a) Studio - 3 hours of camera and director training – max 4 peop	ole	No Charge
b) Edit – First 3 hours		No Charge
Additional hours		\$109.00/hour
		7103100/11001
5.6. MISCELLANEOUS		
a) Cancellation fee (equivalent of 2 hour minimum charge)Studi	o rental for no	n-members
\$\frac{109.00/hour}{218.00}		
a)b) 32 GB thumb drive for video storage		\$5.00 each
BKAT Staff as crew	Additional	\$109.00/hour
		•

## 6.7. MEMBERSHIP (ANNUAL)

a) Individual Resident (within Kitsap County)	\$25.00
b) Individual Non-Resident	\$50.00
c) Organization – Resident (within Kitsap County)	\$75.00
d) Organization – Non-Resident	\$150.00

## 8. — 7. PUBLIC SERVICE ANNOUNCEMENT

BKAT will produce a <u>non—commercial PSA (subject to BKAT guidelines found in the current BKAT Policy Handbook)</u> with or without voiceover <u>to</u>. The <u>public service announcement will</u> air on BKAT for a minimum of two weeks. Client receives a digital copy for their own purposes.

		\$109.00/hour
9.	PUBLIC RECORDS DUPLICATION	
	a) Duplicate video tape to DVD (time dependent on meeting length)	\$109.00/hour
	b) Duplicate video tape to digital downloadable file	
	(time dependent on meeting length plus conversion process)	\$109.00/hour
	c) Duplicate DVD to digital downloadable file	
	(time dependent on conversion process)	\$109.00/hour

2023 Rates & Fees 3 | Page

## TABLE C DEPARTMENT OF COMMUNITY DEVELOPMENT

## 1. CODE ENFORCEMENT

a)	) A	BA	TE	ΜI	EN <sup>-</sup>	TS

Dangerous Building
 Garbage & Weed
 \$900 + Direct Service and Supply Cost
 \$640 + Direct Service and Supply Cost

## b) ABANDONED PROPERTY FINES & PENALTIES

Failure to Register
 Failure to Inspect, Maintain, and/or Secure
 \$1,000 + \$100 per day
 \$1,000 + \$100 per day

## c) RENTAL PROPERTY REGISTRATION FINES & PENALTIES

Failure to Register and File a Declaration of Compliance as Required

\$1,000 + \$100 per day

Failure to Obtain a Certificate of Inspection When Required

\$1,000 + \$100 per day

## 2. PLANNING

## a) SUBDIVISIONS

Boundary Line Adjustment \$365
 Preliminary Short \$1000 + \$150/lot

Preliminary Formal Plat/Binding Site Plan
 \$2500 (base) + per lot

1-100 lots \$150/lot
 101-200 lots \$100/lot
 201 + lots \$75/lot

Final Short
 Final Formal Plat/Binding Site Plan
 Minor Amendment
 Extension
 \$630 + \$40/lot
 \$945 + 40/lot
 \$630 (no lot fee)
 \$630 (no lot fee)

## b) SHORELINE MASTER PROGRAM

_	Substantial Development Permit	\$1300
_	Conditional Use Permit – Type II	\$850
_	Conditional Use Permit – Type III	\$1750
_	Shoreline Variance	\$1750
_	Permit Revision	\$325
_	Shoreline Exemption	\$100

## c) STATE ENVIRONMENTAL POLICY ACT (SEPA)

_	Checklist	\$320
_	Environmental Impact Statement Review/Adoption	\$650 +

additional cost of expertise

d)	PRE-APPLICATION CONFERENCE	\$100
e)	ZONING ORDINANCE	
-,	<ul> <li>Ordinance Amendments</li> </ul>	
	Text	\$740
	Rezone (Map Amendment)	\$740
	<ul><li>Variance</li></ul>	
	Administrative	\$325
	Public Hearing/Single Family	\$500
	Public Hearing/Other	\$1750
	<ul> <li>Development Agreements</li> </ul>	\$1600
	<ul> <li>Conditional Use Permit</li> </ul>	
	<ul> <li>Single Family Residential Type II</li> </ul>	\$350
	Single Family Residential Type III	\$500
	<ul> <li>Commercial / Non-Residential / Multifamily – Type II</li> </ul>	\$850
	<ul> <li>Commercial / Non-Residential / Multifamily – Type III</li> </ul>	\$1750
	<ul> <li>Non-Conforming Use Determination</li> </ul>	\$275
	<ul> <li>Director's Code Interpretation</li> </ul>	\$175
	<ul> <li>Zoning Code Verification</li> </ul>	Hourly Rate
f)	COMPREHENSIVE PLAN	
	<ul> <li>Text or Map Amendment</li> </ul>	\$1500
	<ul> <li>Combined Text and Map Amendment</li> </ul>	\$2500
g)	MULTIFAMILY TAX EXEMPTION	
	<ul> <li>Application</li> </ul>	\$1500
h)	DESIGN REVIEW BOARD	
	<ul> <li>Conceptual Design Conference</li> </ul>	\$500
	<ul> <li>Design Response Conference</li> </ul>	\$500
i)	CRITICAL AREA REVIEW	Hourly Rate
	(Dangerous trees, tree removal in sloped area, etc.)	
j)	FORESTRY	Hourly Rate
	Conversion Harvest Option Plan	
MI	SCELLANEOUS FEES	
a)	APPEAL (to Hearing Examiner)	\$350
b)	Hourly Rate	\$73.00
c)	Technology Surcharge on Permits	5% of Permit Fee
	(Permit Surcharge Levied on Fees Noted with *)	
d)	Third-Party Technical Review and Verification	Actual Cost
	(Geotechnical Evaluation, Habitat Review, Structural Engineering Review,	, ETC.)

3.

2023 Rates & Fees 5 | Page

## 4. SITE DEVELOPMENT

a) SITE PLAN REVIEW

Commercial / Non-Residential / Multifamily – Type II
 \$1,000
 SITE DEVELOPMENT PERMIT\*
 \$1,000

c) GRADING PERMIT AND PLAN REVIEW FEES\* Refer to Exhibit 4

## 5. BUILDING

a) CERTIFICATE OF OCCUPANCY \$73.00

b) BUILDING PERMIT FEES\* Refer to Exhibit 1

c) BUILDING PLAN REVIEW FEE 65% of the building permit fee as set forth in Exhibit 1

d) ESTABLISHED "BASIC" PLAN REVIEW 50% of Plan Review Fee

Pursuant to DCD policy

e) BUILDING PERMIT FEE FOR REROOF\* Valuation and Refer to Exhibit 1

f) MECHANICAL PERMIT FEES\*

Refer to Exhibit 2

Commercial / Non-Residential / Multifamily
 Valuation and Refer to Exhibit 1

g) PLUMBING PERMIT FEES\*

Residential
 Refer to Exhibit 3

Commercial / Non-Residential / Multifamily
 Valuation and Refer to Exhibit 1

h) Stop Work Fee 100% of permit fee

## EXHIBIT 1 **BUILDING AND OTHER PERMIT FEES**

	TOTAL VALUATION <sup>1</sup>		FEE		
\$1.00 TO \$500.00		\$35.00	\$35.00		
\$501.00 TO \$2,000.00		\$35.00 for the fir	rst \$500.00 plus \$3.00 for each additional \$100.00, or		
		fraction thereof,	to and including \$2,000.00		
\$2,001.00 to \$40,000		\$80.00 for the fir	\$80.00 for the first \$2,000.00 plus \$11.00 for each additional \$1,000.00,		
		or fraction there	or fraction thereof, to and including \$40,000		
\$40	0,001.00 to \$100,000.00		first \$40,000; plus \$9.00 for each additional \$1,000.00,		
			of, to and including \$100,000.00		
\$10	00,001.00 to \$500,000.00		e first \$100,000.00 plus \$7.00 for each additional		
			ction thereof, to and including \$500,000.00		
\$50	00,001.00 to \$1,000,000.00		first \$500,000.00 plus \$5.00 for each additional		
			ction thereof, to and including \$1,000,000.00		
\$1,	.000,001.00 to 5,000,000.00		e first \$1,000,000.00 plus \$3.00 for each additional		
			ction thereof, to include \$5,000,000.00		
\$5,	.000,001.00 and over	\$18,338.00 for the first \$5,000,000.00; plus \$1.00 for each additional			
		\$1,000.00 or fraction thereof			
0+1	and to an artist of a second for a second				
	ner Inspections and fees:	h (::	Havely water and Data Table C. Missallandous Face		
1.	Inspections outside of normal busine	ss nours (minimum	Hourly rate per Rate Table C – Miscellaneous Fees		
2	charge – two hours) Re-inspection fees assessed under pr	avisions of this	House, rate per Date Table C. Missellaneous Foos		
2.	chapter shall be as follows (per inspe		Hourly rate per Rate Table C – Miscellaneous Fees		
3.	Inspections for which no fee is specifi	•	Hourly rate per Rate Table C – Miscellaneous Fees		
٦.	(minimum charge – one-half hour)	ically illulcated	riodity rate per Nate rable C - Miscellaneous rees		
4.	Additional plan review required by ch	nanges, additions or	Hourly rate per Rate Table C – Miscellaneous Fees		
	revisions to plans (minimum charge -	-	, po		
5.	For use of outside consultants for pla	•			
	inspections, or both				
6. Manufactured Home Setup Fee		Foundation Bid Price valuation used in Exhibit			
7. Moved Building Permit Fee (not includi		ding other	\$100.00		
_	required permits)				
8.	Demolition permit Fee: 3 cents per s minimum charge of	quare foot, with a	\$100.00		
9.	Energy Code Plan Review Surcharge f	or New Single	\$50.00		
	e ., e . i				

**Family Residences** 

2023 Rates & Fees 7 | Page

Valuation includes fair market value of labor and materials.
 Actual costs include administrative and overhead costs.

## EXHIBIT 2

## MECHANICAL PERMIT FEES

Perm	it Issuance and Heaters	Fee
1.	For the issuance of each mechanical permit	\$25.00
2.	For issuing each supplemental permit for which the original permit has not expired, been canceled or finaled	\$7.25
Unit F	ee Schedule (Note: The following do not include permit-issuing fee)	
1.	Furnaces	
	For the installation or relocation of each forced-air or gravity-type furnace or burner, including ducts and vents attached to such appliance, up to and including 100,000 Btu/h (29.3 kW)	\$14.80
	For the installation or relocation of each forced-air or gravity-type furnace or burner, including ducts and vents attached to such appliance over 100,000 Btu/h (29.3 kW)	\$18.20
	For the installation or relocation of each floor furnace, including vent	\$14.80
	For the installation or relocation of each suspended heater, recessed wall heater or floor-	714.00
	mounted unit heater	\$14.80
2.	Appliance Vents	
	For the installation, relocation or replacement of each appliance vent installed and not included in an appliance permit	\$7.25
3.	Repairs or Additions	
	For the repair of, alteration of, or addition to each heating appliance, refrigeration unit, cooling unit, absorption unit, or each heating, cooling, absorption or evaporative cooling system, including installation of controls regulated by the Mechanical Code	\$13.70
4.	Boilers, Compressors and Absorption Systems	
	For the installation or relocation of each boiler or compressor to and including 3 horsepower (10.6 kW), or each absorption system to and including 100,000 Btu/h (29.3 kW) For the installation or relocation of each boiler or compressor over three horsepower (10.6 kW) to and including 15 horsepower (52.7 kW), or each absorption system over 100,000	\$14.70
	Btu/h (29.3 kW) to and including 500,000 Btu/h (146.6 kW)  For the installation or relocation of each boiler or compressor over 15 horsepower (52.7 kW) to and including 30 horsepower (105.5 kW), or each absorption system over 500,000	\$27.15
	Btu/h (146.6 kW) to and including 1,000,000 Btu/h (293.1 kW)  For the installation or relocation of each boiler or compressor over 30 horsepower (105.5 kW) to and including 50 horsepower (176 kW), or each absorption system over 1,000,000	\$37.20
	Btu/h (293.1 kW) to and including 1,750,000 Btu/h (512.9 kW)	\$55.45
	For the installation or relocation of each boiler or compressor over 50 horsepower (176 kW), or each absorption system over 1,750,000 Btu/h (512.9 kW)	\$92.65
5.	Air Handlers	
	For each air-handling unit to and including $10,000$ cubic feet per minute (cfm) ( $4719 L/s$ ), including ducts attached thereto	
	Note: This fee does not apply to an air-handling unit which is a portion of a factory-	
	assembled appliance, cooling unit, evaporative cooler or absorption unit for which a permit is required elsewhere in the Mechanical Code	\$10.65

	For each air-handling unit over 10,000 cfm (4719 :s)	\$18.10
6.	Evaporative Coolers	
	For each evaporative cooler other than portable type	\$10.65
7.	Ventilation and Exhaust	
	For each ventilation fan connected to a single duct	\$7.25
	For each ventilation system which is not a portion of any heating or air-conditioning system authorized by a permit  For the installation of each hood which is served by mechanical exhaust, including the ducts	\$10.65
	for such hood	\$10.65
8.	Incinerators	
	For the installation or relocation of each domestic-type incinerator	\$18.20
	For the installation or relocation of each commercial or industrial-type incinerator	\$14.50
9.	Miscellaneous	
	For each appliance or piece of equipment regulated by the Mechanical Code but not classed in other appliance categories, or for which no other fee is listed in the table For each gas piping system	\$10.65 \$10.00

## **Other Inspections and Fees**

Inspections outside of normal business hours, per hour (minimum charge – two hours

Re-inspection fees assessed under provisions of this chapter shall be as follows (per inspection):

Inspections for which no fee is specifically indicated, per hour (minimum charge – one-half hour)

Additions or revisions to plans or to plans for which an initial review has been completed (minimum charge – one-half hour)

Hourly rate per Rate Table C – Miscellaneous Fees

Hourly rate per Rate Table C – Miscellaneous Fees

Hourly rate per Rate Table C – Miscellaneous Fees

Hourly rate per Rate Table C – Miscellaneous Fees

Hourly rate per Rate Table C – Miscellaneous Fees

2023 Rates & Fees 9 | Page

# EXHIBIT 3 PLUMBING PERMIT FEES

D۵	rm	iŧ	Issi	ıan	6
-			1551	1411	

1.	For issuing each permit	\$25.00
2.	For issuing each supplemental permit	\$10.00
Unit F	ee Schedule (in addition to items 1 and 2 above)	·
1.	For each plumbing fixture on one trap or a set of fixtures on one tra	
2.	water, drainage piping and backflow protection therefore) For each building sewer and each trailer park sewer	\$7.00
3.	Rainwater systems – per drain (inside building)	\$15.00
4.	For each cesspool (where permitted)	\$7.00
5.	For each private sewage disposal system	\$25.00
6.	For each water heater and/or vent	\$40.00
7.	For each gas piping system	\$7.00
8.	For each industrial waste pretreatment interceptor including its tra	\$10.00 o and vent.
9.	except kitchen-type grease interceptors functioning as fixture traps For each installation, alteration or repair of water piping and/or wa	\$7.00
	equipment, each	\$7.00
10.	For each repair or alteration of drainage or vent piping, each fixture	\$7.00
11.	For each lawn sprinkler system on any one meter including backflow	•
12.	devices therefore For atmospheric-type vacuum breakers not included in item 12:	\$7.00
	1 to 5	\$5.00
	Over 5, each	\$1.00
13.	For each backflow protective device other than atmospheric type vebreakers:	acuum
	2 inch (51 mm) diameter and smaller	\$7.00
4.4	Over 2 inch (51 mm) diameter	\$15.00
14.	For each graywater system	\$40.00
15.	For initial installation and testing for a reclaimed water system	\$30.00 <sup>1</sup>
16.	For each annual cross-connection testing of a reclaimed water systematical test (	\$30.00 <sup>1</sup>
17.	For each medical gas piping system serving one to five inlet(s)/outle specific gas	et(s) for a \$50.00
18.	For each additional medical gas inlet(s)/outlet(s)	\$5.00
Other	Inspections and Fees	<b>\$3.00</b>
1.	Inspections outside of normal business hours	Hourly rate per Rate Table C – Miscellaneous Fees
2.	Re-inspection fee	Hourly rate per Rate Table C – Miscellaneous Fees
3.	Inspections for which no fee is specifically indicated	Hourly rate per Rate Table C – Miscellaneous Fees
4.	Additional plan review required by changes, additions or revisions to approved plans (minimum charge – one-half hour)	Hourly rate per Rate Table C – Miscellaneous Fees

# EXHIBIT 4 GRADING PLAN REVIEW FEES

50 cubic yards (38.2 m³) or less	No fee
51 to 100 cubic yards (40 m³ to 76.5 m³)	\$23.50
101 to 1,000 cubic yards (77.2 m³ to 764.6 m³)	\$37.00
1,001 to 10,000 cubic yards (765.3 m³ to 7645.5 m³)	\$49.25
10,001 100,000 cubic yards (7646.3 m³ to 76,455 m³)	\$49.25 for the first 10,000 cubic yards (7645.5 m³), plus \$24.50 for each additional 10,000 cubic yards (7645.5 m³) or fraction thereof
100,001 to 200,000 cubic yards (76,456 m³ to 152,911 m³)	\$269.75 for the first 100,000 cubic yards (76,455 m³), plus \$13.25 for each additional 10,000 cubic yards (7645.5 m³) or fraction thereof
200,001 cubic yards (152,912 m³) or more	\$402.25 for the first 200,000 cubic yards (152,911 m³), plus \$7.25 for each additional 10,000 cubic yards (7645.5 m³) or fraction thereof
Other Fees:	•

Additional plan review required by changes, additions or revisions to approved plans (minimum charge – one-half hour)

Hourly rate per Rate Table C – Miscellaneous Fees

## GRADING PERMIT FEES<sup>1</sup>

50 cubic yards (38.2 m³) or less	\$23.50
51 to 100 cubic yards (40 m³ to 76.5 m³)	\$37.00
101 to 1,000 cubic yards (77.2 m³ to 764.6 m³)	\$37.00 for the first 100 cubic yards (76.5 m³) plus \$17.50 for each additional 100 cubic yards (76.5 m³) or fraction thereof
1,001 to 10,000 cubic yards (765.3 m <sup>3</sup> to 7645.5 m <sup>3</sup> )	\$194.50 for the first 1,000 cubic yards (764.6 m³), plus \$14.50 for each additional 1,000 cubic yards (764.6 m³) or fraction thereof
10,001 to 100,000 cubic yards (7646.3 m <sup>3</sup> to 76,455 m <sup>3</sup> )	\$325.00 for the first 10,000 cubic yards (7645.5 m³), plus \$66.00 for each additional 10,000 cubic yards (7645.5 m³) or fraction thereof
100,001 cubic yards (76,456 m³) or more	\$919.00 for the first 100,000 cubic yards (76,455 m³), plus \$36.50 for each additional 10,000 cubic yards (7645.5 m³) or fraction thereof
Other territories of Francisco	

## Other Inspections and Fees:

1.	Inspections outside of normal business hours	
	(minimum charge – two hours)	Hourly rate per Rate Table C – Miscellaneous Fees
2.	Re-inspection fees assessed under provisions	
	of this chapter shall be as follows (per	
	inspection):	Hourly rate per Rate Table C – Miscellaneous Fees
3.	Inspections for which no fee is specifically	
	indicated (minimum charge – one-half hour)	Hourly rate per Rate Table C – Miscellaneous Fees

<sup>1</sup>The fee for a grading permit authorizing additional work to that under a valid permit shall be the difference between the fee paid for the original permit and the fee shown for the entire project.

2023 Rates & Fees 11 | Page

## TABLE D DEPARTMENT OF FINANCIAL SERVICES

1. CHECK HANDLING FEE

\$40.00

## TABLE E FIRE DEPARTMENT

a) BMC 9.48 Fireworks Stands / Displays

•	. , ,	
b)	BMC 9.48.020(9) Cash Bond	
	<ul> <li>Fireworks Stand Clean-Up (refundable)</li> </ul>	\$50/stand/year
	<ul> <li>Citywide Fireworks Clean-up Fee (non-refundable)</li> </ul>	\$50/stand/year

\$100/stand/vear

c) BMC 18.06

Ambulance Services \$75.00/vehicle
 Ambulance Inspections \$75.00/vehicle

## 2. AMBULANCE TRANSPORT FEE

a) ALS—1	\$ <del>791.00</del> 953.00
b) ALS – 2	\$ <del>884.00</del> 1082.00
c) BLSE	\$ <del>620.00</del> 758.00
d) Mileage	\$ <del>16.80</del> 18.00/mile

## e) Itemized EMS Fees (one charge per transport)

<del>ECG</del>	<del>\$70.00</del>
	\$50.00
<del>- 02</del>	\$50.00
- SPO2	\$15.00
- CSPINE	\$40.00
End Tidal CO2	<del>\$30.00</del>
<del>- C-PAP</del>	\$175.00

# 3. EMS SERVICE CALL TO ASSISTED LIVING, LONG TERM CARE AND ADULT CARE FACILITIES \$100\$500 After first response per quarter

4. RE-INSPECTION FEE \$73.00

## 5. HAZARD MATERIALS RESPONSE

a)	Rice Hull Ash	Actual Cost per Bag
b)	Absorbent Pads	Actual Cost per Bag

## 6. STAND-BY-TIME

a)	Fire Engine w/Crew of 2	\$155.00 <sup>1</sup> + \$150.00 = \$305.00/hour
b)	Fire Engine w/Crew of 3	\$155.00 <sup>1</sup> + \$225.00 = \$380.00/hour
c)	Fire Engine w/Crew of 4	\$155.00 <sup>1</sup> + \$300.00 = \$455.00/hour

## 7. ACTIVE FIREFIGHTING

a) Fire Engine	Washington Fire Chiefs Published Rate <sup>1</sup>
b) Aerial Ladder	Washington Fire Chiefs Published Rate <sup>1</sup>

<sup>&</sup>lt;sup>1</sup>Washington Fire Chiefs Association Wage & Equipment Rates for the Washington State Fire Service

2023 Rates & Fees 13 | Page

8. FIRE WATCH \$75.00\\$100/hour

9. AFTER HOURS INSPECTION \$75.00\\$100/hour - 2 hour Minimum

10. RUSH PLAN REVIEW \$500.00\\$100/hour - 2 hour

Minimum plus Standard Fees

11. OPERATIONAL PERMIT \$100.00

12. FIRE SAFETY OFFICERS \$75.00\\$100/hour - 2 hour minimum

13. FALSE FIRE ALARM \$200.00

# TABLE F GOLD MOUNTAIN GOLF COURSE

1.	CASCADE COURSE (prices do not include sales tax)	
	a) Friday 18 Holes	<del>\$46.00</del> \$52.00
	b) Weekday 18 Holes (Mon-Thurs)	<del>\$42.00</del> \$48.00
	c) Weekend/Holiday 18 Holes (Note: 1)	<del>\$55.00</del> <u>\$58.00</u>
	d) Weekday 9 Holes (Mon-Thurs)	<del>\$30.00</del> \$34.00
	e) Weekend/Holiday 9 Holes	<del>\$32.00</del> \$34.00
	f) Continuation Fee	\$32.00
	g) Twilight Weekday (Mon-Thurs)	\$30.00
	h) Twilight Weekend/Holiday	<del>\$32.00</del> \$34.00
	i) League Rate (Not Sat, Sun or Holiday)	\$26.00
	j) Junior 18 Holes (Mon-Thurs)	\$18.00
	k) Junior Twilight Weekend/Holiday	\$18.00
	I) 36 Hole Special (Mon-Thurs)	\$95.00
	m) 36 Hole Special (Fri-Sun)	\$110.00
	n) Senior Punch Card (Not Sat, Sun or Holiday) (Note: 2)	\$280.00
	o) Regular 10 Round Punch Card	\$320.00
	p) Junior 10 Round Punch Card	\$130.00
	q) Low Income Sr. Punch Card (Not Sat, Sun or Holiday) (Note: 2)	\$130.00
	r) Daily Private Cart	<del>\$20.00</del> \$22.00
	s) Shotgun Tournament (Not To Exceed 18 Hole Green Fee)	\$85.00
2.	OLYMPIC COURSE (prices do not include sales tax)	
	a) Friday 18 Holes	<del>\$75.00</del> \$81.00
	b) Weekday 18 Holes (Mon-Thurs)	<del>\$62.00</del> \$72.00
	c) Weekend/Holiday 18 Holes (Note: 1)	<del>\$85.00</del> \$90.00
	d) Weekday 9 Holes (Mon-Thurs)	<del>\$36.00</del> \$38.00
	e) Weekend/Holiday 9 Holes	<del>\$46.00</del> \$48.00
	f) Continuation Fee	\$35.00
	g) Twilight Weekday (Mon-Thurs)	<del>\$36.00</del> \$37.00
	h) Twilight Weekend/Holiday	<del>\$46.00</del> \$48.00
	i) League Rate (Not Sat, Sun or Holiday)	\$26.00
	j) Junior 18 Holes (Mon-Thurs)	\$28.00
	k) Junior Twilight Weekend/Holiday	\$28.00
	l) 36 Hole Special (Mon-Thurs)	\$95.00
	m) 36 Hole Special (Fri-Sun)	\$110.00
	n) Shotgun Tournament (Not To Exceed 18 Hole Green Fee)	\$120.00
	o) Olympic Punch <u>C</u> eard <u>P</u> plus	<del>\$30.00</del> <u>\$32.00</u>
	p) Annual Pass Single	<del>\$2,600.00</del> <u>\$2,700.00</u>
	q) Annual Pass Couple	\$ <del>3,800.00</del> \$3,900.00
	r) Annual Pass Family	\$4,400.00
	s) Annual Pass Junior (Mon-Thurs)	\$700.00

Saturday, Sunday or Holiday (May-September Not to Exceed Rate) May be used for twilight any day of the week including holidays.

2023 Rates & Fees 15 | Page

<sup>&</sup>lt;sup>2.</sup> Ages 62 & up with household income < \$18,000.

# **TABLE G IVY GREEN CEMETERY**

1.	GRAVE SITES	
	a) Adult	\$1,552.00\$1,600.00
	b) Infant (Not in Infant Sections)	\$1,552.00\$1,600.00
	c) Infant Section	<del>\$388.00</del> \$400.00
	d) Veteran	<del>\$902.00</del> \$930.00
	e) Perpetual Care (collected at time of site sale)	10% of site fee
2.	LINERS (Subject to sales tax)	
	a) Casket Liner	<del>\$1,030.00</del> <u>\$1,060.00</u>
	b) Cremation Liner	<del>\$252.00</del> \$255.00
	c) Infant Liner	<del>\$420.00</del> \$430.00
	d) Oversized Liner	<del>\$1,380.00</del> <u>\$1,400.00</u>
3.	OPENING AND CLOSING	
	a) Casket	<del>\$905.00</del> \$930.00
	b) Cremation	<del>\$324.50</del> \$350.00
	c) Infant	<del>\$634.50</del> \$650.00
	d) Veteran	\$ <del>543.00</del> \$560.00
4.	DISINTERNMENT	
	a) Adult	\$ <del>1,940.00</del> \$2,000.00
	b) Infant	\$ <del>1,940.00</del> \$2,000.00
	c) Urn	\$311.00 <u>\$330.00</u>
	d) Removal (only)	\$ <del>1,282.00</del> \$1,320.00
5.	MARKER SETTING FEES	
	a) Setting Fee	<del>\$400.00</del> <u>\$410.00</u>
6.	GRAVE SIDE SERVICES	
	a) Chairs & Awning	<del>\$450.00</del> <u>\$460.00</u>
7.	MARKERS (Subject to sales tax)	
-		

Value based on size and type of marker

a) Markers

## **TABLE H KITSAP CONFERENCE CENTER**

All Rates are Minimum Rates

1. ROOM RENTAL (in conjunction with food minimums) 1

a) Puget Sound Ballroom- per section (4 sections)	\$ <del>500.00</del> 1200.00
b) Oyster Bay Room	\$ <del>250.00</del> <u>500.00</u>
c)Marina Vista 1 & 2 – per section	\$ <del>200.00</del> 600.00
d) Marina Vista 3	\$ <del>500.00</del> 800.00
e) Glacier Cove 1 & 2 – per section	\$ <del>200.00</del> 600.00
f) Fountain Room	\$ <del>850.00</del> 2000.00

- 2. RECURRING ROOM RENTAL (at least 35 events per year)
  - a) Room fee waived with food purchase for at least 60 people.

2023 Rates & Fees 17 | Page

<sup>&</sup>lt;sup>1</sup>- 501(c)3 Organizations receive 50% off Room Rental rate with purchase of an Event Package.

# TABLE I MUNICIPAL COURT

1	. EX PARTE FILING FEE	\$20.00
2	. HEARING EXAMINER APPEAL	\$73.00
3	<ul> <li>TRAFFIC PENALTIES</li> <li>a) Inattention to Driving</li> <li>b) Automated Traffic Safety Camera Violations</li> </ul>	\$139.00 \$139.00
4	. INSURANCE DISMISSAL ADMINISTRATIVE FEE	\$25.00
5	. CERTIFIED DOCUMENT FEE (per document)	\$5.00
6	. COPY FEE (per page)	\$0.50
7	. COPY FEE (made to CD or other electronic device)	\$20.00
8	. COPY OF ELECTRONIC RECORDING OF COURT PROCEEDING (per CD)	\$10.00
9	. APPEAL PREPARATION FEE	\$40.00
1	0. NON-SUFFICIENT FUNDS FEE (NSF Fee)	\$40.00

# TABLE J PARKING

1.	PARKING FEES*  a) On-Street Locations  - 3 hours  - 10 hours  b) Off-Street Location  - 3 hours	\$20.00 \$30.00 \$20.00
	<ul><li>10 hours</li></ul>	\$30.00
	c) Parking Garage Monthly Permit	\$200.00/month
	d) Administrative Immobilization Fee (i.e. boot)	\$100.00/boot
2.	RESIDENTIAL PARKING PERMITS*	
	a) Residential Parking Permits	
	<ul> <li>First Two Permits</li> </ul>	NO COST
	<ul> <li>Each additional permit issued not-to-exceed four permits per unit</li> </ul>	\$100.00
	b) Petition for Creation of Residential Restricted Parking Zone	\$100.00
	c) Replacement of parking permit	\$10.00/permit
	d) Visitor Parking Permits	NO COST
	e) Service/Landlord Permits	NO COST
3.	PARKING PENALTIES	
	a) Overtime or Reparking	
	<ul> <li>1st Violation in 180 Days</li> </ul>	\$20.00
	<ul> <li>2nd Violation in 180 Days</li> </ul>	\$60.00
	<ul> <li>3rd or More Violation in 180 Days</li> </ul>	\$180.00
	b) Non-Payment in Collection Devices	
	<ul> <li>1<sup>st</sup> Violation in 180 days</li> </ul>	\$20.00
	<ul> <li>2<sup>nd</sup> Violation in 180 days</li> </ul>	\$60.00
	<ul> <li>3<sup>rd</sup> Violation in 180 days</li> </ul>	\$180.00
	c) Loading Zones	\$25.00
	d) No Parking	
	<ul> <li>1<sup>st</sup> Violation in 180 days</li> </ul>	\$30.00
	<ul> <li>2<sup>nd</sup> Violation in 180 days</li> </ul>	\$60.00
	<ul> <li>3<sup>rd</sup> Violation in 180 days</li> </ul>	\$180.00
	e) Wrong Way	\$35.00
	f) Parked on Sidewalk	\$30.00
	g) Fire Hydrant	\$35.00
	h) 12" From Curb	\$30.00
	i) Physically Disabled (Public and Private)	\$450.00
	j) Counterfeiting or User of Counterfeit Permits,	
	<ul> <li>Tokens or Script</li> </ul>	\$500.00
	<ul> <li>Unauthorized Use of Permits</li> </ul>	\$250.00
	k) Blocked Driveway	\$35.00
	l) Expired Tabs	\$45.00
	m) 30 Foot to Stop Sign	\$30.00

2023 Rates & Fees 19 | P a g e

n) Double Parked	\$35.00
o) No Stopping/No Standing	\$30.00
p) Failure to Respond – Additional Penalty	\$25.00
q) All parking infractions set forth in Chapter 10.10 BMC not iden	tified above \$30.00

<sup>\*</sup>Rates are not-to-exceed rates. These rates shall apply unless reduced by the Department of Financial Services for a specific site or use.

#### TABLE K PARKS AND RECREATION DEPARTMENT

Non-Resident Fee – Base Fee plus 25% All Rates Listed Are "Not To Exceed" Fees

#### 9. FACILITY USE RENTAL RATES

• Facility use policies apply.

(i) Lounge

- Appropriate taxes are included in rates unless otherwise noted.
- Regular Groups (10 or more meetings a year, reserved in advance) may receive up to a 20% discount on Facility and Park Rental Fees.

#### a) SHERIDAN PARK COMMUNITY CENTER – ROOM RENTAL RATES

(Group A) NON-COMMERCIAL – Rental Rates
 Recreation and/or educational purposes only.
 Per hour, two (2) hour minimum

•	Daytime	(Monday –	Friday:	8:30 AN	И to 5:00 F	M'
---	---------	-----------	---------	---------	-------------	----

(i) Lounge	\$14.00
(ii) Room A, B/C, Conference Room	\$12.00
(iii) Gym	\$ <del>32.00</del> \$33.00

## Evenings (Monday – Thursday: 5:00 PM to 10:00 PM)

(1) = 30	+
(ii) Room A, B, Conference Room	\$24.00
(iii) Gym	<del>\$43.00</del> \$44.00
(iv) Room Package (Lounge & Gym)	<del>\$70.00</del> \$72.00
(v) Entire building – Up to eight (8) hours*	<del>\$800.00</del> <u>\$820.00</u>

\$30.00

426 00

## Friday Evening (5:00 PM to 10:00 PM) & Saturday and Sunday

(i) Lounge	\$36.00
(ii) Room A, B, Conference Room	\$28.00
(iii) Gym	<del>\$50.00</del> \$52.00
(iv) Room Package (Lounge & Gym)	<del>\$82.00</del> \$84.00
(v) Entire building – Up to eight (8) hours*	<del>\$825.00</del> <u>\$850.00</u>

#### (Group B) COMMERCIAL – Rental Rates

Per hour, two (2) hour minimum

, , ,	
Lounge	\$54.00
Room A, B, Conference Room	\$42.00
Gym	<del>\$75.00</del> \$78.00
Room Package (Lounge & Gym)	<del>\$123.00</del> \$126.00
Entire Building - Up to eight (8) hours*	<del>\$1,237.00</del> \$1,275.00
	Lounge Room A, B, Conference Room Gym Room Package (Lounge & Gym) Entire Building - Up to eight (8) hours*

<sup>\*</sup>Entire building rental for events with 250 or more participants requires additional staffing fee at \$19.00\$20.00 per hour.

2023 Rates & Fees 21 | Page

#### b) BREMERTON SR. CITIZENS CENTER - ROOM RENTAL RATES

#### (Group A) NON-COMMERCIAL - Rental Rates

• Per hour, two (2) hour minimum

Cardroom/Meeting Room	<del>\$25.00</del>
Main Room	\$49.00
• Kitchen	\$25.00
Additional staffing per hour	\$19.00
Entire Facility up to eight (8) hours	<del>\$546.00</del>

## (Group B) COMMERCIAL – Rental Rates

• Per hour, (two ) 2 hour minimum

Cardroom/Meeting Room	\$37.50
Main Room	<del>\$73.50</del>
• Kitchen	\$37.50
Additional staffing per hour	\$19.00
Entire Facility – Up to eight (8) hours	\$819.00

#### c)b) PARK SHELTERS - RESERVATION FEES

Four (4) hour sessions per reservation unless otherwise noted.

Bremerton residents may reserve park shelters beginning January 1st for the upcoming year. Non-resident reservations will be accepted beginning February 1st.

## (Group A) NON-COMMERCIAL – Rental Rates

Bachmann, Bataan, Lent Landing, Matan, NAD (Upper) Shelters and Gazebos

		<del>\$32.00</del> \$33.00
•	Blueberry Shelter	<del>\$55.00</del> \$57.00
•	Evergreen Shelter 1	<del>\$87.00</del> \$90.00
•	Evergreen Shelter 2 or 3	<del>\$43.00</del> \$44.00
•	Evergreen Shelter 4 (not reservable, first come first served)	NO CHARGE
•	Evergreen Shelter 5 or 6	<del>\$47.00</del> \$48.00
•	Evergreen Amphitheatre with power	\$200.00
•	Kiwanis Park Shelter	<del>\$45.00</del> \$46.00
•	Lions Park Shelter 1	<del>\$60.00</del> \$62.00
•	Lions Park Shelter 2	<del>\$45.00</del> \$46.00
•	Manette Park Shelter	<del>\$45.00</del> \$46.00
•	Warren Avenue Playfield Shelter	<del>\$45.00</del> \$46.00
•	Reserve portion of a park not having a shelter.	<del>\$32.00</del> <u>\$33.00</u>

## (Group B) COMMERCIAL – Rental Rates

• Bachmann, Bataan, Lent Landing, Matan, NAD (Upper) Shelters and Gazebos

		<del>\$48.00</del> \$49.50
•	Blueberry Shelter	<del>\$82.50</del> \$85.50
•	Evergreen Shelter 1	<del>\$130.50</del> \$135.00
•	Evergreen Shelter 2 or 3	<del>\$64.50</del> \$66.00
•	Evergreen Shelter 4 (not reservable)	NO CHARGE
•	Evergreen Shelter 5 or 6	<del>\$70.50</del> \$72.50
•	Evergreen Amphitheatre with power	\$300.00

Kiwanis Park Shelter	<del>\$67.50</del> \$70.00
<ul> <li>Lions Park Shelter 1</li> </ul>	<del>\$90.00</del> \$93.00
<ul> <li>Lions Park Shelter 2</li> </ul>	<del>\$67.50</del> \$69.50
Manette Park Shelter	<del>\$67.50</del> \$69.50
Warren Avenue Playfield Shelter	<del>\$67.50</del> \$69.50
<ul> <li>Reserve portion of a park not having a shelter.</li> </ul>	<del>\$48.00</del> \$49.50
	φ .ο.οο <u>φ .ο.οο</u>
(+)c) SPECIAL EVENTS, CELEBRATIONS, WEDDINGS	
(Group A) NON-COMMERCIAL – Rental Rates	
<ul> <li>Harborside Fountain Park (Waterfront plaza only, per four (4) hour session</li> </ul>	n <del>\$45.00</del> \$50.00
<ul> <li>Louis Mentor Boardwalk</li> </ul>	<del>\$545.00</del> \$560.00
<ul> <li>Stage (20' x 24') –Available Memorial Day-Labor Day (per day)</li> </ul>	\$250.00
, , , , , , , , , , , , , , , , , , ,	,
(Group B) COMMERCIAL – Rental Rates	
<ul> <li>Harborside Fountain Park (Waterfront plaza only, per four (4) hour session</li> </ul>	n <del>\$67.50</del> \$75.00
<ul><li>Louis Mentor Boardwalk</li></ul>	\$ <del>817.50</del> \$840.00
<ul> <li>Stage (20'x24') – Available Memorial Day-Labor Day (per day)</li> </ul>	\$367.50\$375.00
	φοστισο <u>φοσσισο</u>
e)d) ATHLETIC FIELD – RESERVATIONS	
Per hour unless noted	
<ul><li>(Group A) NON-COMMERCIAL</li></ul>	
Youth Use	<del>\$18.50</del> \$19.00
Adult Use	<del>\$34.00</del> \$35.00
Addit osc	φο που <u>φοσίου</u>
<ul><li>(Group B) COMMERCIAL</li></ul>	<del>\$61.00</del> \$62.00
Game Fees	<u></u>
(i) Baseball/Softball	<del>\$42.00</del> \$43.00
(ii) Soccer	<del>\$64.00</del> \$66.00
(iii) Sand Volleyball	\$31.50
(m) can a construction	7
e) OUTDOOR COURT – RESERVATION	
Per hour unless noted	
- (Group A) NON-COMMERCIAL – Rental	
Basketball Court (Per Half Court)	\$5.00
Pickleball Court	\$5.00
Tennis Court	\$10.00
- (Group B) COMMERCIAL – Rental	
Basketball Court (Per Half Court)	\$7.50
Pickleball Court	\$7.50
Tennis Court	\$20.00
. 511110 55411	<u>+-0.00</u>
f) LIONS TENNIS COURT LIGHTS	
1 token (1 hour)	\$3.00
6 tokens (6 hours)	\$14.50
	<del></del>

2023 Rates & Fees 23 | Page

# #)g) BLUEBERRY PARK – P-PATCH ANNUAL RATE

Non-commercial gardening only.

_	Raised Beds	\$15.00
_	10' x 20' Beds	\$55.00
_	16' x 30' Beds	\$80.00

## g) LIONS TENNIS COURT LIGHTS

1 tokon (1 hour)	¢2 00
I token (I noar)	75.00
- 6 tokens (6 hours)	\$14.50
o tokens (o nours)	717.50

#### 2. PROGRAM FEES & CHARGES

a) NEW PROGRAMS

See Section 3, subsection (a)

# b) ATHLETIC PROGRAM FEES

VOLLEYBALL

•	League Play (per team, per game)	<del>\$31.00</del> \$32.00
•	Open Gym (Oct. – June) per person	\$5.00
•	Sand Volleyball	<del>\$31.00</del> \$32.00

#### BASKETBALL

•	Men's League Play (per team, per game)	<del>\$67.00</del> \$74.00
•	Boy's League Play (per team, per game)	<del>\$42.00</del> \$44.00
•	Boy's League (Individual Registration - per individual)	<del>\$52.00</del> \$54.00

## - PICKLEBALL (Indoor Program)

•	Drop In	\$4.00
•	10-Visit Punchcard	\$32.00

#### SOFTBALL

•	Adult League Play (per team, per game)	<del>\$50.40</del> \$51.40
•	Adult League – Players fee (per player, per game)	<del>\$2.20</del> \$2.27

## TOURNAMENTS (BASEBALL/SOFTBALL AND SOCCER)

### **INVITATIONAL TOURNAMENTS**

c)	Lions – One Day	<del>\$463.00</del> <u>\$486.00</u>
d)	Lions – Two Day	<del>\$739.00</del> <u>\$776.00</u>
e)	Lions – Three Day	<del>\$983.00</del> \$1,032.00
f)	Pendergast – One Day	<del>\$609.00</del> \$640.00
g)	Pendergast – Two Day	\$ <del>952.00</del> \$1,000.00
h)	Pendergast – Three Day	\$1,155.00\$1,213.00

#### STATE TOURNAMENTS\*

i)	Lions – One Day
j)	Lions – Two Day
k)	Lions – Three Day
l)	Pendergast – One Day
m)	Pendergast – Two Day
n)	Pendergast – Three Day

#### 3. SENIOR CITIZEN CENTER AND RECREATION DIVISION PROGRAMS

- a) PROGRAM FEE FORMULAS. Except for the Sr. Citizens Trip program, participant fees for activities (programs, classes, events, etc.) promoted by the Sr. Citizen Center and the Recreation Division are established by the following formulas:
  - Activities when the instructor is on City payroll.
    - \*Based on "Not-to-Exceed" rates

[(Total class hours including preparation) x (Instructor's hourly wage) x (1.5 Administration factor)] divided by (minimum # of students per activity)] + (the cost of group supplies divided by minimum # of students) + Cost of individual class supplies, if applicable = Student class fee for City of Bremerton Resident

- Activities taught by contracted instruction.
  - \*Based on "Not-to-Exceed" rates

[(Price per student required by the Instructor less class supply fees) x (1.5 Administration factor)] + Class supply fees = Student class fee for City of Bremerton Resident.

- Non-Resident Fees for Recreational Programs.
   For recreation classes, programs, and rentals ranging from:
  - \$5.00 to \$25.00 add on 25%
  - \$25.01 to \$50.00 add a flat \$6.25
  - \$50.01 to \$100.00 add a flat \$12.50
  - \$100.01 to \$200.00 add a flat \$25.00
  - \$200.01 to \$400.00add a flat \$50.00
  - \$400.01 to \$750.00 add a flat \$100.00
  - \$750.01 to \$1,000.00 add a flat \$150.00
  - \$1,000.00 + add a flat \$200.00
- b) SENIOR CENTER ACTIVITIES (AGE 55+)

**Couples Membership** is for two people, at least one needs to be 55 or better, who reside at the same address.

**Associate Memberships** are for those individuals not yet 55 but still would like to participate in the programs, trips and classes offered at the Center.

2023 Rates & Fees 25 | Page

<sup>\$645.00\$677.00</sup> \$962.00\$1,010.00 \$1,119.00\$1,175.00 \$838.00\$880.00 \$1,119.00\$1,175.00 \$1,327.00\$1,393.00

<sup>\*</sup>Regional and National Tournaments cost to be negotiated depending on field preparation requirements.

_	Senior Citizen – City Resident annual membership	\$20.00
_	Senior Citizen – Non-Resident annual membership	\$35.00
_	Senior Center – City Resident Couples annual membership	\$32.00
_	Senior Center – Non-Resident Couples annual membership	\$52.00
_	Senior Center – City Resident Associate annual membership	\$32.00
_	Senior Center – Non-Resident Associate annual membership	\$52.00
_	Senior Center - Daily Dron-In Fee (Non-Class Activities ner nerson	ner day/\$4.00

# c) SENIOR CENTER TRIPS

Cost plus 25%

#### TABLE L POLICE DEPARTMENT

1.	TRAFFIC ACCIDENT REPORTS	\$10.00
2.	FINGERPRINTS – 1st Card	\$10.00
	a) Each Additional Card	\$10.00
3.	CRIMINAL HISTORY CHECK	\$10.00
4.	ALARM COMPLIANCE FEE	
	a) 1st False Alarm in any 1 Quarter	\$60.00
	b) 2nd False Alarm in the same Quarter	\$80.00
	c) 3rd False Alarm in the same Quarter or Subsequent Alarms in a Calendar Quarter	arter
		\$160.00
5.	SERVICE FEE FOR ANTI-HARASSMENT ORDER	\$50.00
6.	SERVICE OF ARREST WARRANTS AND SUBPOENAS	
	a) Arrest Warrant	\$15.00 plus mileage
	b) Subpoena	\$6.00 plus mileage
	c) Preparation of return of service	\$5.00

Mileage (for each mile actually and necessarily traveled by a member of the Police Department in going to or returning from any place of service, or attempted service) current business mileage rate allowed by the Internal Revenue Service.

#### 7. TAXICABS

	a)	Taxicab Business Certificate	\$30.00/year
	b)	Taxicab Driver's Certificate	\$30.00/year
	c)	Vehicle Decal	\$10.00/vehicle/year
	d)	Annual Renewal	\$30.00
	e)	Certificate Changes	\$10.00
	f)	Finger prints	\$10.00
	g)	WSP Background Check (effective 1/1/2019)	\$51.25
		WSP Background Check (effective 7/1/2019)	\$71.25
8.	СО	NCEALED WEAPONS PERMITS (Rates set by State subject to change)	
	a)	New Permit (effective 1/1/2019)	\$49.25
	b)	Renewal Permit	\$32.00
	c)	Late Permit	\$42.00
	d)	Replacement	\$10.00
	e)	Firearm Dealer License	\$125.00

## 9. BODY WORN CAMERA RECORDINGS\* per RCW 42.56.240(14)

\$60.00 per hour of video

2023 Rates & Fees 27 | Page

<sup>\*</sup>Research and Redaction Processing – Processing requires full playback of each video by the processing technician before redaction begins to verify the involvement of each party in the footage and ensure the footage is redacted in accordance with Washington state law. Please keep this in mind when requesting footage from multiple BWCs or for footage for long timeframes.

# **TABLE M PUBLIC RECORD FEES**

1.	Copy or Print - Maximum size is 11x17 (No fee for first 50 pages)	\$0.15/page				
2.	Scan – Maximum size is 11x17 (No fee for first 50 pages)	\$0.10/page				
3.	Electronic Files or Attachments uploaded to email, cloud-based data storage ser	vice or other means of				
	electronic delivery	\$0.05/4 files				
4.	Transmission of Public Records in an Electronic Format	\$0.10/GB				
5.	Customized service charge for requests requiring the use of information technology	logy expertise per RCW				
	42.56.120(3)	Actual Costs				
6.	CD/DVD	\$2.00				
7.	Digital Storage Media or Device	Actual Cost				
8.	Postage or Delivery Charges	Actual Costs				
9.	Certified copies of public records. The maximum size for photocopies is 11x17	\$5.00 per document				
10.	Oversized Plans, Aerial Photos, Drawings, and Maps (Black and White)	\$8.00/page or				
	Actual Costs when performe	ed by a Vendor				
11.	Color GIS Plotted Maps	\$5.00/sq. ft.				
12.	Other Documents:					
	a) Medical Records	\$19.00				
	b) Fire Incident/Investigation Reports	\$8.00				
	c) Budget					
	<ul><li>(Hard Copy)</li></ul>	\$70.00				
	<ul><li>(Electronic Version)</li></ul>	\$10.00				
	d) Annual Report					
	<ul><li>(Hard Copy)</li></ul>	\$35.00				
	<ul><li>(Electronic Version)</li></ul>	\$10.00				

In addition to the above fees, each department may establish fees for records that do not fall into one of the above categories. Each department and the City Clerk shall have the department's fee schedule available for inspection upon request.

# TABLE N PUBLIC WORKS AND UTILITIES DEPARTMENT

9. BLOCK PARTY STREET CLOSURE

1.	RIGHT-OF WAY USE PERMITS FEES  a) Type A (Short Term Use) Regular (Misc. Constr  — Dumpster – Individual personal use  — Dumpster – Commercial/Construction	vuction) \$345.00 NO CHARGE \$345.00
	<ul> <li>b) Type B (Disturbance of ROW)         <ul> <li>Sidewalk Repairs (2 inspections)</li> <li>Driveway, Transverse Street Patch and Sponsor</li> <li>Frontage Improvements (curb, gutter, side and Utility Installation</li> <li>New Street</li> <li>Water &amp; Sewer Mains &amp; Laterals (ROW Performance)</li> <li>Additional Inspection</li> </ul> </li> </ul>	walk, illumination, etc.); Longitudinal Street Patch; \$4.32/ft with a \$260.00 minimum \$7.34/ft with a \$880.00 minimum
	c) Type C (Long Term Use)  - Application and Processing  - Annual Renewal	\$345.00 \$ <del>86.00</del> \$80.00
	d) Type D Regular (Franchised Utility Routine Ma	,
	e) Plan Reviews	\$0.27/foot of improvement with \$173.00 minimum
2.	ADDITIONAL WORK	\$86.00/hour + Equipment Charges
3.	RIGHT-OF-WAY VACATION	\$1,900.00
4.	BMC 10.24 HOUSEMOVING/OVERSIZE LOADS	\$690.00+\$75.00/mile to .10 of a mile
5.	BANNER FEE INSTALL/REMOVAL	\$212.00
6.	SIGN CREATION	\$COST
7.	TRAFFIC CONTROL	\$86.00/hour + Equipment Charges
8.	TRAFFIC CONTROL DEVICES  a) Barricades if not returned  b) Barricades  c) Cones, if not returned or damaged  d) Cones  e) Signs, if not returned or damaged  f) Signs  g) Labor Rate Hourly (equipment not included)	\$30.00/barricade \$20.00 per barricade per day \$16.00/cone \$2.00 per cone per day \$215.00/sign \$18.00 per sign per day \$86.00

2023 Rates & Fees 29 | Page

\$25.00

## **TABLE O TAX & LICENSE**

## 1. REGULATORY LICENSE FEES

a) BMC 5.17 Charitable Solicitation

Non-Profit \$25.00/60 days Professional Fundraiser \$675.00/60 days b) BMC 5.22 Dance/Public \$265.00/yr or \$70.00/30 days \$700.00/yr c) BMC 5.96 Erotic Dance Studios \$100.00/yr d) Dancers e) BMC 5.16 Mobile Food Vendor \$150.00/veh/yr \$75.00/yr or \$25.00/30 days f) BMC 5.16 Peddlers g) BMC 5.36 Special Events \$100.00/event

h) BMC 5.08 Street/Sidewalk Vendors \$100/yr
i) Site Relocation \$50.00

j) BMC 5.16 Temporary Merchant \$400.00/30 days

## 2. BUSINESS LICENSE FEE

a) BMC 5.02 \$75.00/yr

## TABLE P TELECOMMUNICATIONS

1. TOWER LEASE - APPLICATION, RENEWAL AND ASSIGNMENT FEE \$530.00

2. CABLE FRANCHISE APPLICATION AND RENEWAL FEE DEPOSIT<sup>1</sup> \$3,588.00

<sup>1</sup>Actual cost will be based on staff time. City may require additional deposit(s) up to \$3,500 per deposit if funds are exhausted.

3. MASTER PERMIT - APPLICATION AND RENEWAL FEE DEPOSITS<sup>2</sup>

\$5,125.00

<sup>2</sup>Actual cost will be based on staff time plus legal review. City may require additional deposit(s) up to \$5,000 per deposit if funds are exhausted.

4. TELECOM LICENSE FEE

\$222.00/one time

2023 Rates & Fees 31 | Page

# TABLE Q TRANSPORTATION BENEFIT DISTRICT

1. VEHICLE TAB FEE \$20.00

# AGENDA BILL CITY OF BREMERTON CITY COUNCIL



SUBJECT:	Study Session Date:	October 25, 2023
Ordinance No. 5485 to amend and	COUNCIL MEETING Date:	November 1, 2023
re-establish Utility Assessments, Rates, and Fees, and Charges for 2024	Department:	Financial Services and PW&U
	Presenter:	Mike Riley/Tom
		Knuckey
	Phone:	(360) 473-5303
<b>SUMMARY:</b> Ordinance to amend and re-established.	olish the 2024 Utility Assessm	ents, Rates, Fees, and
ATTACHMENTS: 1. Ordinance No. 5485; and	2) Exhibit A	
FISCAL IMPACTS (Include Budgeted Amous	nt): Misc. Fees and Charges v	were adjusted by change
in the Construction Cost Index for all urban cor	sumers, Seattle for the month	n ending August 31,
2023 at 5.4%. The Utility rates are incorporated	in the 2024 Proposed Budge	et.
STUDY SESSION AGENDA:	ited Presentation ☐ Full F	Presentation
STUDY SESSION ACTION: ⊠ Consent Ager	nda	☐ Public Hearing
RECOMMENDED MOTION:		
Move to pass Ordinance No. 5485 amending a	nd re-establishing 2024 Asse	ssments, Rates, Fees,
and Charges for Water, Wastewater, Stormwat		
COUNCIL ACTION: Approve Deny	☐ Table ☐ Contir	nue

#### ORDINANCE NO. 5485

**AN ORDINANCE** of the City Council of the City of Bremerton, Washington, amending and reestablishing the assessments, rates, fees and charges established in Ordinance No. 5461 regarding rates and fees relating to the Department of Public Works and Utilities for water, wastewater, stormwater and other related services.

WHEREAS, the City Council desires to amend and reestablish the assessments, rates, fees, and charges ("Rates and Fees") relating to the Department of Public Works and Utilities for general facility charges and water, wastewater, stormwater, and other related services established in **Exhibit A** of Ordinance No. 5461; NOW THEREFORE

THE CITY COUNCIL OF THE CITY OF BREMERTON, WASHINGTON, DOES HEREBY ORDAIN AS FOLLOWS:

<u>SECTION 1.</u> <u>Rate Tables established.</u> Rates and fees for services relating to the Department of Public Works and Utilities for general facilities charges and water, wastewater, stormwater, and other related services, as established in **Exhibit A** of Ordinance No. 5461, are hereby amended and reestablished in their entirety as set forth in the attached **Exhibit A** of this ordinance, said exhibit is incorporated herein by this reference.

<u>SECTION 2.</u> <u>Rate Tables – Effective Date.</u> The amendment and reestablishment of rate tables as set forth in Section 1 above shall be effective January 1, 2024.

<u>SECTION 3.</u> <u>Corrections.</u> The City Clerk and codifiers of this ordinance are authorized to make necessary corrections to this ordinance including, but not limited to, the correction of scrivener, clerical, typographical, and spelling errors, references, ordinance numbering, section/subsection numbers and any references thereto.

<u>SECTION 4.</u> <u>Severability.</u> If any one or more sections, subsections, or sentences of this ordinance are held to be unconstitutional or invalid, such decision shall not affect the validity of the remaining portion of this ordinance and the same shall remain in full force and effect.

<u>SECTION 5.</u> <u>Effective Date.</u> This ordinance shall take effect and be in force ten (10) days from and after its passage, approval, and publication as provided by law.

PASSED by the City Council the	day of November, 2023.
	JEFF COUGHLIN, Council President

Approved this _	day of Nov	vember, 2023.
		GREG WHEELER, Mayor
ATTEST:		APPROVED AS TO FORM:
ANGELA HOOVER, C	ity Clerk	KYLIE FINNELL, City Attorney
PUBLISHED the	day of	, 2023.
EFFECTIVE the	•	, 2023.
ORDINANCE NO	·	

		2023		2024			
		Inside Outside	City	Limits			
GENERAL FACILITY CHARGES							
Water based on meter size average normal flow							
5/8" x 3/4"	\$	6,680.00	\$	6,943.00			
1"	\$	6,680.00	\$	6,943.00			
1" Commercial	\$	9,153.00	\$	9,513.00			
1 1/2" Commercial	\$	53,443.00	\$	55,543.00			
2" Commercial	\$	53,443.00	\$	55,543.00			
3" Commercial	\$	133,609.00	\$	138,860.00			
4" Commercial	\$	<del>267,217.00</del>	\$	277,719.00			
Greater than 4"		Case by Ca	ase b	asis			
Wastewater based on meter size average normal flow							
5/8" x 3/4"	\$	7,797.00	\$	8,103.00			
1"	\$	7,797.00	\$	8,103.00			
1" Commercial	\$	9,669.00	\$	10,049.00			
1 1/2" Commercial	\$	54,581.00	\$	56,726.00			
2" Commercial	\$	54,581.00	\$	56,726.00			
3" Commercial	\$	140,351.00	\$	145,867.00			
4" Commercial	\$	<del>280,699.00</del>	\$	291,730.00			
Greater than 4"		Case by Ca	ase b	asis			
Stormwater (per IHSU)	\$	1,604.00	\$	1,667.00			
CONNECTION FEES							
Water Connection Fees*				Inside			Outside
5/8" x 3/4"	\$	4,245.00	\$	4,401.00	\$	6,368.00	\$ 6,602.00
1"	\$	4,483.00	\$	4,571.00	\$	6,725.00	\$ 6,857.00
1 1/2"	\$	10,067.00	\$	9,995.00	\$	<del>-15,101.00</del>	\$ 14,993.00
2"	\$	10,434.00	\$	10,421.00	\$	<del>-15,651.00</del>	\$ 15,632.00
3"	\$	27,029.00	\$	27,645.00	\$	40,544.00	\$ 41,468.00
4"	\$	29,201.00	\$	29,764.00	\$	43,802.00	\$ 44,646.00
6"	\$	35,741.00	\$	37,462.00	\$	53,612.00	\$ 56,193.00
8"	\$	41,841.00	\$	43,834.00	\$	62,762.00	\$ 65,751.00
10"	\$	49,497.00	\$	51,514.00	\$	74,246.00	\$ 77,271.00
12" and greater		A	ctua	l time & mater	rial -	- equipment	
Wet Tapping (Water Main Only, excluding ex	cavati	ion & backfill)	*				
4"	\$	4,290.00	\$	4,526.00	\$	6,435.00	\$ 6,789.00
6"	\$	4,572.00	\$	4,923.00	\$	6,858.00	\$ 7,385.00
8"	\$	5,543.00	\$			8,315.00	\$ 9,036.00
10"	\$	8,104.00	\$	8,869.00	\$_	12,156.00	\$ 13,304.00
12"	\$	9,182.00	\$	10,524.00	\$	13,773.00	\$ 15,786.00
** Greater than 12"		A	ctua	l time & mater	rial -	- equipment	

		2023		2024				
Wet Tapping (Water Main to Property Line)				Inside				Outside
2" - fire service	\$	5,985.00	\$	5,950.00	\$	8,978.00	\$	8,925.00
4"	\$	13,712.00	\$	15,119.00	\$	20,568.00	\$	22,679.00
6"	\$	13,513.00	\$	14,998.00	\$	20,270.00	\$	22,497.00
8"	\$	15,320.00	\$	15,994.00	\$	22,980.00	\$	23,991.00
10"	\$	18,514.00	\$	20,530.00	\$	27,771.00	\$	30,795.00
12"	\$	20,212.00	\$	22,257.00	\$	30,318.00	\$	33,386.00
** Greater than 12"			ctual	time & mater	rial +	equipment		,
Fire Hydrant Installation*								
6" x 8" and smaller - service to property line	\$	<del>17,118.00</del>	\$	18,049.00	\$	25,677.00	\$	27,074.00
6"x 10" - service to property line	\$	17,267.00	\$	18,204.00	\$	25,901.00	\$	27,306.00
6"x 12" - service to property line	\$	17,431.00	\$	18,375.00	\$	26,147.00	\$	27,563.00
PLAN CHECK/INSPECTION FEES								
Engineering Services**				Inside				Outside
Plan Check Fees								
Main Extensions: per foot	\$	0.62	\$	0.65	\$	0.93	\$	0.98
BUT not less than	\$	414.00	\$	460.00	\$	621.00	\$	690.00
(Includes hydrants and appurtenances								
and connection to water system)								
Pump Stations	•	3,456.00	•	3,640.00	<u>\$</u>	5,184.00	\$	5,460.00
Fireline Extension	¢	<del>3,430.00</del> <del>173.00</del>	\$ \$	190.00	¢	260.00	\$	285.00
Irrigation Systems	<b>©</b>	173.00	\$	180.00	\$	260.00	\$ \$	270.00
Miscellaneous (per hour) plus equipment	<b>\$</b>	86.00	\$ \$	90.00	\$	129.00	\$ \$	135.00
wiscenaneous (per nour) plus equipment	Φ	30.00	Þ	90.00	Ψ	127.00	Ф	155.00
Storm Drainage Plan Review Fees ***								
Preliminary Drainage Plans								
Residential Development	\$	690.00	\$	730.00		N/A		N/A
Non-Residential Development	\$	430.00	\$	730.00		N/A		N/A
Plus per IHSU	\$	22.00	\$	22.77				
Final Detailed Drainage Plans								
Residential Development (per lot)								
0 - 20 Lots	\$	73.00	\$	80.00		N/A		N/A
21 - 50 Lots	\$	65.00	\$	70.00		N/A		N/A
51 - 100 Lots	\$	52.00	\$	60.00		N/A		N/A
100+ Lots	\$	43.00	\$	50.00		N/A		N/A
Minimum Charge	\$	518.00	\$	550.00		N/A		N/A
Non-Residential Development								
per IHSU	\$	43.00	\$	50.00		N/A		N/A
Minimum Charge	\$	518.00	\$	550.00		N/A		N/A
Resubmittal Fees								
First Resubmittal	N	o Charge	N	No Charge		N/A		N/A
Subsequent Resubmittal	\$	518.00	\$	550.00		N/A		N/A

	2023	2024			
Field Inspection Fees		Inside			Outside
Water main extensions (per foot)	\$ 1.73	\$ 1.73	\$	2.60	\$ 2.60
but not less than:	\$ 605.00	\$ 605.00	\$	908.00	\$ 908.00
Pump Station	\$ 3,456.00	\$ 3,456.00	\$	5,184.00	\$ 5,184.00
Miscellaneous (per hour)	\$ 86.00	\$ 86.00	\$_	129.00	\$ 129.00
Wastewater Fees **					
Lateral Connection at P/L	\$ 173.00	\$ 173.00	\$	260.00	\$ 260.00
Lateral Connection at Main	\$ 432.00	\$ 432.00	\$	648.00	\$ 648.00
Conveyance Facility Ext. (Per Foot)	\$ 3.45	\$ 3.45	\$	5.00	\$ 5.00
but not less than:	\$ 864.00	\$ 864.00	\$	1,296.00	\$ 1,296.00
Pump Station	\$ 3,456.00	\$ 3,456.00	\$	5,184.00	\$ 5,184.00
Miscellaneous (per hour)	\$ 86.00	\$ 86.00	\$	129.00	\$ 129.00
Storm Drainage Inspection Fees ***					
Residential Development (per lot)	\$ 86.00	\$ 86.00		N/A	N/A
Non-Residential Development (per IHSU)	\$ 43.00	\$ 43.00		N/A	N/A
Minimum Charge	\$ 346.00	\$ 346.00		N/A	N/A
Conveyance Facility Extensions (per foot)	\$ 2.15	\$ 2.15		N/A	N/A
Minimum Charge	\$ 518.00	\$ 518.00		N/A	N/A
Unscheduled Inspections**** (per site visit)	\$ 86.00	\$ 86.00		N/A	N/A
MISCELLANEOUS FEES AND CHARGES					
Office Services		Inside			Outside
New Account	\$ 24.00	\$ 25.00		N/A	N/A
Account Maintenance	\$ 5.00	\$ 5.00		N/A	N/A
Past Due Notice	\$ 3.50	\$ 3.50		N/A	N/A
Lien Recovery Charge	\$ 147.00	\$ 147.00		N/A	N/A
Utility/Lien Search Fee (Manual) per parcel	\$ 37.00	\$ 38.00		N/A	N/A
Park Reservation Fee (non-refundable)	\$ 210.00	\$ 210.00		N/A	N/A
Field Services					
Pavement Restoration Charge					
(refundable, if assessed and not required)					
Asphalt Patch	\$ 2,359.00	\$ 2,359.00	\$	3,539.00	\$ 3,539.00
Concrete Patch	\$ 1,681.00	\$ 1,681.00	\$	2,522.00	\$ 2,522.00
Asphalt Trench	\$ 4,321.00	\$ 4,321.00	\$	6,482.00	\$ 6,482.00
Concrete Trench	\$ 5,179.00	\$ 5,179.00	\$	7,769.00	\$ 7,769.00

Field Sowiese (continued)		2023		2024 Inside				Outside
Field Services (continued) County Road Permit		N/A		N/A		Cost		Cost
·								
Water Meter Installation	Ф	104.00	Ф	104.00	Ф	276.00	Ф	276.00
3/4" & 1"	\$	184.00	\$	184.00	\$	<del>276.00</del>	\$	276.00
1-1/2" & 2"	\$	290.00	\$	290.00	\$	435.00	\$	435.00
3" and greater		Ac	ctual	Time, Materia	ıls &	Equipment		
Water Meter Reactivation	\$	69.00	\$	69.00	\$	104.00	\$	104.00
Water Meter Reinstallation	\$	184.00	\$	184.00	\$	<del>276.00</del>	\$	276.00
Water Meter Deactivation	\$	69.00	\$	69.00	\$	104.00	\$	104.00
Water Meter Tampering								
Tampering Fee	2	501.00	\$	501.00	\$	752.00	\$	752.00
Tampering Repair	Ψ		-	Time, Materia			Ψ	752.00
rumpering repun		710	Juur	Time, materia	115 &	Equipment		
Fire Service - Detector, Meter & MXU	\$	793.00	\$	813.00	\$	1,190.00	\$	1,220.00
Storz Adapter	\$	420.00	\$	462.00	\$	630.00	\$	693.00
Water Service Turn-off/Turn-on								
(Customer Request)								
Regular Hours	\$	69.00	\$	69.00	\$	104.00	\$	104.00
After Hours	\$	267.00	\$	290.00	\$	290.00	\$	435.00
Delinquency Notice	\$	26.00	\$	26.00		N/A		N/A
Water Service Turn-off/Turn-on								
(Delinquent Accounts)								
Regular Hours	\$	69.00	\$	69.00		N/A		N/A
After Hours	\$	267.00	\$	290.00	\$	190.00	\$	435.00
Flow and Dragging Toot (I be contified)								
Flow and Pressure Test (Uncertified)	¢	132.00	\$	132.00	\$	198.00	\$	198.00
3/4" & 1" meters only	Φ	237.00	\$ \$	237.00	\$	356.00	\$ \$	356.00
1-1/2" & 2" meters only Larger than 2"	<del>0</del>			Time, Materia	-		Ф	330.00
Larger than 2		A	Juai	Time, Materia	115 X	Equipment		
Meter Test Fee (based on meter size)								
3/4" & 1"	\$	289.00	\$	289.00	\$	434.00	\$	434.00
1-1/2" & 2"	\$	374.00	\$	374.00		<del>561.00</del>	\$	561.00
3" or greater		Ac	ctual	Time, Materia	als &	Equipment		
Utility Plant Locates								
Regular Hours		N/C		N/C		N/C		N/C
After Hours	\$	267.00	\$	267.00	\$	401.00	\$	401.00
Emergency		N/C		N/C		N/C		N/C
Utility Compliance Specialist								
Inspection	\$	118.00	\$	118.00	\$	177.00	\$	177.00
Administration Fee	\$	50.00	\$	50.00	\$	75.00	\$	75.00
Utility Labor Rate Hourly (Eqp not included)	\$	105.00	\$	105.00	\$	158.00	\$	158.00
, , , , , , , , , , , , , , , , , , ,		4 of 8						

		2023	2024				
RETAIL WATER SERVICE RATES							
General Service - Monthly Service Charge			Inside				Outside
Meter Size							
5/8 x 3/4 inches	\$	15.28		1 \$		\$	23.71
1 inch	\$	<del>17.46</del>		7 \$		\$	27.13
1 1/2 inch	\$	24.83		) \$		\$	38.55
2 inch	\$	33.36	34.5		50.02	\$	51.77
3 inch	\$	63.29	65.5	1 \$	94.91	\$	98.23
4 inch	\$	117.59	121.7		176.38	\$	182.55
6 inch	\$	418.09	432.7	2 \$_	627.14	\$	649.09
8 inch	\$	1,527.20	1,580.6	5 <del>\$</del>	<del>2,290.82</del>	\$	2,371.00
10 inch	\$	5,446.89	5,637.5	3 \$_	8,170.31	\$	8,456.27
12 inch	\$	20,476.59	21,193.2	7 \$	30,714.87	\$	31,789.89
Residential Commodity Charge (per HCF)							
Per HCF/Month	\$	2.64	2.7	3 \$	3.95		4.09
Non - Residential Commodity Charge (per HCF)	\$	2.39	2.4	7 <del>\$</del>	3.57		3.69
Fire Protection - Monthly Service Charge							
Service Size							
1 inch	\$	31.71	32.8	2 \$	47.54		49.20
1 1/2 inch	\$	47.71	49.3	8 \$	71.57		74.07
2 inch	\$	62.03	64.2	) \$_	93.04		96.30
3 inch	\$	68.34	70.7	3 \$	102.54		106.13
4 inch	\$	74.50	77.1	1 \$	111.75		115.66
6 inch	\$	92.99	96.2	4 <del>\$</del>	139.48		144.36
8 inch	\$	123.80	128.1	3 \$	185.70		192.20
10 inch	\$	173.24	179.3	) \$_	259.88		268.98
12 inch	\$	247.50	256.1		371.25		384.24
Commodity Charge (per HCF)	\$	4.77	4.9	4 <del>\$</del>	7.16		7.41
- For Usage Other Than Firefighting	•			•			
Low-Income (1) Senior and Low-Income(1) Disabled	Citizer	ı - Monthly Sei	rvice Charge				
General Service - meter size 5/8" x 3/4"	\$	9.17	9.4	9 \$	13.75		14.23
General Service - meter size 1"	\$	10.48	10.8	4 \$	15.73		16.28
Residential Commodity Charge (per HCF)							
Per HCF/Month	\$	1.58	1.6	4 \$	2.37		2.45
Temporary/Construction Meter 1" Meter							
Deposit	•	600.00	600.0	) ¢	900.00	\$	900.00
Base Fee (per month)	<b>©</b>	17.46		7 <del>\$-</del>		\$ \$	27.00
Set Up Fee & Removal Fee	¢.	396.00					
set up ree & kemoval ree	<del>3</del>	<del>390.00</del>	\$ 396.00	<del>}</del>	394.00	\$	594.00

	2023		20				
RETAIL WATER SERVICE RATES (CONTINU	<u>JED)</u>		Ins	ide			Outside
Temporary/Construction Meter (continued) Hydrant meter (3" Meter)							
Deposit	\$ 4,0	00.00	4	4,000.00	\$	6,000.00	\$ 6,000.00
Base Fee (per month)	\$	63.29		65.51	\$	94.94	\$ 98.27
Set Up Fee	\$ 3	<del>396.00</del>	\$	396.00	\$	594.00	\$ 594.00
Equipment Loss/Damage		Ac	tual Time	e, Materia	ıls & I	Equipment	
Commodity Charge (per HCF)	\$	2.39		2.47	\$	3.57	3.69
City Parks and Recreation Dept Irrigation							
Commodity Charge (per HCF)	\$	1.19		1.23			
Gold Mountain Golf Course Complex - Irrigation							
Commodity Charge (per HCF)	\$	1.62		1.68			
RETAIL WASTEWATER SERVICE RATES							
Monthly Service Charge			Ins	ide			Outside
Single Family							
Base Charge (per account)	\$	<del>38.63</del>		39.98	\$	<del>57.94</del>	59.97
Commodity Charge (per HCF)	\$	<del>5.19</del>		5.37	\$	7.77	8.04
Duplex on 1 Meter or 2 Bldgs. on 1 Meter							
Base Charge (per unit)	\$	<del>30.59</del>		31.66	\$	45.89	47.50
Commodity Charge (per HCF)	\$	<del>5.19</del>		5.37		7.77	8.04
Multi - Family							
Base Charge (per unit)	\$	<del>30.59</del>		31.66	\$	45.8 <del>9</del>	47.50
Commodity Charge (per HCF)	\$	5.19		5.37	\$	7.77	8.04
Low-Income (1) Senior and Low-Income (1) Disabled (	Citizen						
Base Charge (per account)	\$	<del>23.18</del>		23.99	\$	34.76	35.98
Commodity Charge (per HCF)	\$	3.11		3.22	\$	4.66	4.82
Commercial I							
Base Charge (per account)	\$	<del>57.10</del>		59.10	\$	<del>85.66</del>	88.66
Commodity Charge (per HCF)	\$	5.34		5.53	\$	8.00	8.28
Commercial II							
Base Charge (per account)	\$	<del>57.52</del>				86.28	89.30
Commodity Charge (per HCF)	\$	6.84		7.08	\$	10.26	10.62
Commercial III							
Base Charge (per account)	\$	<del>58.09</del>		60.12	\$	87.15	90.20
Commodity Charge (per HCF)	\$	8.35		8.64	\$	12.52	12.96

RETAIL WASTEWATER SERVICE RATES (C		)23 ED)	2024		
Monthly Service Charge	301(11)(0	<u> </u>	Inside		Outside
Commercial IV					
Base Charge (per account)	\$	<del>58.66</del>	60.71	\$ 87.99	91.07
Commodity Charge (per HCF)	\$	9.87	10.22	\$ 14. <del>79</del>	15.31
Commercial V					
Base Charge (per account)	\$	64.52	66.78	\$ 96.81	100.20
Commodity Charge (per HCF)	\$	12.34	12.77	\$ 18.50	19.15
Commercial VI					
Base Charge (per account)	\$	<del>70.97</del>		\$ 106.47	110.20
Commodity Charge (per HCF)	\$	15.41	15.95	\$ 23.12	23.93
Commercial VII					
Base Charge (per account)	\$	<del>78.07</del>		\$ 117.11	121.21
Commodity Charge (per HCF)	\$	18.00	18.63	\$ 27.01	27.96
Commercial Special					
Base Charge (per account)	\$	<del>85.87</del>		\$ 128.82	133.33
Commodity Charge (per HCF)	\$	24.09	24.93	\$ 36.09	37.35
Beverage Production					
Base Charge (per account)	\$	<del>58.09</del>		<del>\$ 87.15</del>	90.20
Commodity Charge (per HCF) Commercial Fountains - Separately Metered	\$	5.43	5.62	\$ 8.13	8.41
Base Charge (per account)	\$	<del>57.10</del>	59.10	<del>\$ 85.66</del>	88.66
Commodity Charge (per HCF)	\$	1.76	1.82	\$ 2.64	2.73
Septage Disposal (per gallon of tank capacity) Leachate Per Gallon of Tank Capacity	\$	0.29	0.30	\$ 0.43	0.45
Individual Residential Grinder Pumps Grinder Pump Surcharge	2	12.45	12.89	\$ 18.68	19.33
Low-Income (1) Senior and Low-Income (1) Disabled	Citizan	12.43	12.07	Ψ 10.00	17.55
Grinder Pump Surcharge	\$	7.47	7.73	\$ 11.21	11.60
RETAIL STORMWATER RATES					
Monthly Service Charge			Inside		Outside
Residential I (Single Family/Duplex) Base Charge (per account)	\$	21.50	23.33	N/A	N/A
Exception: Duplex with 2 Meters (per account)	\$	10.75	11.67	N/A	N/A

RETAIL STORMWATER RATES (CONTINUE		2023	2024		
Monthly Service Charge			Inside		Outside
Residential II - SW Impact Fee (per IHSU) 50% of the Res I Base Charge	\$	10.76	11.67	N/A	N/A
Residential III - SW Impact Fee (per IHSU) -100% of the Res I Base Charge	\$	21.50	23.33	N/A	N/A
Commercial I Base Charge (per IHSU)	\$	21.50	23.33	N/A	N/A
Commercial II - SW Impact Fee (per IHSU) 50% of the Comm I Base Charge	\$	10.76	11.67	N/A	N/A
Commercial III - SW Impact Fee (per IHSU) 100% of the Comm I Base Charge	\$	21.50	23.33	N/A	N/A
Public School Districts (per account)	\$	21.50	23.33	N/A	N/A
Low-Income <sup>(1)</sup> Senior and Low-Income <sup>(1)</sup> Disabled Base Charge (per account)	Citizen \$	12.90	14.00	N/A	N/A
Multi - Family & Commercial Rate Adjustment Water Quality (per IHSU) Water Quantity (per IHSU)	\$ \$	2.37 7.19	2.57 7.80	N/A N/A	N/A N/A
Stormwater Penalty					
New Multi - Family & Commercial development without on-site detention Charge (per IHSU)	\$	4.76	5.16	N/A	N/A

 $<sup>^{(1)}</sup>$  Low-Income defined as Gross Earned Income of \$40,000 or less. Low-Income is a 40% discount.

<sup>\*</sup>Pavement Restoration Charge May Also Be Assessed

<sup>\*\*</sup> Fees include original review and one resubmittal review.

Additional reviews will be charged at miscellaneous hourly rate (above).

<sup>\*\*\*</sup> Does not apply to single family residence or duplex construction on an existing established lot.

<sup>\*\*\*\* (</sup>Unscheduled inspections shall be tracked through the course of a project and billed after the final site inspection. Fees for unscheduled inspections shall be paid prior to final

## AGENDA BILL CITY OF BREMERTON CITY COUNCIL



**SUBJECT:** Ordinance No. 5486 to levy Study Session Date: October 25, 2023 Property Taxes for Collection in 2024 COUNCIL MEETING Date: November 1, 2023 Financial Services Department: Presenter: Mike Riley Phone: (360) 473-5303 **SUMMARY:** Cities over 10,000 in population are allowed to raise their annual property tax collection by either 1% or the amount of the July Implicit Price Deflator (IPD), whichever is lower. This year, the IPD was 3.67%. The City is requesting the full 1% increase to our general property tax and EMS levy over the prior year's collection, as allowed by law. This increase, along with the amounts anticipated for new construction, has been included in the 2024 Proposed Budget. RCW 84.52.020 requires all taxing districts to "certify to the county legislative authority, for the purpose of levying district taxes...the amounts to be raised" by property taxes. RCW 84.55.120 requires that the certification includes the enabling tax ordinance setting the property tax rate. These documents must be submitted to the county by November 30, 2023. ATTACHMENTS: Ordinance No. 5486 establishing the amount to be collected in 2024 by taxation on the assessed valuation of taxable property within the City limits of Bremerton and setting the property levy rate. FISCAL IMPACTS (Include Budgeted Amount): The proposed 2024 budget anticipates passage of this ordinance. Budgeted revenue matches the levy amounts as the total collections in recent years closely approximate the actual amount collected. In the General Fund revenue from the general property tax levy is \$8,981,223 and the EMS levy is \$2,299,698. Revenue from voter approved levies are budgeted in Debt Service funds and include \$900,000 for the 2010 Public Safety bond and \$550,000 for the 2015 Public Safety bond. STUDY SESSION AGENDA: □ Limited Presentation ☐ Full Presentation STUDY SESSION ACTION: □ Consent Agenda ☐ General Business ☐ Public Hearing **RECOMMENDED MOTION:** Move to pass Ordinance No. 5486 establishing the amount to be collected in 2024 by taxation on the assessed valuation of taxable property within the City limits of Bremerton and setting the property levy rate. **COUNCIL ACTION:** Approve ☐ Continue ☐ No Action Deny Table

#### **ORDINANCE NO. 5486**

**AN ORDINANCE** of the City Council of the City of Bremerton, Washington, establishing the amount to be collected in 2024 by taxation on the assessed valuation of taxable property within the City limits of Bremerton and setting the property levy rate.

WHEREAS, the City Council attests that the population of the City of Bremerton for 2023 is 44,640; and

WHEREAS, the City Council has properly given notice of the public hearing held on November 1, 2023, to consider the City's revenue sources for the City's General Fund budget; and

WHEREAS, the City's actual levy amount from the previous year, including any refunds and abatements levied was \$8,855,902; and

WHEREAS, the City's actual EMS levy amount from the previous year, including any refunds and abatements levied was \$2,267,399; and

WHEREAS, the City Council, after hearing and duly considering all relevant evidence and testimony presented, has determined that the City of Bremerton requires a regular levy and EMS levy in the maximum amounts allowable, which is a 1.0% increase to the highest lawful levy allowed by law.

NOW THEREFORE, THE CITY COUNCIL OF THE CITY OF BREMERTON, WASHINGTON, DOES HEREBY ORDAIN AS FOLLOWS:

SECTION 1. That an increase in the regular property tax levy is hereby authorized for the levy to be collected in the 2024 tax year. The dollar amount of the increase over the actual levy from the previous year shall be \$31,927 which is an effective percent increase of 0.36415% from the previous year levy. This increase is exclusive of additional revenue resulting from new construction, any increase in the value of state assessed property, and any additional amounts resulting from any annexations that have occurred and refunds made.

SECTION 2. That an EMS levy is hereby authorized for the levy to be collected in the 2024 tax year. The dollar amount of the increase over the actual levy from the previous year shall be \$8,402 which is an effective percent increase of 0.3743% from the highest allowable levy. This increase is exclusive of additional revenue resulting from new construction, any increase in the value of state assessed property, and any additional amounts resulting from any annexations that have occurred and refunds made. This levy is further subject to the maximum allowable levy rate of \$0.37 per \$1,000 of assessed valuation.

SECTION 3. That a propulation of Public Safety UTGO Refunding Bonds, as propulation authorized to levy property taxes to be collect \$900,000 needed to meet debt service obligates.	ted in 2024 at a rate sufficient to provide
Public Safety UTGO Bonds, as previously au	operty tax levy for debt redemption of the 2015 thorized by the voters, is hereby authorized to a rate sufficient to provide \$550,000 needed to
sentences of this Ordinance are held to be und	ity. If any one or more sections, subsections, or constitutional or invalid, such decision shall not this Ordinance and the same shall remain in ful
	<u>Date.</u> This ordinance shall take effect and be in approval and publication as provided by law.
PASSED by the City Council the	day of, 2023
Approved this day of	JEFF COUGHLIN, Council President, 2023
	GREG WHEELER, Mayor
ATTEST:	APPROVED AS TO FORM:
ANGELA HOOVER, City Clerk	KYLIE FINNELL, City Attorney
PUBLISHED the day of	. 2023
EFFECTIVE theday of	
ORDINANCE NO	

# AGENDA BILL CITY OF BREMERTON CITY COUNCIL



SUBJECT: Public Hearing on Revenue Sources for the 2024 City of Bremerton Budget  SUMMARY: Tonight's public hearing is to take Proposed Budget. The proposed budget anticipallowed by law, leaves utility tax rates unchange to the B&O tax exemption rate to \$1,040,000 a appropriate. Overall, the revenue projections the	pates property and EMS levy led. The proposed budget also nd includes interfund transfer	November 1, 2023 Financial Services Karen Wikle/Mike Riley (360) 473-5296  ources for the 2024 increases of the full 1% o adjusts for the increases between funds where
ATTACHMENTS: Exhibit A Revenue Sources		
The 2024 Proposed Budget may be found on t www.BremertonWA.gov/2024budget	he City's website at:	
FISCAL IMPACTS (Include Budgeted Amou	nt):	
Total proposed general fund revenue, without I With beginning fund balance, total general fund Total proposed revenue city wide, without beginning fund balance, total revenue city	d revenue is \$69,749,036. nning fund balance, is \$152,5	
STUDY SESSION AGENDA:   Limit	ted Presentation ☐ Full I	Presentation
STUDY SESSION ACTION: ☐ Consent Age	nda ☐ General Business	□ Public Hearing
RECOMMENDED MOTION:		
Open Hearing for Public Comment.		
COUNCIL ACTION: Approve Deny	☐ Table ☐ Contir	nue

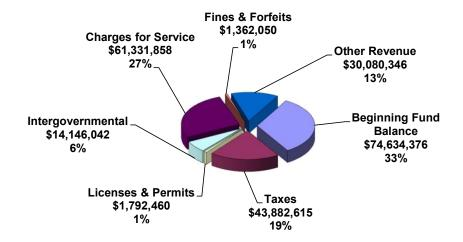
# **2024 REVENUE - ALL FUNDS**

	BEG		LIC.	INTER-	CHARGES	FINES		2023
EV.N.D.	FUND	TO A SUPPO	AND	GOV'T	FOR	AND	OTHER	TOTAL
FUND	BAL.	TAXES	PERMITS	REVENUE	SERVICE	FORFEITS	REVENUE	BUDGET
General Fund								
General Government:					176 022			176 022
City Council Executive					176,032			176,032
Financial Services					220,208 893,686			220,208 893,686
Legal					742,670			742,670
Human Resources					353,819			353,819
Community Development		3,265,000	1,250,750	75,000	679,550	20,000		5,290,300
Municipal Court		3,203,000	1,230,730	100,000	189,260	146,550	10,300	446,110
City Auditor				100,000	57,133	140,550	10,300	57,133
Law Enforcement			3,910	888,151	357,500	1,000	20,000	1,270,561
Fire/Emergency Medical		2,200,000	800	800,554	650,150	1,000	20,000	3,651,504
Police & Fire Pension		2,200,000	800	100,671	050,150			100,671
General Facilities				100,071	194,442		677,500	871,942
Parks					184,200		70,000	254,200
Engineering			100,000		3,111,501		70,000	3,211,501
Non-Departmental		31,751,715	32,000	1,834,270	257,838	700,000	837,000	35,412,823
Beginning Fund Balance	16,795,876	31,/31,/13	32,000	1,634,270	237,636	700,000	837,000	16,795,876
Total General Fund	16,795,876	37,216,715	1,387,460	3,798,646	8,067,989	867,550	1,614,800	69,749,036
Total General Fund	10,793,870	37,210,713	1,367,400	3,790,040	8,007,989	807,550	1,014,800	09,749,030
Special Revenue Funds:								
Street	387,953	780,000		820,000	98,000		1,522,000	3,607,953
Contingency Reserve	1,951,802	/80,000		820,000	98,000		160,000	2,111,802
Lodging Tax	823,487	755,000					15,000	1,593,487
Parking System	381,892	755,000				410,500	1,613,358	2,405,750
Comm. Dev. Block Grant	212,000			500,000	5,000	410,300	90,500	807,500
Abatement Revolving Fund	444,783			300,000	3,000	50,000	15,000	509,783
Police Special Projects	763,562					30,000	20,000	783,562
Public Access Television	497,991		230,000		162,521		81,500	972,012
Gift & Donations Fund	95,160		230,000		102,321		5,000	100,160
Trial Improvement	103,362			22,000			3,000	128,362
One Percent for Arts	8,393			22,000			100	8,493
Conference Center Oper	218,267				1,225,588		460,000	1,903,855
Total Spec. Rev. Funds	5,888,651	1,535,000	230,000	1,342,000	1,491,109	460,500	3,985,458	14,932,718
Total Spec. Rev. Funds	3,886,031	1,333,000	230,000	1,342,000	1,491,109	400,500	3,963,436	14,932,716
Debt Service Fund:								
2010 UTGO	94,865	900,000					3,000	997,865
Government Center LTGO	87,393	200,000					332,000	419,393
2015 Public Safety Bond	240,853	550,000					7,000	797,853
2019 Refunding LTGO	67,717	330,000		3,500			147,000	548,217
Total Debt Service Fund	490,827	1,780,000	0	3,500	0	0	489,000	2,763,327
Total Debt Scrvice Fund	470,627	1,780,000	o l	3,300	0		402,000	2,703,327
Capital Improvement Funds:								
General Govt Capital Improv.	6,229,098	1,500,000					250,000	7,979,098
Park Facilities Construction	367,065	1,230,000					137,000	504,065
Residential Street & Sidewalk Fund	0						137,000	0
Transportation Projects Fund	1,551,029	1,850,900	175,000	7,183,963			1,763,269	12,524,161
Fire Public Safety Capital	6,385	1,000,000	1,5,000	,,100,,000			1,, 00,207	6,385
Affordable Housing Capital Fund	79,791			1,100,000			103,000	1,282,791
Total Capital Improv. Funds	8,233,368	3,350,900	175,000	8,283,963	0	0	2,253,269	22,296,500
		- ,== = ,> = =	,000	.,=,			,,	., ,,,,,,,
Total General Gov't Funds	31,408,722	43,882,615	1,792,460	13,428,109	9,559,098	1,328,050	8,342,527	109,741,581

## **2024 REVENUE - ALL FUNDS**

	BEG FUND		LIC. AND	INTER- GOV'T	CHARGES FOR	FINES AND	OTHER	2023 TOTAL
FUND	BAL.	TAXES	PERMITS	REVENUE	SERVICE	FORFEITS	REVENUE	BUDGET
Enterprise Funds:								
Water Utility	2,278,981				16,069,040	13,000	606,000	18,967,021
Water Capital	10,740,300						5,222,561	15,962,861
Wastewater Utility	2,459,405				18,650,500	15,000	27,000	21,151,905
Wastewater Capital	12,109,408			127,933			8,643,856	20,881,197
Stormwater Utility	805,303			40,000	6,248,500	6,000	81,000	7,180,803
Stormwater Capital	6,174,189			550,000			1,310,000	8,034,189
Utility Debt Reserve	1,712,238							1,712,238
Gold Mountain Golf Complex	2,576,072				6,351,792		66,000	8,993,864
Total Enterprise Funds	38,855,896	0	0	717,933	47,319,832	34,000	15,956,417	102,884,078
Internal Service Funds:								
Risk Management	582,915						3,864,844	4,447,759
Employment Security	317,717						41,000	358,717
Accumulated Leave Liability	1,185,949						382,000	1,567,949
ER&R Operations & Maint.	(47,795)				2,297,107		1,950	2,251,262
ER&R Equipment Reserve	1,819,298						1,456,308	3,275,606
Information Services	511,673				2,155,821		35,300	2,702,794
Total Internal Service Funds	4,369,757	0	0	0	4,452,928	0	5,781,402	14,604,087
Total Business Type Funds	43,225,654	0	0	717,933	51,772,760	34,000	21,737,819	117,488,165
Total All Funds	74,634,376	43,882,615	1,792,460	14,146,042	61,331,858	1,362,050	30,080,346	227,229,747

# **Revenue Sources - All Funds**



# AGENDA BILL CITY OF BREMERTON CITY COUNCIL

## **6B**

SUBJECT: Public Hearing (1st of 2) on the Study Session Date: **Budget Workshops** Proposed 2024 City of Bremerton Budget COUNCIL MEETING Date: November 1, 2023 Department: **Financial Services** To receive public comment only; No action to Presenters: Karen Wikle be taken by the Council until November 15... Phone: (360) 473-5296 **SUMMARY:** Tonight's public hearing is held to take comments on the 2024 Proposed Budget. Budget workshops were held on October 23 and October 26 where an overview of the Mayor's proposed budget was presented to Council. Public comments will be taken into consideration before Council adopts a final ordinance. ATTACHMENTS: The 2024 Proposed Budget and related workshop presentations may be found on the City's website at 2024 Proposed Annual Budget | Bremerton, WA - Official Website (bremertonwa.gov) **FISCAL IMPACTS:** Total proposed general fund expenditures, without ending fund balance, is \$59,517,442. With ending fund balance, total general fund expenditures are \$69,749,036. Total proposed expenditures city wide, without ending fund balance, is \$175,764,848. With ending fund balance, total expenditures city wide is \$227,229,747. STUDY SESSION AGENDA: ⋈ No Presentation ☐ Full Presentation - Budget Workshops STUDY SESSION ACTION: ☐ Consent Agenda ☐ General Business □ Public Hearing **RECOMMENDED MOTION:** Open Hearing for Public Comment. **COUNCIL ACTION:** Approve Deny ☐ Table Continue No Action

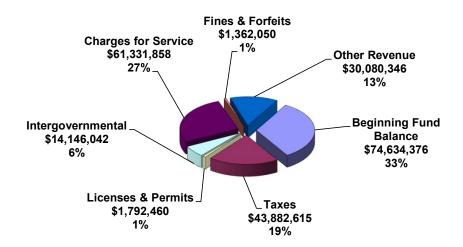
#### **2024 REVENUE - ALL FUNDS**

	BEG		LIC.	INTER-	CHARGES	FINES		2024
	FUND		AND	GOV'T	FOR	AND	OTHER	TOTAL
FUND	BAL.	TAXES	PERMITS	REVENUE	SERVICE	FORFEITS	REVENUE	BUDGET
General Fund								
General Government:								
City Council					176,032			176,032
Executive					220,208			220,208
Financial Services					893,686			893,686
Legal					742,670			742,670
Human Resources		2 2 6 5 0 0 0	1 250 550	75.000	353,819	20.000		353,819
Community Development		3,265,000	1,250,750	75,000	679,550	20,000	40.000	5,290,300
Municipal Court				100,000	189,260	146,550	10,300	446,110
City Auditor					57,133	4 000	• • • • • •	57,133
Law Enforcement		• • • • • • • •	3,910	888,151	357,500	1,000	20,000	1,270,561
Fire/Emergency Medical		2,200,000	800	800,554	650,150			3,651,504
Police & Fire Pension				100,671				100,671
General Facilities					194,442		677,500	871,942
Parks					184,200		70,000	254,200
Engineering			100,000		3,111,501			3,211,501
Non-Departmental		31,751,715	32,000	1,834,270	257,838	700,000	837,000	35,412,823
Beginning Fund Balance	16,795,876							16,795,876
Total General Fund	16,795,876	37,216,715	1,387,460	3,798,646	8,067,989	867,550	1,614,800	69,749,036
Special Revenue Funds:								
Street	387,953	780,000		820,000	98,000		1,522,000	3,607,953
Contingency Reserve	1,951,802	780,000		820,000	98,000		160,000	2,111,802
Lodging Tax	823,487	755,000					15,000	1,593,487
Parking System	381,892	755,000				410,500	1,613,358	2,405,750
Comm. Dev. Block Grant	212,000			500,000	5,000	410,300	90,500	807,500
Abatement Revolving Fund	444,783			300,000	3,000	50,000	15,000	509,783
Police Special Projects	763,562					30,000	20,000	783,562
Public Access Television	497,991		230,000		162,521		81,500	972,012
Gift & Donations Fund	95,160		230,000		102,321		5,000	100,160
Trial Improvement	103,362			22,000			3,000	128,362
One Percent for Arts	8,393			22,000			100	8,493
Conference Center Oper	218,267				1,225,588		460,000	1,903,855
Total Spec. Rev. Funds	5,888,651	1,535,000	230,000	1,342,000	1,491,109	460,500	3,985,458	14,932,718
Total Spec. Rev. Funus	3,888,031	1,555,000	230,000	1,542,000	1,471,107	400,500	3,763,436	14,732,716
Debt Service Fund:								
2010 UTGO	94,865	900,000					3,000	997,865
Government Center LTGO	87,393	,					332,000	419,393
2015 Public Safety Bond	240,853	550,000					7,000	797,853
2019 Refunding LTGO	67,717	330,000		3,500			147,000	548,217
Total Debt Service Fund	490,827	1,780,000	0	3,500	0	0	489,000	2,763,327
				<u> </u>			,	
Capital Improvement Funds:								
General Govt Capital Improv.	6,229,098	1,500,000					250,000	7,979,098
Park Facilities Construction	367,065						137,000	504,065
Residential Street & Sidewalk Fund	0							0
Transportation Projects Fund	1,551,029	1,850,900	175,000	7,183,963			1,763,269	12,524,161
Fire Public Safety Capital	6,385							6,385
Affordable Housing Capital Fund	79,791			1,100,000			103,000	1,282,791
Total Capital Improv. Funds	8,233,368	3,350,900	175,000	8,283,963	0	0	2,253,269	22,296,500
Total General Gov't Funds	31,408,722	43,882,615	1,792,460	13,428,109	9,559,098	1,328,050	8,342,527	109,741,581

#### **2024 REVENUE - ALL FUNDS**

	BEG		LIC.	INTER-	CHARGES	FINES		2024
	FUND		AND	GOV'T	FOR	AND	OTHER	TOTAL
FUND	BAL.	TAXES	PERMITS	REVENUE	SERVICE	FORFEITS	REVENUE	BUDGET
Enterprise Funds:								
Water Utility	2,278,981				16,069,040	13,000	606,000	18,967,021
Water Capital	10,740,300						5,222,561	15,962,861
Wastewater Utility	2,459,405				18,650,500	15,000	27,000	21,151,905
Wastewater Capital	12,109,408			127,933			8,643,856	20,881,197
Stormwater Utility	805,303			40,000	6,248,500	6,000	81,000	7,180,803
Stormwater Capital	6,174,189			550,000			1,310,000	8,034,189
Utility Debt Reserve	1,712,238							1,712,238
Gold Mountain Golf Complex	2,576,072				6,351,792		66,000	8,993,864
Total Enterprise Funds	38,855,896	0	0	717,933	47,319,832	34,000	15,956,417	102,884,078
Internal Service Funds:								
Risk Management	582,915						3,864,844	4,447,759
Employment Security	317,717						41,000	358,717
Accumulated Leave Liability	1,185,949						382,000	1,567,949
ER&R Operations & Maint.	(47,795)				2,297,107		1,950	2,251,262
ER&R Equipment Reserve	1,819,298						1,456,308	3,275,606
Information Services	511,673				2,155,821		35,300	2,702,794
Total Internal Service Funds	4,369,757	0	0	0	4,452,928	0	5,781,402	14,604,087
Total Business Type Funds	43,225,654	0	0	717,933	51,772,760	34,000	21,737,819	117,488,165
Total All Funds	74,634,376	43,882,615	1,792,460	14,146,042	61,331,858	1,362,050	30,080,346	227,229,747

#### **Revenue Sources - All Funds**



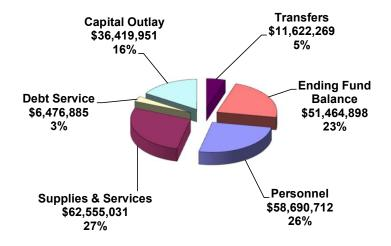
#### **2024 EXPENDITURES - ALL FUNDS**

	1						2024
ELDID	DEDGONNEL	SUPPLIES &	DEBT	CAPITAL	TD A NOTED C	ENDING	TOTAL
FUND General Fund	PERSONNEL	SERVICES	SERVICE	OUTLAY	TRANSFERS	FUND BAL.	BUDGET
General Fund General Government:							
City Council	396,492	44,967					441,459
Executive	474,226	78,020					552,246
Financial Services	1,385,371	351,475					1,736,846
Legal Department	1,671,654	298,572					1,970,226
Human Resources	562,124	325,197					887,321
Community Development	2,231,243	966,673			80,000		3,277,916
		644,150			80,000		1,946,655
Municipal Court	1,302,505 136,649	6,630					1,946,633
City Auditor							
Law Enforcement	12,350,974	2,515,501					14,866,475
Fire/Emergency Medical	12,830,007	1,598,079					14,428,086
Police & Fire Pension	1,205,400	477,700		120,000			1,683,100
General Facilities	558,757	1,579,322		120,000			2,258,079
General Parks	2,575,881	891,741					3,467,622
Engineering	3,821,039	443,181			1 522 000		4,264,220
Non-Departmental	744,500	5,316,411			1,533,000		7,593,911
Ending Fund Balance	12.215.022	45.505.600		120.000	4 (42 000	10,231,595	10,231,595
Total General Fund	42,246,822	15,537,620	0	120,000	1,613,000	10,231,595	69,749,036
Special Revenue Funds:							
Street	1,571,042	1,842,132				194,779	3,607,953
	1,5/1,042	1,042,132				2,111,802	
Contingency Reserve Lodging Tax		505,000			250,000	838,487	2,111,802 1,593,487
Parking System		1,336,141	577,033	20,000	70,000	402,576	2,405,750
Comm. Dev. Block Grant	144.717		377,033	20,000	*	*	
	144,717	119,181			273,000	270,602	807,500
Abatement Revolving Fund		355,100 256,596				154,683	509,783
Police Special Projects Public Access Television	471 202			77.000		526,966	783,562
Gift & Donations Fund	471,382	78,466		77,000		345,164	972,012
		2,500				97,660	100,160
Trial Improvement		37,000				91,362	128,362
One Percent for Arts		8,000	20.050	90,000		493	8,493
Conference Center Oper	2 107 141	1,745,988	28,050	80,000	502.000	49,817	1,903,855
Total Spec. Rev. Funds	2,187,141	6,286,103	605,083	177,000	593,000	5,084,391	14,932,718
Debt Service Fund:							
2010 UTGO			855,625			142,240	997,865
Government Center LTGO			330,863			88,530	419,393
2015 Public Safety Bond			502,800			295,053	797,853
2019 Refunding LTGO			533,834			14,383	548,217
Total Debt Service Fund	0	0	2,223,122	0	0	540,206	2,763,327
G 7/11							
Capital Improvement Funds:					2 (11 2(2	5 3/7 930	7 070 000
General Govt Capital Improv.					2,611,269	5,367,829	7,979,098
Park Facilities Construction						504,065	504,065
Residential Street & Sidewalk Fund		1 270 000		0.054.003	405.000	0	0
Transportation Projects Fund		1,370,000		9,854,093	495,000	805,068	12,524,161
Fire Public Safety Capital		1.000				6,385	6,385
Affordable Housing Capital Fund	_	1,200,000		0.051.005	2.105.255	82,791	1,282,791
Total Capital Improv. Funds	0	2,570,000	0	9,854,093	3,106,269	6,766,138	22,296,500
Total General Gov't Funds	44,433,963	24,393,723	2,828,204	10,151,093	5,312,269	22,622,329	109,741,581

#### **2024 EXPENDITURES - ALL FUNDS**

FUND	PERSONNEL	SUPPLIES & SERVICES	DEBT SERVICE	CAPITAL OUTLAY	TRANSFERS	ENDING FUND BAL.	2024 TOTAL BUDGET
Enterprise Funds:							
Water Utility	5,180,452	8,762,165	727,228		2,600,000	1,697,175	18,967,021
Water Capital		2,048,000		7,679,186		6,235,675	15,962,861
Wastewater Utility	4,070,865	10,365,153	1,758,025		3,175,000	1,782,862	21,151,905
Wastewater Capital		1,250,000		10,937,672	60,000	8,633,525	20,881,197
Stormwater Utility	1,931,207	3,377,642	730,513		475,000	666,441	7,180,803
Stormwater Capital		275,000		6,102,000		1,657,189	8,034,189
Utility Debt Reserve						1,712,238	1,712,238
Gold Mountain Golf Complex	11,516	5,570,921	432,915			2,978,512	8,993,864
Total Enterprise Funds	11,194,040	31,648,881	3,648,681	24,718,858	6,310,000	25,363,618	102,884,078
Internal Service Funds:							
Risk Management	625,000	3,514,638				308,121	4,447,759
Employment Security	40,000					318,717	358,717
Accumulated Leave Liability	500,000					1,067,949	1,567,949
ER&R Operations & Maint	636,097	1,575,893		35,000		4,272	2,251,262
ER&R Equipment Reserves		10,496		1,515,000		1,750,110	3,275,606
Information Services	1,261,612	1,411,400				29,782	2,702,794
Total Internal Service Funds	3,062,709	6,512,427	0	1,550,000	0	3,478,951	14,604,087
<b>Total Business Type Funds</b>	14,256,749	38,161,308	3,648,681	26,268,858	6,310,000	28,842,569	117,488,165
Total All Funds	58,690,712	62,555,031	6,476,885	36,419,951	11,622,269	51,464,898	227,229,747

#### **Expenditures - All Funds**



# Published for November 1 Council Meeting

# ITEM 6B - Public Comments

From: Jim McDonald < <u>jimmc90@gmail.com</u>>
Sent: Friday, October 20, 2023 5:42 PM

**To:** City Council < <a href="mailto:City.Council@ci.bremerton.wa.us">City.Council@ci.bremerton.wa.us</a>>

Cc: Mike Riley < Mike.Riley@ci.bremerton.wa.us >; Greg Wheeler < Greg.Wheeler@ci.bremerton.wa.us >

Subject: 2024 Proposed Budget

#### Dear Council Members,

I was pleased to see that one of your strategic priorities and initiatives: "City properties will be well maintained...". Unfortunately, the proposed 2024 budget does nothing to support this priority/initiative.

As the Parks Commission has already told you, the City's park system is grossly underfunded. While the Council added a third FTE to the Mayor's budget last year and is proposed to continue into next year, I wish you would explore the value of that position. It seems like the Council had to hire a contractor to do what that position was supposed to do.

Would it be possible to reduce that position to 1/2 FTE and increase the Parks manpower by the equivalent amount? The Parks Department probably needs at least 5 or 6 full time employees to meet your stated priorities.

I also saw that the Mayor is proposing \$2.2 million to develop help for the homeless. While I support this goal, could not it be done with less and \$200,000 allocated to the Parks Budget? The Conference Center trees are all dying and need to be replaced. The City doesn't have a dedicated tree replacement fund. So when trees die or are destroyed by vehicles, they often do not get replaced. Please consider increasing the Parks Department material budget.

Finally, I was so pleased with your action last year to up the B&O exemption and your 2024 budget proposed to increase it another \$20,000. As I repeatedly tell you, the B&O tax is the worst tax of all. It applies to businesses' gross income. So even if the business is losing money, they still have to pay this tax. And neither Kitsap County, Port Orchard, or Poulsbo has this tax. Why do you think Lowes moved outside the City? Why don't we have big sales tax generating businesses like Costco or Fred Meyer? Those companies do economic analysis and taxes are part of that analysis. They can make more money outside the City limits than inside. It is as simple as that.

Remember, this is your budget. You can change it anyway you like! And thanks again for your service to the City.

R, Jim McDonald

From: Kelsey S < kelsey.e.stedman@gmail.com> Sent: Sunday, October 29, 2023 10:39 AM

To: City Council <City.Council@ci.bremerton.wa.us>; City Clerk <City.Clerk@ci.bremerton.wa.us>

**Subject:** 2024 City of Bremerton Budget Comments

Hello Bremerton City Council,

In review of the proposed 2024 budget, I would like to provide the following feedback:

- 1. There was an **unmet** 2023 goal to explore creation of a City Health and Human Services Coordinator position. Not only was this goal not accomplished for 2023, but despite multiple public comments and support for such a position from local agencies such as Kitsap County Human Services, including HEART, KPHD, BPD, etc, **there is no goal or funding for a City Human Services Position in the 2024 budget**. The Mayor cannot be expected to be able to oversee all the work needed to address homelessness in Bremerton, evidenced by the many examples of misinformation shared during meetings about the services in the city and County. **Bremerton needs their own Human Services division.**
- 2. I appreciate the funding for the shelter, Stand By Me, and the BH navigators, and the mobile crisis response units (REAL team). However, we have repeatedly heard the need for consistent, field-based, case management service providers to meet people where they are at, and be the "hub" in a hub and spoke model to refer to the supported programs, such as Stand By Me and REAL teams.

#### **FACTS:**

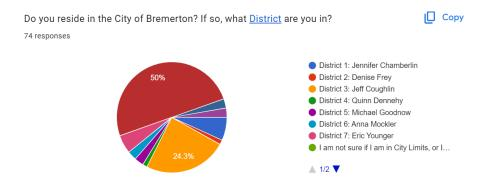
- 1. Stand By Me is a very needed service, but it is not Kitsap Connect, and needs to stop being compared to it. I was the Program Coordinator for Kitsap Connect. Kitsap Connect was a multiagency program that performed street outreach, home visits, jail visits, and intensive, wraparound case management. Stand by Me is not able to provide intensive case management. They are not able to perform any street outreach off Salvation Army property AKA they are not allowed to outreach on MLK/Broadway, or 8th St. They cannot support individuals banned from Salvation Army. They cannot outreach to individuals in encampments, or provide services offsite of Salvation Army property. They cannot support people experiencing unsheltered homelessness unless these individuals come to Salvation Army for support or a PCHS location (including mobile unit sites). THIS LEAVES MANY GAPS. WE NEED FIELD-BASED CASE MANAGEMENT AND OUTREACH that can then connect folks into services such as Stand By Me for care coordination. There is local, state, and international evidence to support this approach.
- BH Navigators do fantastic work, but they do not carry a caseload. Their ability to follow-up with individuals after initial referrals to services is limited because they must remain available to respond to BPD requests for in-the-moment for support. THIS LEAVES PEOPLE TO FALL THROUGH THE CRACKS AFTER INITIAL REFERRAL.
- 3. The <u>REAL teams</u> provide invaluable linkage to services for substance use disorder. However, the mobile response units (REAL teams) cannot perform outreach unless requested by a community advocate, BPD, or EMS. They cannot perform blanket outreach, it is not allowed through their grant funding. They can only respond to a specific request for a specific individual. They can only support that individual if they sign on for services, and are challenged to coordinate care across agencies due to strict confidentiality criteria and need for ROIs to even confirm if they are helping any given individual. THIS LEAVES NO ONE TO COORDINATE CARE ACROSS

#### AGENCIES/NEEDS, nor PERFORM OUTREACH TO ENGAGE PEOPLE INTO THESE PROGRAMS. THEY ARE NOT A CRISIS SERVICE.

- 4. The City Shelter will not be operational until mid-late 2024, at the earliest this does **not** address the need for additional shelter **now or for possible gaps between closure of Salvation Army and opening of the new shelter.**
- 3. Despite repeated public comment from constituents, agencies, and City Council, there is **no funding included for agencies such as Rock the Block** to provide the case management and linkage to care services needed to those experiencing homelessness. RTB requests for meetings with the mayor to discuss this have resulted in either no response, or referral to the REAL teams and/or HEART, even from Bremerton constituents who have a right to a meeting with their elected official. **HEART IS IN THE CITY BECAUSE OF RTB's ADVOCACY FOR THIS.** WE INITIATE THE REFERRALS to REAL TEAM and HEART.

PLEASE PLEASE, City Council, do **not** accept a budget that has no funding for the operations that can help people actually **exit homelessness**, **permanently**.

**Finally,** RTB has initiated a local <u>Call to Action</u> to declare homelessness an emergency, with guidelines similar to those utilized by the City during COVID, and funding opportunities for agencies such as Rock the Block. In the 18 hours since we've gone live, we are quickly approaching 100 signatures, with the majority in Bremerton City Limits. We will continue to provide you updates, but here is a snapshot of the results so far:



I have seen some great comments come from City Council, and I hope you continue to show, through your actions, that the above mentioned issues need to be addressed before you can vote YES on the 2024 budget.

Best,

Kelsey Stedman, RN Rock the Block Volunteer **From:** Kelsey Stedman < <u>kelsey.e.stedman@gmail.com</u>>

Sent: Wednesday, November 1, 2023 3:19 PM

**To:** Greg Wheeler < <u>Greg.Wheeler@ci.bremerton.wa.us</u>>; City Council

<City.Council@ci.bremerton.wa.us>; City Clerk <City.Clerk@ci.bremerton.wa.us>

**Subject:** Public comment for 11.01 Council Meetinf

CAUTION: This email originated from outside of the organization. Do not click links or open attachments unless you recognize the sender and know the content is safe.

Mayor Wheeler and City Council,

Please find an attached Call to Action supported by nearly 200 people in less than 4 days as you deliberate on the 2024 Budget and your response to homelessness within the city. See you tonight!

Best,

Kelsey Stedman, RN, MSN, CWCN 360.908.6751



November 1, 2023

Mayor Greg Wheeler City of Bremerton, Office of the Mayor 345 6th St. Bremerton, WA 98337

Council President Jeff Coughlin Bremerton City Council City of Bremerton, Suite 600 345 6th St. Bremerton, WA 98337

#### RE: Call to Action - Recognize Homelessness as an Emergency

We, the undersigned community members, urge Mayor Wheeler to equitably provide meaningful engagement and outreach to our unhoused community leading up to the opening of the Salvation Army overnight shelter on November 1 and beyond. To do this, we call on the Mayor to convene a coordinated outreach group, and budget for options to sustainably fund case management services, such as Rock the Block (RTB,) in order to be fairly resourced by the City of Bremerton and effectively address the time-sensitive needs of unhoused individuals in downtown Bremerton. Connecting any individual interested and able to exit homelessness is an urgent priority.

Recently, a fact sheet was distributed to unhoused neighbors describing the details of the unauthorized camping ordinance, failing to include accurate information on how to access available resources, such as the Salvation Army winter shelter opening Nov. 1. This sheet did not inform individuals in the face of limited shelter options and inclement weather in an equitable way. This form of "engagement" is not conducive to promoting health and wellbeing of our community, nor effectively provides links to basic human needs, so that individuals have connections to address their higher needs such as healthcare, mental health, or recovery services.

Even though recommended by City Council, RTB has been unsuccessful in their requests to get a meeting with the Mayor, even as voting Bremerton constituents, or be considered as an essential contracted community partner who can respond to ongoing needs daily. This is a missed opportunity. We stand with RTB and believe their unique outreach efforts are fundamental to turning the curve on the increasing trend of homelessness in our community as cost of living rises.

RTB volunteers have provided consistent engagement, supplies and services to over **90 individuals in just over 90 days**. In addition, **30** individuals successfully entered inpatient drug detox, treatment and/or housing placements in that same time frame through collaborative efforts of RTB volunteers and local agencies. Twenty-five **(25) of those individuals (83%) have not returned to homelessness in downtown Bremerton**. This is the progress we wish to see continue in our community. These volunteered efforts must be honored, compensated, and sustained by the City of Bremerton in a coordinated fashion. Any decision that hinders equitable access to care and services should not be acceptable to any of us.

To do this in a timely manner, we call on the Mayor to respond by declaring a state of emergency in the City of Bremerton to confront the homelessness crisis by December 1, 2023. An emergency declaration, with provisions similar to those implemented by the city for COVID response, would provide the city the ability to more rapidly adapt policy, allocate funding, and bolster collective impact to meaningfully address homelessness in our community for the long term. The opening of the Salvation Army overnight shelter on November 1 will not address all immediate needs, and many individuals using the shelter services could also benefit from continued intensive outreach while in shelter to end their homelessness. We recommend the following actions be taken under this declaration:

- **Contract:** provide funding requests to contract with service providers such as RTB to continue evidence-based, intensive case management, intensive meaningful <u>outreach</u>, and care coordination to support those experiencing homelessness to enter into stable living situations, expedited through an **Emergency Declaration**.
- Connect: prioritize meaningful community engagement, consistent, dependable connection recognizing social connection is a key component to exiting homelessness, stopping substance use, and more.
- Collaborate: strengthen opportunities to advance community-led decision making to advance
  health equity and address factors that lead to homelessness at the individual, organizational,
  community, and systemic level.

This approach is critical to meeting the needs of unsheltered community members. As stated by community members:

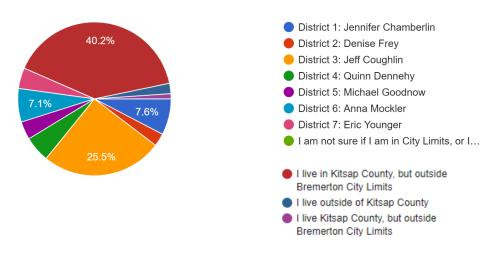
- "I'm homeless please help me find a home" Lisa Lewis, District 3
- "The city must share in responsibility for resolving the homelessness crisis in Bremerton. The
  county is already doing their part. The inaction and lack of funding for resources has escalated
  the crisis unnecessarily." Christi Lyson, District 3
- "Mayor Wheeler, I used to be your neighbor on High Ave. Please help us with affordable housing. Thank you." Chris Ormbrek, District 3
- "Please help me with a home. I don't want to be homeless." Shellee Easley, District 3
- "Homelessness has become an epidemic in our city, it absolutely pains me to see virtually
  nothing being done by the city to help these individuals....what are you doing about this,
  Mayor? How are you, as the Mayor of our city, helping these individuals and families?" Alexa
  Kempf, District 6
- "Everyone deserves a safe place to lay their head!" Jolinda Eckard, District 7
- "Speak up for those who cannot speak for themselves, for the rights of all who are destitute.
   Speak up and judge fairly; defend the rights of the poor and needy (Proverbs 31:8-9 niv)." Jillian Turnbull, District 7
- "Let's get people off the street voluntarily." -Joslyn LaMadrid, District 2
- "Please stop turning a blind eye to the problem. It's NOT going to correct itself. Our city leaders
  were elected to listen to ALL its citizens and too many are saying HELP ME. it's time we stop

giving breaks and support to big builders and give that support to our unhoused neighbors." -Wendie Pond, District 3

- "They are human too." Jenelle Santos, District 4
- "The number of tents in my immediate neighborhood grows larger every day. And it gets colder every night." - Alison Loris, District 4"Please support RTB in getting these people off the streets" -Christy Linkemeyer, District 4
- "To save a life is a real and beautiful thing. To make a home for the homeless, yes, it is a thing that must be good; whatever the world may say, it cannot be wrong.— Vincent Van Gogh" - Jeff Sanders, District 6
- "Speak up for those who cannot speak for themselves, for the rights of all who are destitute.
   Speak up and judge fairly; defend the rights of the poor and needy. Proverbs 31:8-9 niv" Jillian Turnbull, District 7

Sincerely, the undersigned (184 signatures between October 29 (4pm) - November 1, 2023 (3pm)):

Do you reside in the City of Bremerton? If so, what District are you in? 184 responses



1	April Borik	District 1: Jennifer Chamberlin
2	Bri H	District 1: Jennifer Chamberlin
3	Carmelita M Manglona	District 1: Jennifer Chamberlin
4	Daniel Gardner	District 1: Jennifer Chamberlin
5	Dawn Michele Wilson	District 1: Jennifer Chamberlin
6	Jay elliott	District 1: Jennifer Chamberlin
7	John Fontana	District 1: Jennifer Chamberlin
8	Kimmy Siebens RN	District 1: Jennifer Chamberlin
9	Michelle Fleetwood	District 1: Jennifer Chamberlin
10	Phillip Fontana	District 1: Jennifer Chamberlin

11	Rebecca Gale	District 1: Jennifer Chamberlin
	Sherly Pantouw Jones	District 1: Jennifer Chamberlin
	Sheryl Piercy	District 1: Jennifer Chamberlin
	Theressa Schroeder	District 1: Jennifer Chamberlin
15	Chelan Hoffman	District 2: Denise Frey
16	Debra Kindt	District 2: Denise Frey
17	Joslyn lamadrid	District 2: Denise Frey
18	Kasidey Lewis	District 2: Denise Frey
19	Natassja Shaffer	District 2: Denise Frey
20	Adam Simmons	District 3: Jeff Coughlin
21	Alexander Kemp	District 3: Jeff Coughlin
22	Antone Groves	District 3: Jeff Coughlin
23	Bernard Lee	District 3: Jeff Coughlin
24	Brent Smith	District 3: Jeff Coughlin
25	Brian Schweitzer	District 3: Jeff Coughlin
26	Bruce Nichols	District 3: Jeff Coughlin
27	Chris Ormbrek	District 3: Jeff Coughlin
28	Christi Lyson	District 3: Jeff Coughlin
	Christopher Lee	
	Kaneakalau	District 3: Jeff Coughlin
	Cybelle Burns	District 3: Jeff Coughlin
	Daniel Crawford	District 3: Jeff Coughlin
	Emily Anderson-Hobbs	District 3: Jeff Coughlin
	Jackie Baird	District 3: Jeff Coughlin
	James Covey	District 3: Jeff Coughlin
	James Ramsay	District 3: Jeff Coughlin
	Jason Tronson	District 3: Jeff Coughlin
	Jay Beer	District 3: Jeff Coughlin
	Jeff Allen	District 3: Jeff Coughlin
	Jeremy Schmitt	District 3: Jeff Coughlin
	Jessica hutnh	District 3: Jeff Coughlin
	John Hampton	District 3: Jeff Coughlin
	Katie Allen	District 3: Jeff Coughlin
	Kristen Booth	District 3: Jeff Coughlin
	Laura Westervelt	District 3: Jeff Coughlin
	Lauren Carstens	District 3: Jeff Coughlin
46	Lisa Lewis	District 3: Jeff Coughlin

47	Mark Engdahl	District 3: Jeff Coughlin
48	Morgan Davis	District 3: Jeff Coughlin
49	Nathan Anderson-Hobbs	District 3: Jeff Coughlin
50	Patricia Hennessy	District 3: Jeff Coughlin
51	Ralph Soper	District 3: Jeff Coughlin
52	Ranae Beeker	District 3: Jeff Coughlin
53	Rian-Mcnair	District 3: Jeff Coughlin
54	Ricky Sanders	District 3: Jeff Coughlin
55	Ronald Roe	District 3: Jeff Coughlin
56	Scott Duhon	District 3: Jeff Coughlin
57	Shane Dutterer	District 3: Jeff Coughlin
58	Sharpie Knutson	District 3: Jeff Coughlin
59	Shawn Habener	District 3: Jeff Coughlin
60	Shawna Freitas	District 3: Jeff Coughlin
61	Shellee Easley	District 3: Jeff Coughlin
62	Stacie Sharp	District 3: Jeff Coughlin
63	Tena Turner	District 3: Jeff Coughlin
64	Wendie Pond	District 3: Jeff Coughlin
65	William Robinson	District 3: Jeff Coughlin
66	Zachariah Anderson	District 3: Jeff Coughlin
67	Alison S Loris	District 4: Quinn Dennehy
68	Amanda Rodgers	District 4: Quinn Dennehy
69	Derrick Atkins	District 4: Quinn Dennehy
70	Jenelle Santos	District 4: Quinn Dennehy
71	Marwan Cameron	District 4: Quinn Dennehy
72	Mike Lozelle	District 4: Quinn Dennehy
73	Ray Calvert	District 4: Quinn Dennehy
74	Victor Vaona	District 4: Quinn Dennehy
103	Christy Linkemeyer	District 4: Quinn Dennehy
104	Joseph procell	District 4: Quinn Dennehy
75	Amanda Trent	District 5: Michael Goodnow
76	Annabelle Massie	District 5: Michael Goodnow
77	Jen Martinez	District 5: Michael Goodnow
78	Linda Dyer	District 5: Michael Goodnow
79	Linette Morawczynski	District 5: Michael Goodnow
80	Neal Foley	District 5: Michael Goodnow
81	Rosanne Boone	District 5: Michael Goodnow

82	Alexa Kempf	District 6: Anna Mockler
83	Cindy Hjelmaa	District 6: Anna Mockler
84	Frank Allen	District 6: Anna Mockler
85	Jeff Sanders	District 6: Anna Mockler
86	John Sitton	District 6: Anna Mockler
87	Katrina Acacio	District 6: Anna Mockler
88	Lisa Ragsdale	District 6: Anna Mockler
89	Lucy Hoskins	District 6: Anna Mockler
90	Mark White	District 6: Anna Mockler
91	Sheila Sutton	District 6: Anna Mockler
92	Tim Shriner	District 6: Anna Mockler
93	Victoria Hilt	District 6: Anna Mockler
102	Ariana Miller	District 6: Anna Mockler
94	Ashleigh Vandersluys	District 7: Eric Younger
95	Deborah Loong	District 7: Eric Younger
96	Jake Garland	District 7: Eric Younger
97	Jillian Turnbull	District 7: Eric Younger
98	Jolinda Eckard	District 7: Eric Younger
99	Kenzie Wagner	District 7: Eric Younger
100	Paul Roane	District 7: Eric Younger
101	Roy McCuaig	District 7: Eric Younger
105	Adalinda Lundt	I live in Kitsap County, but outside Bremerton City Limits
106	Alex Jacobson	I live in Kitsap County, but outside Bremerton City Limits
107	Alix Black	I live in Kitsap County, but outside Bremerton City Limits
108	Amanda Sitton	I live in Kitsap County, but outside Bremerton City Limits
109	Ana Cuprill	I live in Kitsap County, but outside Bremerton City Limits
110	Angie Berger	I live in Kitsap County, but outside Bremerton City Limits
111	Annika Turner	I live in Kitsap County, but outside Bremerton City Limits
112	Anton Preisinger	I live in Kitsap County, but outside Bremerton City Limits
113	Barry Myers	I live in Kitsap County, but outside Bremerton City Limits
114	Belinda Grzybowski	I live in Kitsap County, but outside Bremerton City Limits
115	Ben Clark	I live in Kitsap County, but outside Bremerton City Limits
116	Bethany Combs	I live in Kitsap County, but outside Bremerton City Limits
117	Betty Myers	I live in Kitsap County, but outside Bremerton City Limits
118	Brooke Erickson	I live in Kitsap County, but outside Bremerton City Limits
119	Charis Iro s	I live in Kitsap County, but outside Bremerton City Limits
120	Chris Vernon-Cole	I live in Kitsap County, but outside Bremerton City Limits
		'

121	Christina Mayfield	I live in Kitsap County, but outside Bremerton City Limits
122	Chrysztyna Rowek	I live in Kitsap County, but outside Bremerton City Limits
123	Chuck Svac	I live in Kitsap County, but outside Bremerton City Limits
124	Cindy Kleinfelter	I live in Kitsap County, but outside Bremerton City Limits
125	Cory Anderson	I live in Kitsap County, but outside Bremerton City Limits
126	Courtney mosby	I live in Kitsap County, but outside Bremerton City Limits
127	Daniel Juarez	I live in Kitsap County, but outside Bremerton City Limits
128	Elissa Matos	I live in Kitsap County, but outside Bremerton City Limits
129	Ellaina Vezina	I live in Kitsap County, but outside Bremerton City Limits
130	Evelyn M.F. Hemming	I live in Kitsap County, but outside Bremerton City Limits
131	Fawn Wagnet	I live in Kitsap County, but outside Bremerton City Limits
132	Grayson Boyzo	I live in Kitsap County, but outside Bremerton City Limits
133	Heather Wood	I live in Kitsap County, but outside Bremerton City Limits
134	Holly Cruz	I live in Kitsap County, but outside Bremerton City Limits
135	Janet King	I live in Kitsap County, but outside Bremerton City Limits
136	Jayme Stuntz	I live in Kitsap County, but outside Bremerton City Limits
137	Jill Armstrong	I live in Kitsap County, but outside Bremerton City Limits
138	John S Sitton	I live in Kitsap County, but outside Bremerton City Limits
139	Juliana Guyt	I live in Kitsap County, but outside Bremerton City Limits
140	Kaci Campbell	I live in Kitsap County, but outside Bremerton City Limits
141	Kaela Moontree	I live in Kitsap County, but outside Bremerton City Limits
142	Karla Crowell	I live in Kitsap County, but outside Bremerton City Limits
143	Kim Campbell	I live in Kitsap County, but outside Bremerton City Limits
144	Kim Risher	I live in Kitsap County, but outside Bremerton City Limits
145	Kristen Halley	I live in Kitsap County, but outside Bremerton City Limits
146	Kylee McWilliams	I live in Kitsap County, but outside Bremerton City Limits
147	Kylie Bell	I live in Kitsap County, but outside Bremerton City Limits
148	LC Jones	I live in Kitsap County, but outside Bremerton City Limits
149	Lindsay McWhorter	I live in Kitsap County, but outside Bremerton City Limits
150	Maggie Brassil	I live in Kitsap County, but outside Bremerton City Limits
151	Mandy Thompson	I live in Kitsap County, but outside Bremerton City Limits
152	Mike Fairchild	I live in Kitsap County, but outside Bremerton City Limits
153	Neda Maghsadi	I live in Kitsap County, but outside Bremerton City Limits
154	Nicholas Mayfield	I live in Kitsap County, but outside Bremerton City Limits
155	Nicole Anderson	I live in Kitsap County, but outside Bremerton City Limits
156	Nicole Cotton	I live in Kitsap County, but outside Bremerton City Limits
157	Pamela Turner	I live in Kitsap County, but outside Bremerton City Limits

150	Patricia Eckton	I live in Kitsap County, but outside Bremerton City Limits
	Rachel Whitman	I live in Kitsap County, but outside Bremerton City Limits
160	Raelenea Copus	I live in Kitsap County, but outside Bremerton City Limits
161	Randie Lee	I live in Kitsap County, but outside Bremerton City Limits
162	Rebecca Scott	I live in Kitsap County, but outside Bremerton City Limits
163	Rosemarie Ide	I live in Kitsap County, but outside Bremerton City Limits
164	Sabrina Juarez	I live in Kitsap County, but outside Bremerton City Limits
165	Sarah Clark	I live in Kitsap County, but outside Bremerton City Limits
166	Sasha Abdon	I live in Kitsap County, but outside Bremerton City Limits
167	Shawn C	I live in Kitsap County, but outside Bremerton City Limits
168	Shawna Dudley-Pry	I live in Kitsap County, but outside Bremerton City Limits
169	Steve Taylor	I live in Kitsap County, but outside Bremerton City Limits
170	Susan A. Vargas	I live in Kitsap County, but outside Bremerton City Limits
171	Talia Soifer	I live in Kitsap County, but outside Bremerton City Limits
172	Talia Speer	I live in Kitsap County, but outside Bremerton City Limits
173	Tobbi Stewart	I live in Kitsap County, but outside Bremerton City Limits
174	Vandana Navroop	I live in Kitsap County, but outside Bremerton City Limits
175	Xiomara Montenegro	I live in Kitsap County, but outside Bremerton City Limits
176	Yvette Stewart	I live in Kitsap County, but outside Bremerton City Limits
177	Adrienne Hampton	I live Kitsap County, but outside Bremerton City Limits
178	Kelsey Stedman	I live Kitsap County, but outside Bremerton City Limits
179	Pam Cone	I live in Kitsap County, but outside Bremerton City Limits
180	Angela Cox	I live in Kitsap County, but outside Bremerton City Limits
181	Jarrod Moran	I live outside of Kitsap County
182	Summer Hill	I live outside of Kitsap County
183	Vanessa Franson	I live outside of Kitsap County
184	Katherine lurbiecki	I live outside of Kitsap County

#### AGENDA BILL CITY OF BREMERTON CITY COUNCIL

## 6C

	SUBJECT:	Study Session Date:	October 25, 2023
	Public Hearing on Resolution No. 3368	COUNCIL MEETING Date:	November 1, 2023
	to approve Community Development Block	Department:	DCD-CDBG
	Grant/HOME Funding Recommendations for	Presenter:	Sarah Lynam
	inclusion in the 2024 CDBG/HOME Action	Phone:	(360) 473-5375
	Plan		
	<b>SUMMARY:</b> On June 21, 2023 City Council and CDBG and HOME funding allocation process. E (PRC) has developed the 2024 funding recommapproved, these submissions will be sent to the (HUD) in the City's Annual Action Plan.	Based on that policy, the Project on	ect Review Committee leration and approval. If
	The following projects are recommended for CD Department Pedestrian Priority Network improvement Minor Home Repair, and the Kitsap Commended for CD Department Pedestrian Priority Network improvement of the Pedestrian Priority Network improvement of the Pedestrian Priority Network in Pedestrian Priority Networ	rements, Kitsap Community F	Resources Weatherization
	The following project is recommended for HOM Bright Start Property	IE funding: Bremerton Housin	ng Authority – Evergreen
	ATTACHMENTS:  1. Resolution No. 3368 with Exhibits Exhibit A: 2024 Action Plan PRC recom Exhibit B: Grant Recommendation Com Exhibit C: CDBG Project Descriptions		
	FISCAL IMPACTS (Include Budgeted Amouthe Department of Housing and Urban Develo		
	STUDY SESSION AGENDA:	nited Presentation   ⊠ Full	Presentation
;	STUDY SESSION ACTION:   Consent Agen	da	☑ Public Hearing
	RECOMMENDED MOTION: Move to pass Resolution No. 3368 approving the 2024 Action Plan to HUD and authorize the agreements with substantially the same terms a	Mayor to finalize and execute	
(	COUNCIL ACTION: Approve Deny	☐ Table ☐ Contir	nue

#### **RESOLUTION NO. 3368**

A RESOLUTION of the City Council of the City of Bremerton, Washington, approving the 2024 CDBG/HOME Funding Recommendations for inclusion in the 2024 CDBG/HOME Action Plan.

WHEREAS, the City of Bremerton is an entitlement community which receives a Community Development Block Grant ("CDBG") each year from the Department of Housing and Urban Development ("HUD"), and also receives funding from HUD's Home Investment Partnerships ("HOME") program through its participation in the Kitsap County HOME Consortium; and

WHEREAS, the City of Bremerton has established a mandatory Policy Plan for the City's management of its HUD entitlement, including a citizen participation plan, application and review processes, eligibility, and implementation requirements for grant funded projects; and

WHEREAS, the City of Bremerton conducts a competitive annual process based on the Policy Plan to determine allocation of CDBG and HOME entitlement; and

WHEREAS, the City of Bremerton's 2024 Policy Plan citizen participation plan establishes a Project Review Committee to assist the Department of Community Development in reviewing CDBG and HOME applications by interviewing applicants and recommending annual project allocation decisions to the Bremerton City Council; and

WHEREAS, the City of Bremerton participates in a Coordinated Application process with Kitsap County Block Grant Program and Kitsap County Housing and Homelessness Program for HOME and Homeless Housing Grant Programs, and had its own competitive CDBG RFP process which received four (4) capital applications, one (1) microenterprise application, and two (2) job training application, and all were forwarded to the Project Review Committee; and

WHEREAS, the CDBG Project Review Committee has reviewed, interviewed and discussed each of the eligible funding requests and formulated funding recommendations and a funding contingency plan based on their review; and

WHEREAS, the City of Bremerton Block Grant staff on Friday, September 15<sup>th</sup>, 2023, posted the recommendations to the City of Bremerton's website and advertised in the Kitsap Sun a 30-day written public comment period commencing September 15<sup>th</sup> and concluding October 16th, 2023; and

WHEREAS, no public comments were received during the public comment period; and WHEREAS, legal ads were placed in the Kitsap Sun on September 15th and October 20<sup>th</sup> 2023 advertising the City of Bremerton Public Hearing adopting the funding recommendations on November 1st 2023; and WHEREAS, the Department of Community Development CDBG/HOME staff presents the Project Review Committee's recommendations to the City Council for adoption; NOW THEREFORE. THE CITY COUNCIL OF THE CITY OF BREMERTON, WASHINGTON, DOES HEREBY RESOLVE AS FOLLOWS: **SECTION 1.** The recitals and findings of fact set forth in this resolution are hereby incorporated as if fully set forth herein. SECTION 2. The 2024 CDBG/HOME Funding Recommendations attached hereto as Exhibits A and B and described in Exhibit C, will be incorporated into the 2024 Action Plan to be submitted to the Department of Housing and Urban Development for approval. **SECTION 3.** Severability. If any one or more sections, subsections, or sentences of this Resolution are held to be unconstitutional or invalid, such decision shall not affect the validity of the remaining portion of this Resolution and the same shall remain in full force and effect. **SECTION 4.** Effective Date. This Resolution shall take effect and be in force immediately upon its passage. PASSED by the City Council of the City of Bremerton, Washington this day of \_\_\_\_\_\_, 2023. JEFFERY COUGHLIN, Council President APPROVED AS TO FORM: ATTEST:

ANGELA HOOVER, City Clerk

KYLIE FINNELL, City Attorney

#### Exhibit A

#### 2024 City of Bremerton Project Review Committee Recommendations for Funding

2024 Estimated HUD Entitlement \$370,000 + Estimated Program Income \$5,000

- CDBG Administration (20% of entitlement+

program income) \$75,000.00

Available for CDBG Projects \$300,000.00

Capital Projects:			
Applicant	Project Name	Amount of Request	Amount of Award
	Pedestrian Priority Network		
City of Bremerton Public Works & Utilities	Infrastructure Improvements	\$149,450.00	\$149,450.00
Kitsap Community Resources	Weatherization and Minor Home	\$70,000.00	\$70,000.00
Kitsap Community Resources	BE\$T	\$40,000.00	\$40,000.00
Total Requested:		\$259,450.00	\$259,450.00
Total Estimated amount available for Capital P	Projects	\$243,750.00	\$300,000.00
		-\$15,700.00	\$40,550.00
Job Training Projects:			
Applicant	Project Name	Amount of Request	Amount of Award
The Coffee Oasis	HOPE Inc. Job Training Program	\$75,000.00 \$	-
Total Requested:		\$75,000.00	\$0.00
Total Amount Available for Public Service Proje	ects (up to 15%)	\$56,250.00	\$0.00
•	• •	-\$18,750.00	\$0.00
Contingencies:			

#### **Contingencies:**

Capital Projects: City of Bremerton Public Works and Kitsap Community Resources Weatherization and BE\$T programs will be fully awarded Any unallocated funds from the 2024 entitlement will be rolled to next year's funding process for a future project.

#### IF LESS THAN \$370,000 MINUS THE UNALLOCATED AMOUNT OF \$40,550 IS RECEIVED:

Kitsap Community Resources BE\$T program would receive less funding.

If anything beyond these contingencies the Project Review Committee will reconvene

#### 2024 COORDINATED GRANT APPLICATION PROCESS

# Department of Human Services CDBG, HOME, HOME-ARP, and CIAH Funds Capital Project Application Summaries

Agency- Project Name-Project Information-Description		Request	Award
AGAPE			
Koinonia Inn O&M		\$53,594	
Project Type: Service (Operations & Maintenance)	21 Individuals	CIAH	\$0
Location: Port Orchard		CIAIT	
Service Area: Kitsap County			

Funds will be used to pay operations and maintenance costs including salary and benefits of a part time maintenance staff for the Koinonia Inn transitional housing. Koinonia Inn provides pregnant, parenting, and post-partum women and their children a safe, stable environment, including case management services, while they participate in substance abuse treatment and seek permanent housing. All participants are extremely low-income households with incomes at or below fifty percent (50%) of the area median income.

AGAPE			
Sisyphus II Housing Case Management and O&M		\$90,411	
Project Type: Service (Operations & Maintenance)	110 Individuals	CIAH	\$0
Location: Port Orchard		CIAIT	
Service Area: Kitsap County			

Funds will be used to pay operations and maintenance costs including salary and benefit costs of part time case managers and a maintenance staff for Sisyphus II permanent supportive housing. Sisyphus II provides case management services and a clean and sober living environment for homeless, chronically homeless, low to very low income, disabled, substance use dependent individuals and their families.

#### BREMERTON HOUSING AUTHORITY

**Evergreen Bright Start Property**Project Type: Housing (New Units)

Location: Bremerton

Service Area: City of Bremerton

30 Units

\$5,000,000 CIAH, COB HOME \$4,000,000 TOTAL (\$3,424,697 CIAH \$575,303 COB HOME)

Funds requested will be used for the acquisition of a new 30-unit apartment complex which will include 24 affordable units with wrap around services for vulnerable young adults ages 18 – 24, at or below 30% AMI, with behavioral health disabilities, homeless or at risk of homelessness including families with children, unaccompanied homeless young adults, or domestic violence young adult survivors. Two units will be maintained for live-in managers and four will be for office and service spaces. Rental Assistance and Section 8 Project Based Vouchers will be used to keep the rents affordable, and BHA will partner with other community organizations for the wrap around services.

EAGLES WINGS COORDINATED CARE			
Supportive Housing		\$1,1328,368	\$245,556
Project Type: Service (Rental Assistance and O&M)	150 Individuals	CIAH	CIAH
Location: Bremerton, Port Orchard, Silverdale		CIAIT	CIAIT
Service Area: Kitsap County			

Funds will be used to pay for administrative and personnel costs, rental assistance to homeless individuals at or below 30% Area Median Income, and operations and maintenance costs for a building that will provide supportive services and 8 transitional housing beds and 1 medical respite bed to homeless individuals to stabilize them and assist them in moving toward more permanent housing.

#### FOUNDATION FOR THE CHALLENGED

FFC Home XIII

Project Type: Housing (New Units)

Location: Bremerton Service Area: Kitsap County 1 Unit (Group Home serving 3 individuals)

\$150,000 CIAH, HOME \$150,000 CIAH

Funds will be used to support the acquisition costs, developer fee, and project management fee for the acquisition and rehabilitation of a 3-bedroom home in Bremerton. The home will be rehabilitated, used as a group home to provide affordable, accessible housing to three tenants with intellectual and developmental disabilities. Kitsap Tenant Support Services will provide the 24/7 day and night supportive services.

HELPLINE HOUSE			
Neighbor Helping Neighbor Capital			
Campaign	1 Facility	\$300,000	\$50,000
Project Type: Public Facility	(2,500 individuals)	CDBG	CDBG
Location: Bainbridge Island			
Service Area: City of Bainbridge Island			

Funds will be used for predevelopment costs including design and engineering to support the construction of a 12,000 square foot community resource center and food bank on the existing site. The new center will address current limitations with existing facility and greatly expand the agency's capacity to provide social service programming that more holistically address growing needs in the community.

HOUSING KITSAP			
Almira Affordable Housing		\$350,000	\$350,000
Project Type: Housing (New Units)	72 Units	CIAH	CIAH
Location: Bremerton (Outside the City Limits)		CIAIT	CIAIT
Service Area: Kitsap County			

Funds will be used for consultant, architectural and engineering pre-development costs to design a 72+ unit affordable housing project on a site owned by Housing Kitsap, adjacent to Kitsap Mental Health Services (KMHS). The design would take the project from concept to building permit ready while Housing Kitsap continues to seek other funding sources including possible Low Income Housing Tax Credits. This project would be part of a larger project partnership between Housing Kitsap and KMHS which will include shared roads and utilities for this project and a KMHS campus expansion.

HOUSING KITSAP			
Conifer Woods Exterior Siding and Painting		\$532,296	
Project Type: Housing (Rental Rehab)	72 Units	CDBG	\$0
Location: Port Orchard		СБВС	
Service Area: Kitsap County			

Funds will be used to pay for labor and materials associated with exterior painting and siding repairs at Conifer Woods Apartments in Port Orchard. The 72-unit complex includes nine 3-story buildings constructed in 1991 serving low-income families. The property includes 18 Section 8 Project-Based Vouchers units which caps the tenant payment for rent and utilities to no more than 30% of their income. Housing Kitsap acquired the property in 2006 to preserve the affordable housing.

HOUSING KITSAP			
Home Rehabilitation Program Project Type: Housing (Homeownership Rehab) Location: Varies Service Area: Kitsap County	10 Households	\$225,000 CDBG	\$160,000 CDBG

Funds will be used for personnel, administration, and construction costs associated with the home rehabilitation program which provides 20-year deferred loans or grants to very-low and extremely low-income homeowners for repairs to address health, safety, and accessibility issues. Housing Kitsap staff performs the home inspections, creates

a scope of work, assists homeowners with contractor selection, monitors the progress and signs off project completion and contractor payments.

HOUSING KITSAP

Housing Stabilization

Project Type: Service (Rental Assistance and O&M)

Location: Port Orchard

Service Area: Kitsap County

Funds will be used to pay for rental assistance and associated personnel and administrative costs of the Housing

Funds will be used to pay for rental assistance and associated personnel and administrative costs of the Housing Stabilization Program. The program is designed to promote the economic independence of families. The Program assists families who are homeless or at-risk of homelessness by helping them access and/or maintain safe, stable, and affordable housing, providing rental assistance and other supportive services.

HOUSING KITSAP

Madrona Manor Roof Replacement

Project Type: Housing (Rental Rehab)
Location: Silverdale
Service Area: Kitsap County

\$155,000 CDBG

\$100,000 CDBG

Funds will be used to pay for construction costs associated with the removal and replacement of the roof including labor, materials and permits, at Madrona Senior Housing in Port Orchard. The property is a 2-story, 40-unit complex, constructed in 1997 and serves seniors 55+ with incomes at or below 45% Area Median Income. The roof was identified as an urgent need in the Physical Needs Assessment completed in April 2022 by a third party.

HOUSING KITSAP			
Southern Cross Affordable Housing		\$400,000	\$400,000
Project Type: Housing (New Units) 4 U	nits	\$400,000 CIAH, HOME	HOME
Location: Bainbridge Island		CIAII, HOIVIL	TIOIVIL
Service Area: Kitsap County			

Funds will be used to pay for construction costs of 4 units of rental housing with Section 8 Project Based Vouchers and will serve households with incomes between 30% - 50% of Area Median Income. The housing will include 2 single-family units with attached ADU's (located in daylight basement). The main house has 3 bedrooms with a 2-bedroom ADU. The units have separate garages and entrances with no shared space.

HOUSING RESOURCES BAINBRIDGE			
Ericksen Affordable Housing Project Type: Housing (New Units)	18 Units	\$2,000,000 CIAH, HOME, HOME-ARP	\$1,947,542 HOME, HOME-ARP
Location: Bainbridge Island			
Service Area: City of Bainbridge Island			

Funds requested will be used for architect, engineering, and construction costs for the development Ericksen Apartments, an 18-unit affordable rental housing community on Bainbridge Island. The apartments will be one and two bedrooms targeted to elderly, veterans, domestic violence survivors, and family household, prioritizing those at risk of homelessness. The units will serve those with income at or below 50% Area Median Income and there will be seven project-based Section 8 vouchers prioritized for very low-income households (30% AMI). HRB will also partner with Helpline House to provide supportive services to the residents.

KITSAP COMMUNITY RESOURCES (KCR)			
BE\$T Program  Project Type: Microenterprise Business Assistance Location: Bremerton Service Area: Kitsap County	24 Individuals	\$40,000 CDBG	\$30,000 CDBG

Funds will be used for staff, program costs, and direct client support costs of the Business, Education, Support & Training (BE\$T) Program which increases economic opportunities for low-income individuals who want to start or expand their own micro-enterprise business by providing entrepreneurial training, technical assistance, and job

creation through 8-week training classes offered once per quarter. A micro-enterprise business is a business with five or fewer employees, including the owner.

# KITSAP COMMUNITY RESOURCES (KCR) Weatherization and Minor Home Repair Project Type: Housing (Homeownership Rehab) Location: Varies Service Area: Kitsap County \$130,000 CDBG \$130,000 CDBG

Funds will be used for contractor labor and materials, program staff wages & benefits, and related support costs for the Weatherization Program. The Program works with pre-approved Kitsap County contractors to perform weatherization measures and minor home repair for homeowner and rental households resulting in 30% reduction in energy usage. The program serves households below 50% Area Median Income with priority given to those with extremely high housing burden, seniors, disabled persons, and families with children under 19 years of age, throughout Kitsap County.

KITSAP MENTAL HEALTH SERVICES (KMHS)			
ADU Project		\$730,415	\$730,415
Project Type: Housing (New Units)	5 Units	CIAH	CIAH
Location: Bremerton		CIAIT	CIAIT
Service Area: Kitsap County			

Funds will be used for the costs associated with purchasing and installing 3 Accessory Dwelling Units (ADUs) on existing sites owned by Kitsap Mental Health Services in the City of Bremerton. Costs will include the purchase, equipment and delivery charges, on-site work, permits, taxes, and fees. The ADUs include 1 – one bedroom and 2 double studios to serve 5 single adults with incomes of 30% AMI or less, a mental health diagnosis, and receiving services from KMHS. Tenants will pay 30% of their income for housing and will work with a housing support specialist on goals weekly to live independently in these units.

KITSAP MENTAL HEALTH SERVICES			
Pendleton Place		\$1,029,000	\$699,522
Project Type: Service (Operations & Maintenance)	72 Individuals	CIAH	CIAH
Location: Bremerton		CIAIT	CIAIT
Service Area: Kitsap County			

Funds will be used to pay a portion of operations and maintenance which includes the personnel and administrative costs of providing 24/7 on-site staff at Pendleton Place, a permanent supportive housing complex serving individuals with chronic/severe mental illness and/or substance use disorders who also have a documented history of chronic homelessness. KMHS staff offer tenancy supports to all residents including life skills (budgeting, cooking, cleaning, etc.). All tenants have housing stability plans including referrals to community resources.

PENINSULA COMMUNITY HEALTH			
Medical Respite Facility	1 Facility (670 individuals)	' ' '	\$1,500,0000 CIAH
Project Type: Public Facility			
Location: Bremerton			
Service Area: Kitsap County			

Funds will be used for tenant improvement costs, furnishings, and IT costs for the 22-bed medical respite center building renovation in downtown Bremerton. The facility will serve homeless patients from throughout the county and will provide 24/7 support for up to 30 days for patients recuperating from an acute illness or injury and develop individual exit plans, enabling safe transition to more stable environments. It will include an onsite medical and behavioral health clinic, along with nutrition support, medication management, and community resource coordination.

#### PENINSULA COMMUNITY HEALTH

Sage Apartments

Project Type: Housing (New Units)

Location: Bremerton Service Area: Bremerton 29 Units \$2,000,000 CIAH

,

\$0

Funds will be used for completion of the partially constructed Sage Apartments, a 29-unit studio apartment building which includes two ground-level ADA accessible units. When completed, each studio unit of approximately 385 square feet will include an open living space/bedroom, bathroom, kitchen space, and closet with in-unit washer and dryer, along with a balcony. The units will be prioritized for healthcare workforce housing across multiple income brackets with 50% of the units targeted towards households with incomes below 60% AMI. The project will utilize a mix of unit-based vouchers and voucher holders as appropriate by the voucher-issuing agency.

POSTPARTUM MAMAS			
Postpartum Mamas		\$290,000	
Project Type: Service (Rental Assistance and O&M)	50 Individuals	\$290,000 CIAH	\$0
Location: Bremerton		CIAH	
Service Area: Kitsap County			

Funds will be used to pay for rental assistance to clients and operations and maintenance including personnel, administrative and programming costs associated with the program which provides mental health support groups to mothers, in person and via zoom, experiencing depression, postpartum depression, anxiety, infertility, domestic violence, single-parenting and all related motherhood struggles in a safe and confidential environment.

# SOUTH KITSAP HELPLINE Expanded Food Distribution Site Project Type: Public Facility (6,000 individuals) CDBG

Location: Port Orchard

Service Area: South Kitsap

(6,000 individuals)

n of a modernized food bank and multi

\$222,924

CDBG

Funds will be used for a portion of the concrete costs for the new construction of a modernized food bank and multiservice center in South Kitsap County, to replace the existing outdated facility. The new facility will serve all South Kitsap and will allow the agency to expand outreach to address the nutritional and deeper stability needs of people who are unhoused, experiencing poverty, and facing emergency situations.

### 2024 CDBG Project Review Committee Funding Reccomendations Project Descriptions

#### CDBG STAFF ADMINISTRATION FUNDING

Grant administration is the general management and coordination of the CDBG/HOME programs, including federal regulation compliance, annual monitoring, citizen participation and development of other sources of funding for community development. 20% of our CDBG entitlement plus program income may be used for planning and administrative costs to deliver the CDBG program requirements. Those funds not being used for administration and planning purposes will be rolled into project use.

#### MICROENTERPRISE FUNDING

#### **Kitsap Community Resources: Business Education Support and Training**

The BE\$T program is designed for low-income individuals and those with limited funds who are interested in mastering the skills necessary to start or expand their own business. Program-wide BE\$T plans to provide our Business Basics training to 48 unduplicated individuals during the year; have 30 businesses started, host at least 10 workshops/networking events and create 20 new jobs while retaining 8. With the use of CDBG funds the program helps new businesses (1) Develop their business concept; (2) Define and understand their target customer base; (3) Learn about money management and break-even point analysis; (4) Study cash flow, pricing, taxes and financial statements; (5) Learn how to set up operations including legal structure; (6) Design a marketing and sales plan; and (7) Develop their own basic business plan.

In addition to the eight week business training program, BE\$T offers ongoing support for their graduates.

#### **CDBG CAPITAL FUNDING**

#### **Bremerton Public Works-Pedestrian Priority Network Infrastructure Improvements**

This project will create 8 new curb ramps and 2 ADA compiant alley driveways along 15th St and 440 lineal feet of sidewalk along N Lafayette Ave., building upon the ADA accessible infrastructure in previous CDBG awards including the planned improvements to Haddon Park. In alignment with the City's ADA transition plan and goals, this project will improve ADA access to transit, city parks, schools, and improve walkability for pedestrians by removing barriers for those with disabilities, and provide connected corridors for foot traffic.

#### WEATHERIZATION AND MINOR HOME REPAIR

#### Kitsap Community Resources-Weatherization and Minor Home Repair

Funds will be used to provide weatherization and minor home repair services for a minimum of 8 homes within the City of Bremerton. The funds will specifically be used for contractor labor and materials to install weatherization measures such as surface insulation (attics, walls, floors, and heating ducts), energy efficient heat systems, priority air sealing, and installation of ventilation. Funds will also be used to achieve additional home repairs such as roofing, plumbing, and electrical repairs necessary to ensure the preservation of installed measures. Health and safety improvements will also be prioritized, including shower grab bars, slips trips and falls, and wheelchair ramps.

# AGENDA BILL CITY OF BREMERTON CITY COUNCIL



SUBJECT: Study Session Date: October 25, 2023 Resolution No. 3367 to approve the COUNCIL MEETING Date: November 1,2023 Extension of Wastewater Utility Services to Department: Public Works the Fisher Plat located within the East Presenter: Janelle Hitch Bremerton Urban Growth Area Phone: (360) 473-5285 SUMMARY: An applicant has requested wastewater service for properties that are outside of the City limits within the East Bremerton Urban Growth Area (UGA) and within the City's Sewer Service Area. The applicant has requested and extension of City sewer service to this property and is proposing 189 single-family residences in conformance with Kitsap County zoning. Pursuant to the Bremerton Municipal Code (BMC) 15.03.040, properties located outside of the City limits must annex to obtain wastewater services; however, per BMC 15.03.040(b) the City Council can may approve service in certain circumstances, including when annexation is infeasible. Staff have analyzed the subject properties and consider annexation infeasible at this time. The action before the Council is to approve a Resolution for a Policy Exception to provide Wastewater service within the East Bremerton UGA. A Public Hearing was held during the October 18, 2023 Council Meeting. ATTACHMENTS: Resolution No. 3367 Updated 11/1/23 10:54 AM Staff Memorandum FISCAL IMPACTS (Include Budgeted Amount): There are no fiscal impacts associated with this request. STUDY SESSION AGENDA: □ Limited Presentation ☐ Full Presentation STUDY SESSION ACTION: □ Consent Agenda ⊠ General Business □ Public Hearing **RECOMMENDED MOTION:** Move to pass Resolution No. 3367 and authorize the Mayor to execute the outside utility agreement in substantially the same form as presented in Exhibit B. to allow the Fisher Plat properties to receive wastewater service from the City of Bremerton pursuant to BMC Section 15.03.040." **COUNCIL ACTION:** Approve ☐ Deny Table ☐ Continue ☐ No Action

#### **RESOLUTION NO. 3367**

A RESOLUTION of the City Council of the City of Bremerton, Washington, authorizing the extension of wastewater utility services to the Fisher Plat properties, located outside the City limits by within the East Bremerton Urban Growth Area.

WHEREAS, the City of Bremerton has established a general policy for providing City utility services beyond city limits in Bremerton Municipal Code (BMC) 15.03.040 per Ordinance 5306 passed on August 17, 2016; and

WHEREAS, Section 15.03.040 of the BMC established a general policy that properties located outside the City limits seeking wastewater utility services to said property must first annex into the City; and

WHEREAS, Subsection 15.03.040(b) of the BMC identifies policy exceptions in which the City Council, in its sole and absolute discretion, may provide City wastewater utility service to properties outside the City limits without annexation; and

WHEREAS, Subsection 15.03.040(b)(1) allows an exception for cases where the City Council determines that annexation of a property located within the City's urban growth area (UGA) is not currently feasible; and

WHEREAS, the subject properties (tax parcels 072402-2-107-2007 & 072402-2-104-2000), are located within the East Bremerton UGA; and

WHEREAS, per annexation provisions set forth in Chapter 35.13 RCW, the City may only annex properties that are contiguous to the city limits; and

WHEREAS, the subject properties are not currently adjacent to City limits, and thus would require a larger area to be annexed to make annexation feasible; and

WHEREAS, to annex, through the petition methods of annexation as codified in Chapter 35.13 RCW, a larger area would be difficult to annex at this time, as the City does not have sufficient annexation agreements in place for this to be successful; and

WHEREAS, the owner of the subject properties has agreed to construct wastewater infrastructure in and near the properties and connect to existing City infrastructure; and

WHEREAS, the Director of Public Works & Utilities finds the proposed extension of the wastewater utility services consistent with the Wastewater Comprehensive Plan for the East Bremerton Urban Growth Area; NOW THEREFORE,

THE CITY COUNCIL OF THE CITY OF BREMERTON, WASHINGTON, DOES HEREBY RESOLVE AS FOLLOWS:

<u>SECTION 1.</u> <u>Recitals Incorporated.</u> The recitals set forth above in this resolution are hereby incorporated by reference and adopted herein.

SECTION 2. Based on the findings set forth in the recitals above, the City Council shall exercise its discretion as authorized pursuant to BMC 15.03.040, and the City will provide wastewater utility services to the properties at the Fisher Plat (tax parcels 072402-2-107-2007 & 072402-2-104-2000), located outside the City limits but within the East Bremerton Urban Growth Area. A vicinity map of the subject property is shown as **Exhibit A**. This service will be provided as annexation of the property located within the City's urban growth area is not currently feasible. Service to this property is provided conditioned upon the owner of the property for which service is authorized execute the Outside Utility Agreement shown as **Exhibit B**.

<u>SECTION 3.</u> <u>Severability.</u> If any one or more sections, subsections, or sentences of this Resolution are held to be unconstitutional or invalid, such decision shall not affect the validity of the remaining portion of this Resolution and the same shall remain in full force and effect.

<u>SECTION 4.</u> <u>Effective Date.</u> This Resolution shall take effect and be in force immediately upon its passage.

PASSED by the City Council day of, 20	of the City of Bremerton, Washington this
APPROVED AS TO FORM:	JEFF COUGHLIN, Council President ATTEST:
KYLIE J. FINNELL, City Attorney	ANGELA HOOVER, City Clerk

R:\Legal\Legal\Forms\FORMS ON COBWEB\Resolution Rev. 01 2023.doc

#### Exhibit A



Fisher Plat Vicinity Map

#### Exhibit B

Return Address: City Clerk

City of Bremerton 345 Sixth Street, Suite 100 Bremerton, WA 98337

#### AUDITOR/RECORDER'S INDEXING FORM

Document Title(s): 1. Outside Utilities Agreeme	nt			
Reference Number(s) of Documents assigned or released: ${ m N/A}$				
Grantor(s): 1. John C Fisher & Shawna L Epp				
Additional names on page3-4	of document.			
Grantee(s): 1. The City of Bremerton				
Additional names on page5	of document.			
Legal Description: A PTN OF THE NW 1/4 OF S. (abbreviated) COUNTY, WASHINGTON	EC 07, ALL IN THE TWP 24 N, RNG 2E, W.M., IN KITSAP			
Additional legal is on page6	of document.			
Assessor's Property Tax Parcel/Account Number:	072402-2-104-2000 & 072402-2-107-2007			
Project Name: Fisher Plat Sewer Connection				

#### **OUTSIDE UTILITIES AGREEMENT**

**WHEREAS** the Bremerton Municipal Code requires property outside the city boundaries to support annexation to the City of Bremerton as a condition for receiving City utilities (BMC 15.02.040 and 15.03.040); and

**WHEREAS** the City of Bremerton has a primary obligation to its citizens to allocate limited service resources for adequate growth and development within the City; and

**WHEREAS** the undersigned, as owner of a parcel outside the City of Bremerton, has made application for city utilities;

Page 4 of 9

Resolution Rev. 01/2023

**NOW, THEREFORE,** the undersigned owner (hereinafter "Owner") of real property located in Bremerton, Kitsap County, Washington, (hereinafter "Property"), legally described as:

#### SEE ATTACHED EXHIBIT A

and the City of Bremerton (hereinafter "City"), in consideration of the mutual covenants set forth herein including the furnishing of utility services by the City of Bremerton, do hereby promise and agree as follows:

- 1. <u>Services Provided</u>. City of Bremerton shall provide utility services consistent with service areas defined by the City comprehensive utility plans as amended, and terms and conditions of a current Letter of Availability from the Bremerton Utilities Department.
- 2. <u>Rates and Charges</u>. Owner shall pay when due all connection charges, assessments, and rates established for city utility services by City ordinance for the Owner's user class.
- 3. <u>Street Standards</u>. Development of the property described above shall comply with the development standards of City of Bremerton's adopted street standards.
  - 4. <u>Utility Improvements</u>. **Sewer**
- 5. <u>Annexation</u>. Owner, by signing below, grants to the City of Bremerton a Limited Power of Attorney to include this Agreement as Owner's consent to the annexation of the Property as part of any Notice of Intent or Petition for Annexation presented to the City of Bremerton.

The annexation petition supported by this Power may include proportional assumption of the City indebtedness by the area to be annexed. The petition shall require the concurrent adoption of land uses designated in any urban fringe comprehensive plan approved for the annexation area pursuant to RCW 35.13.177, or if none has been adopted, the land uses for annexed property as set forth in the Bremerton Zoning Code as amended.

This Power of Attorney is nonrevocable.

- 6. <u>Enforcement</u>. Violation of this Agreement may result in the immediate termination of utility services to the above-described property as well as other remedies provided by law.
- 7. <u>Covenants</u>. The undersigned further agrees that this Agreement and the promise made herein constitute a covenant running with the land and shall be binding upon the undersigned and his heirs, successors, and assigns, and that this Agreement shall be filed for record in the office of the Kitsap County Auditor.

8. <u>Severability</u> . If any provisio	n of this agreement shall be adjudged by any court of			
competent jurisdiction to be invalid or unent	forceable for any reason, such judgment shall not affect,			
impair, or invalidate the remainder of this agreement.				
OWNER(S):				
DATED:	BY:			
	John C Fisher, Owner			
	BY:			
	Shawna L Epps, Owner			
	BY:			
STATE OF WASHINGTON ) ) ss				
COUNTY OF KITSAP )				
personally appeared <u>John C Fisher</u> , to me executed the within and foregoing instrume as his/her/their free and voluntary act and de	ned, a Notary Public in and for the State of Washington, known to be the individual(s) described in and who ent, and acknowledged that he/she/they signed the same red, for the uses and purposes therein mentioned.			
	Notary Public in and for the State of Washington, residing at:  My appointment expires:			
STATE OF WASHINGTON )	• • •			
) ss				
COUNTY OF KITSAP )				

1 · 11 — 11	nown to be the individual(s) described in and who, and acknowledged that he/she/they signed the same l, for the uses and purposes therein mentioned.
GIVEN under my hand and official 20	seal this day of
	Notary Public in and for the State of Washington, residing at: My appointment expires:

On this day, before me, the undersigned, a Notary Public in and for the State of Washington,

#### **CITY OF BREMERTON**

DATED:	BY: Greg Wheeler, Mayor
	Greg Wheeler, Mayor
DEPARTMENTAL APPROVAL:	
Thomas Knuckey Director of Public Works and Utilities	
APPROVED AS TO FORM:	
Kylie J. Finnell, Bremerton City Attorney	_
Angela Hoover, City Clerk	

 $R: Legal \setminus Egal \setminus Forms \setminus FORMS \ ON \ COBWEB \setminus Outside \ Utilities \ Agreement \ Rev. \ 09 \ 2021. docx$ 

#### **EXHIBIT A**

#### PARCEL NUMBER 072402-2-104-2000

RESULTANT PARCEL A OF BOUNDARY LINE ADJUSTMENT RECORDED UNDER AUDITOR'S FILE NO. 201605060109, RECORDS OF KITSAP COUNTY, WASHINGTON, BEING A PORTION OF THE NORTHEAST QUARTER OF THE NORTHWEST QUARTER OF SECTION 7, TOWNSHIP 24 NORTH, RANGE 2 EAST, W.M., IN KITSAP COUNTY, WASHINGTON.

#### PARCEL NUMBER 072402-2-107-2007

RESULTANT PARCEL D OF BOUNDARY LINE ADJUSTMENT RECORDED UNDER AUDITOR'S FILE NO. 201605060109, RECORDS OF KITSAP COUNTY, WASHINGTON, BEING A PORTION OF GOVERNMENT LOT 2, OF SECTION 7, TOWNSHIP 24 NORTH, RANGE 2 EAST, W.M., IN KITSAP COUNTY, WASHINGTON.





## DEPARTMENT OF PUBLIC WORKS, UTILITIES & ENGINEERING

#### **M**EMORANDUM

To: City Council

From: Janelle Hitch, Managing Engineer – Development, of Public Works and Utilities

Date: 9/15/2023

Re: Fisher Plat Request for Utility Services outside the City of Bremerton City Limits

<u>Request:</u> The Applicant, John Fisher and Shawna Epp, have requested City wastewater utility services for a proposed 189-lot subdivision in the Enetai neighborhood. The Fisher Plat is proposed for tax parcels 072402-2-107-2007 & 072402-2-104-2000 overlooking Port Orchard Narrows (the water body) to the east and bounded by the following streets: Hillside Drive NE, NE 30<sup>th</sup> Street and NE Enetai Beach Road (see Exhibit 1 Site Map).

<u>City Council's Decision:</u> Pursuant to Bremerton Municipal Code (BMC) 15.03.040, "It is the general policy of the City of Bremerton that properties located outside the City limits annex into the City before wastewater utility services are provided to those properties. For the purpose of this section, "service" means extension of and/or service connections to City wastewater utilities to property located outside City limits." The City Council may, in its sole and absolute discretion, provide wastewater utility services to properties outside of the City limits if certain conditions are met. The relevant exception for the Council to allow wastewater utility services without annexation falls under BMC 15.03.040 (b) (1) "Annexation Not Feasible."

<u>Department of Community Development (DCD) Analysis of Annexation:</u> Pursuant to Bremerton Municipal Code (BMC) 15.30.040 when an owner of a property located outside the City limits requests extension of utility service, the City Council may provide wastewater utility services to those properties if annexation is not feasible. This portion of this document summarizes why annexation for tax parcels 072402-2-107-2007 & 072402-2-104-2000 (the subject parcels) is not considered feasible at this time.

Exhibit 2, attached, shows the location of the potential annexation request in Enetai. The figure shows the city limits of Bremerton and the Kitsap County jurisdiction.

Per state law and Kitsap Countywide Planning Policies, you may annex property if it is contiguous to City of Bremerton limits. As the subject properties are not contiguous to the City limits, the City could not annex this property alone. To make annexation possible, more properties would

need to be included into the annexation area to make this area contiguous to the City of Bremerton limits.

When reviewing a larger possible annexation area (identified as the Annexation Study Area in Exhibit 1), annexation analysis using the Petition Method of Annexation was performed. This commonly used annexation method requires the signatures of property owners representing 60% of the total assessed property value of the area to be in support of the proposed annexation. This proposed annexation area does not have the required 60% of the total assessed property value as illustrated here:

#### **Proposed Area includes:**

- ~350 acres; see the Annexation Exhibit for the proposed annexation area.
  - o 483 parcels;
  - Assessed property value of \$169,023,410
- 60% of the total property value needed to finalize the process = \$101,414,046

In order to make this annexation viable, the City needs to obtain annexation agreements or petition signatures with the property owners within this area which equates to about \$100 million in assessed property value.

Therefore, if the City received a Petition to Annex from the property owner, this request will not be successful as the City does not currently have the support of 60% of the total assessed property values for the properties proposed to be annexed. With the requester petitioning the City to annex, the City would have 7.2% of the total assessed property values in the area proposed to be annexed.

<u>Proposed Wastewater Service Extension:</u> In order for the City to provide wastewater service to the Fisher Plat, the developer will be required to extend the existing sewer service. Per the 2014 Wastewater Comprehensive Plan Update, the project area is within the Trenton Avenue Sewer Basin service area ("TRT-1"). The preliminary design of the extension that would service the Fisher Plat is in accordance with the Comprehensive Plan and sized to accommodate future development. The extension would include approximately 4,000 feet of 6-inch force main and a lift station. Capacity analysis of the existing system suggests that there is capacity in the system to handle the additional flow at full future build-out.

Fiscal impacts of not providing utility service are:

- Not receiving the system extension.
- Loss of revenue of approximately \$1.5 million in General Facility Charges; and
- Loss of approximately \$250,000 annually in usage charges.

<u>Summary:</u> As demonstrated in the DCD Annexation Analysis, a significant number of additional properties are needed to support annexation of this area. As such, Public Works staff consider annexation as currently infeasible. The City Council must decide in its sole and absolute discretion whether to provide wastewater service to this property in accordance with BMC 15.03.040 (b)(1) - Annexation Not Feasible.

Exhibit 1: Site Map



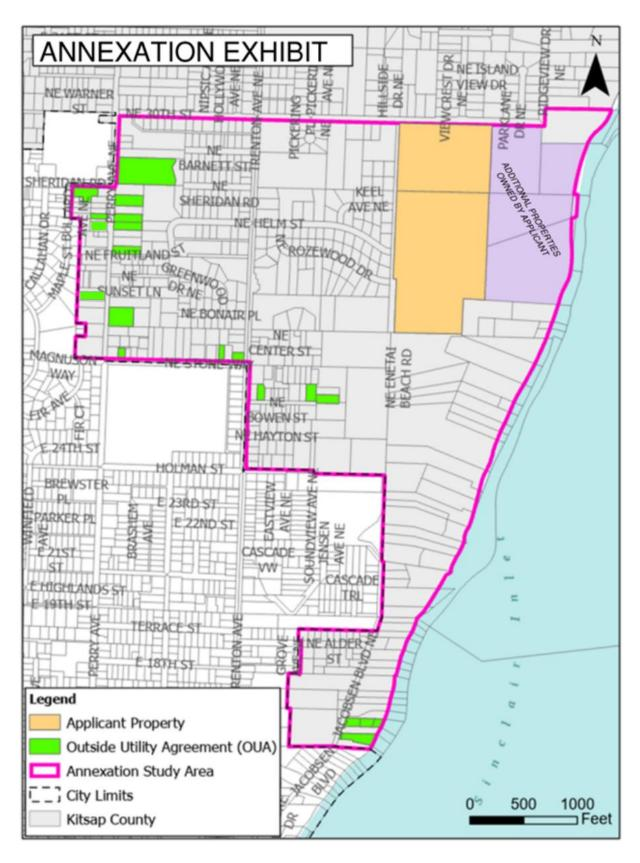


Exhibit 2 – Annexation Study

#### **Fisher Plat**

## **Comprehensive Plan and Regulatory History**

Bremerton City Council Meeting October 18, 2023



## Fisher Plat Comprehensive Plan and Regulatory History

The Growth Management Act ("GMA") encourages counties to establish regional coordinating bodies such that growth, infrastructure, and other plans are well understood, coordinated, and strategized by all agencies within the county that have jurisdiction over land and infrastructure planning.

The Kitsap Regional Coordinating Councill (KRCC) consists of the county, all three cities, tribes, Navy, and two ports. This body convenes regularly to review growth plans and distribute the growth that is projected by the Puget Sound Regional Coordinating Council.

ALL counties and cities are required to take their share of growth.

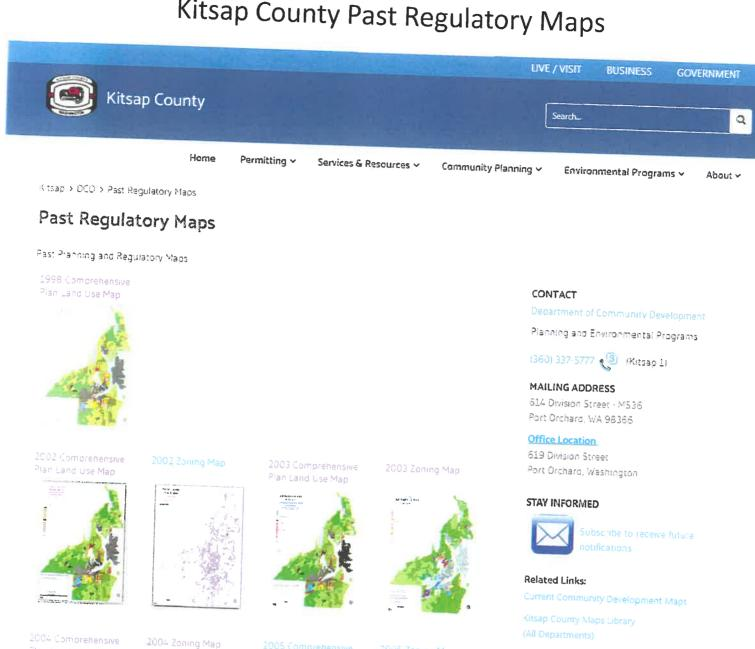
Any member of the KRCC can appeal the County's Comprehensive Plan if they disagree with its contents.

Kitsap's first plans following GMA adoption were heavily appealed and did not survive. The first plan to meet compliance passed in 1998.

Kitsap County maintains a historical record of all the comprehensive plans that have been adopted since 1998.

This packet contains pictures of 60% of those plans (to save paper and space) and clearly demonstrates that for **25 years**, Kitsap County has planned for, and, the **City of Bremerton has consented to targeting the Fischer property for urban-levels of growth.** 

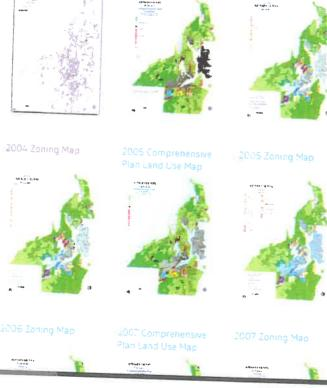
## Kitsap County Past Regulatory Maps



## Plan Land use Map

2006 Comprehensive Plan Land Use Map

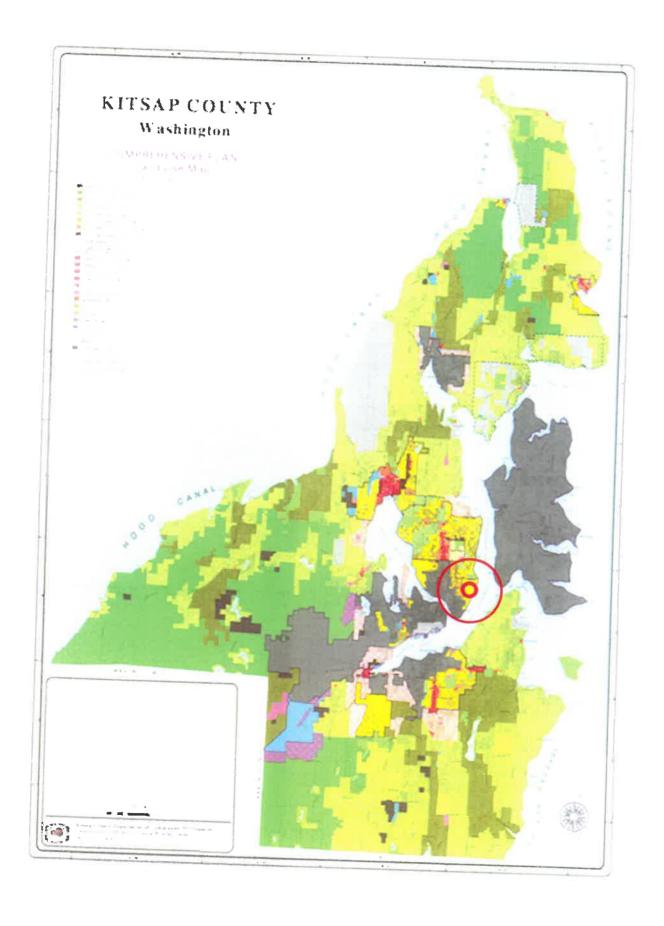
STEEL SAN

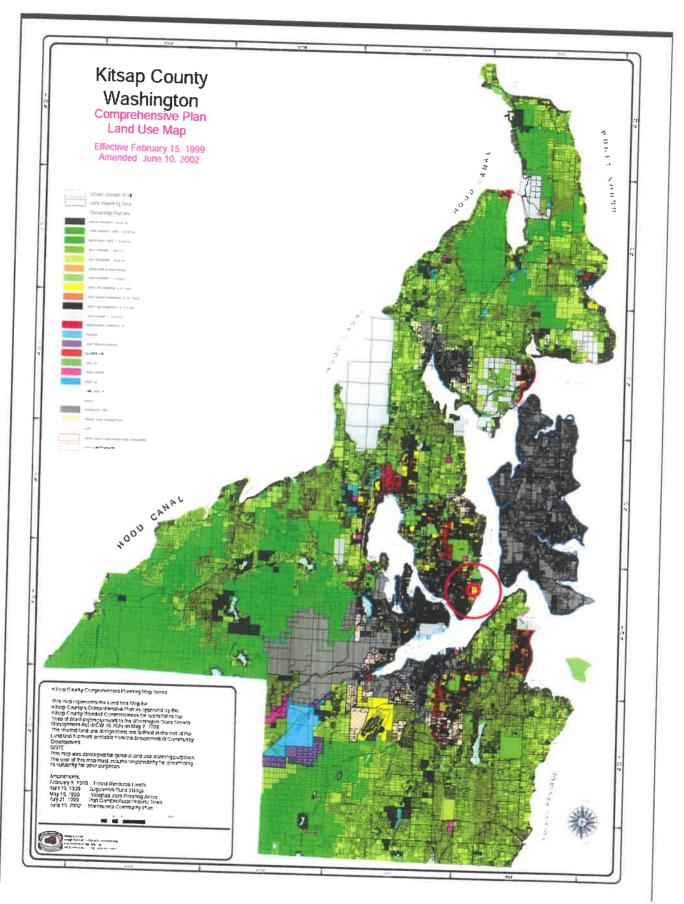


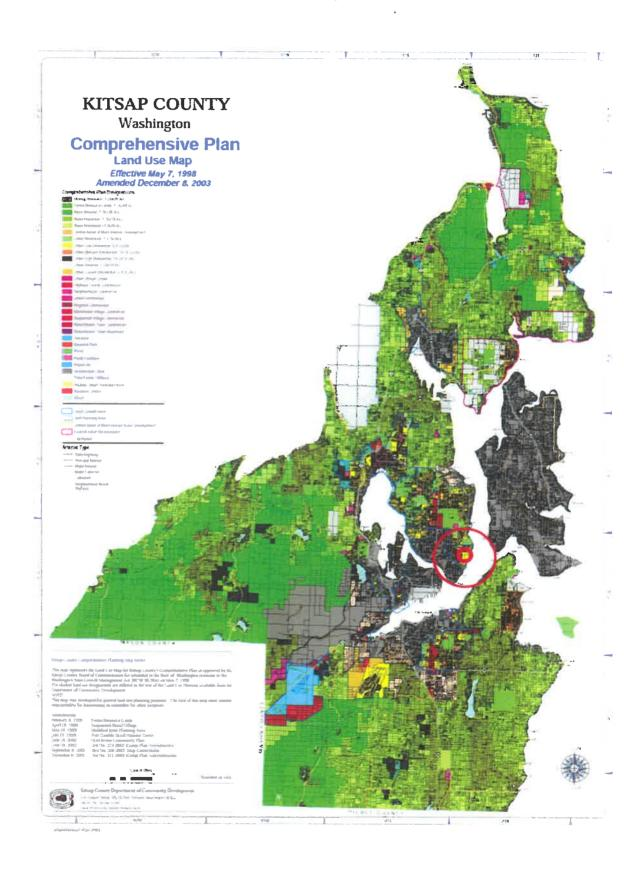
#### sources, not from field surveys. Determination of fitness for use lies with the user, as does the responsibility for understanding the accuracy and limitations of these maps and data.

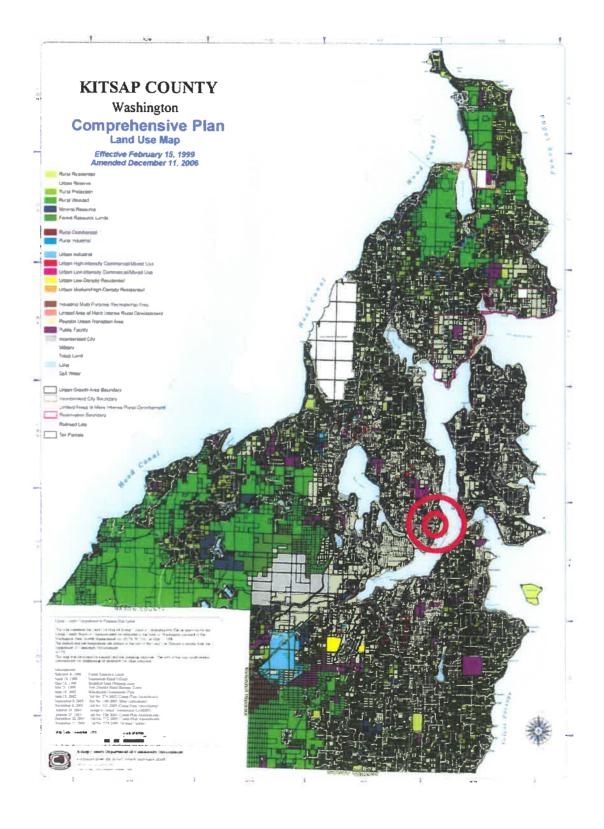
Disclaimer

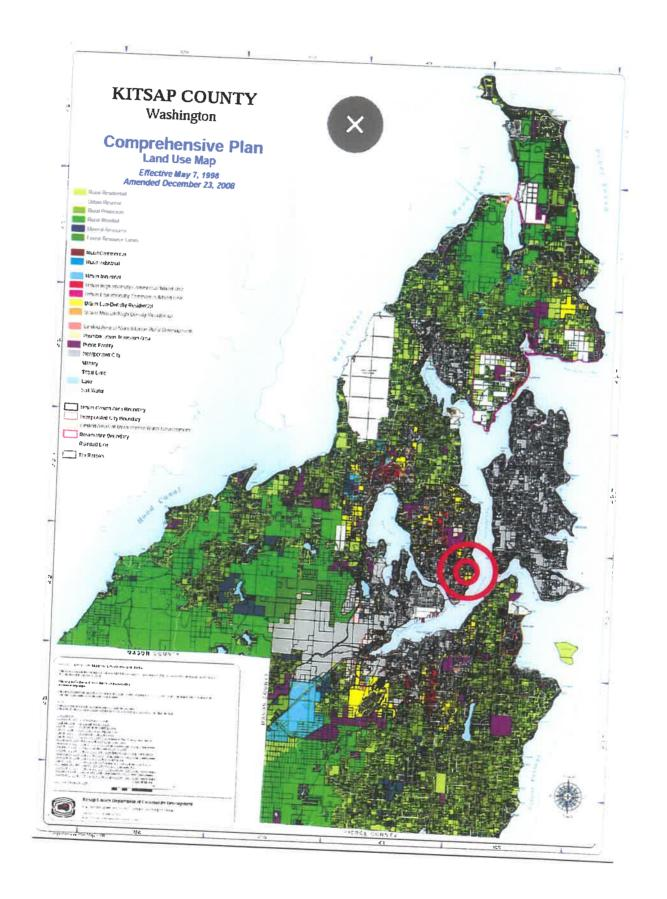
The information on these maps may have been over time without notice.

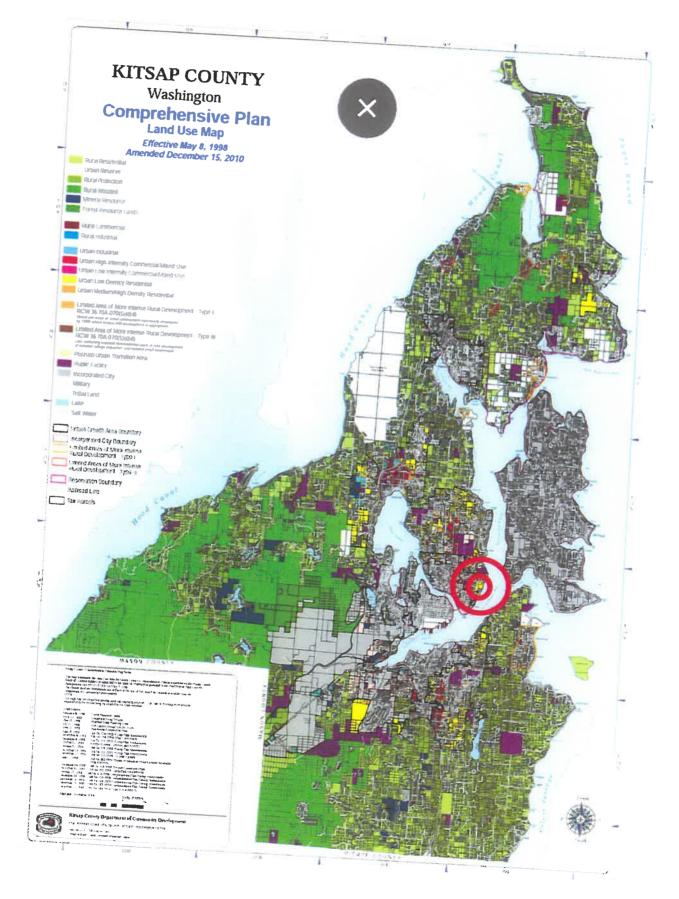


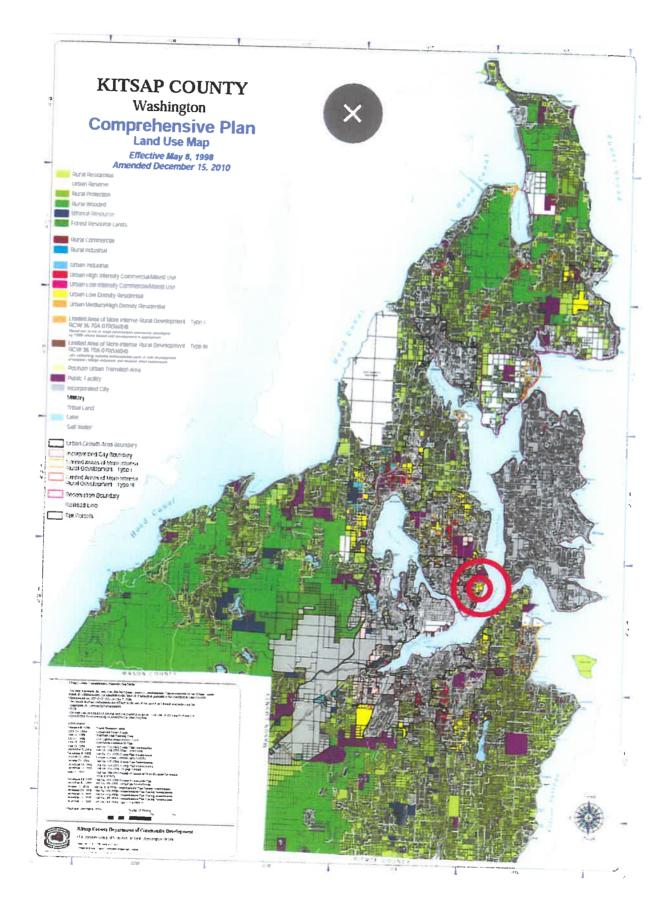


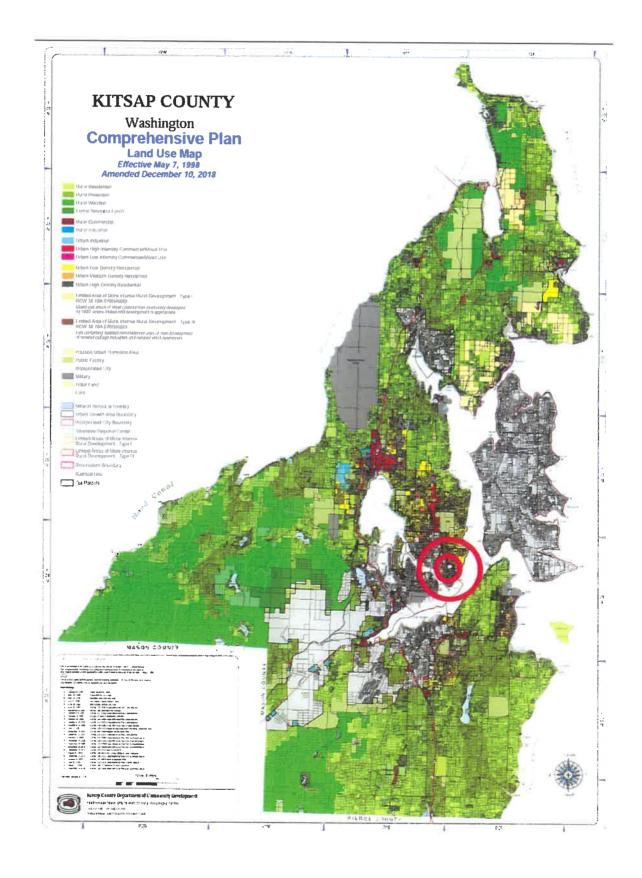


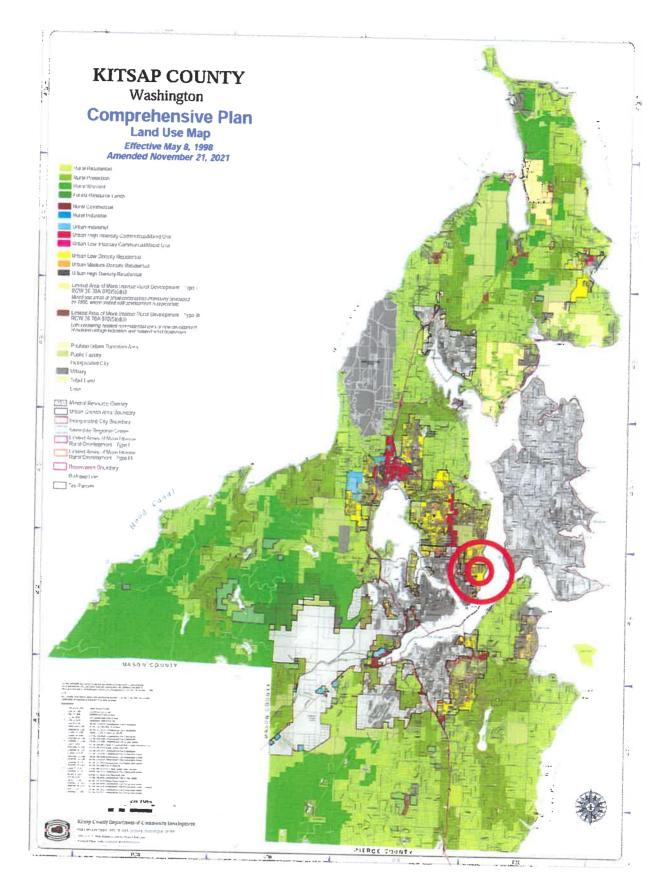












# Published for October 18 Council Meeting

## **ITEM 6A – Public Comments**

From: Sarah Palama-Hoffer <sarahpalama@gmail.com>

Sent: Thursday, October 12, 2023 10:31 AM

**To:** City Council <City.Council@ci.bremerton.wa.us>; Garrett Jackson

<Garrett.Jackson@ci.bremerton.wa.us>; Janelle Hitch <Janelle.Hitch@ci.bremerton.wa.us>; Ned Lever

<Ned.Lever@ci.bremerton.wa.us>; kwalters@kitsap.gov

**Subject:** Re: Fisher plat

Good morning and happy foggy Thursday.

As you already know, my husband Blake Hoffer and I have been emailing the council and engineers regarding this ever evolving plat. We live directly adjacent to the plat on Hillside drive N.E. and have lived in our home since 2010 and purchased the empty lot next to us in 2015 from our elderly neighbors that could no longer care for the property. When we moved into our home in 2010 our elderly neighbors, whom have both since passed away, told us that The Cheney family, the former owners of the property never wanted this property to be developed. So in 2016 when the county rezoned parcels in the area to UR due to steep slopes and changing landscape we had hopes that Cheney Senior's vision for this property would remain. But instead his children that inherited his property and wealth, petitioned to have the property remain urban low density. They sited that the property was unchanged and that neighbors were against rezoning. This is absolutely false. Everyone in our community and neighborhood know how much this property has changed over time due to excessive rain and severe heat and know putting 200 homes on this property would be incredibly dangerous. The documentation stated that the parcel had remained unchanged since 2012 and again, that's categorically false. The hillside which is designated critical area, has slowly been crumbling for the last decade. They also sighted in this appeal that the parcel is "surrounded by subdivisions highly developed at a much greater density" which is also false. Our home in particular is zoned as urban restricted (1-3/ac) and the council members that drove through enetai are likely aware it is urban restricted on that side as well. The county at that time must had believed the appeal was true because that particular plat remained urban low while all other surrounding properties were rezoned to urban restricted.

To be honest, this should had not happened in the first place because all of the soil density and steep slopes are the same on that plat so letting them keep the urban low zone feels dangerous. I will attach a picture of how the property surrounding is currently zoned as well as a link to the Cheney foundation paperwork I am referring to. I find this all mildly suspicious that the Cheney foundation fought so hard to keep that particular plat zoned for urban low while also putting the property up for sale in 2015. Personal opinion, they did this to make it more desirable to developers as the property close to this plat that is currently up for sale and zoned urban restricted is sitting untouched. The Cheney foundation then waited 3 years for the property to sell to the current owner, John Fisher who also recently acquired the Winslow Mall on Bainbridge island and is upheaving small businesses to "revitalize" the space.

I will also attach an article from the Kitsap Sun that was published in 2015 with information on the historical aspect of this property. It has a deep rooted history and the fact that there is potential it could become a subdivision makes my stomach ache as this has been such an important part of Bremerton's history for so long.

I listened in last night to the study session through zoom, my husband was in attendance but we had a sick child at home so only one of us could make it in person but I think Eric specifically had a comment that really stuck with me when he said "what are the ramifications of our choice 10 or 20 years down the road".

I really appreciate you all taking the time to hear us residence next week at the public hearing as we all know this is more than just approving potential sewer. Said extension would run through enetai creek with is documented to have salmon. I would be happy to have any one of you out to our home to see our community and why we are all fighting so hard for this incredibly diverse property to remain intact. Per your 2023 agenda, this project does not meet the criteria of affordable housing and certainly does not protect green space.

I only wish there was a way for the city to acquire this diverse property to help protect it for future generations, similar to the grand forest that is protected through a land trust on Bainbridge island. With all of its history, I would hope that would be worth something.

I honestly could go on and on but will save the rest of my thoughts for the hearing next week.

Have a wonderful rest of your week and we greatly appreciate all you do for our city.

Sincerely, Sarah Palama-Hoffer

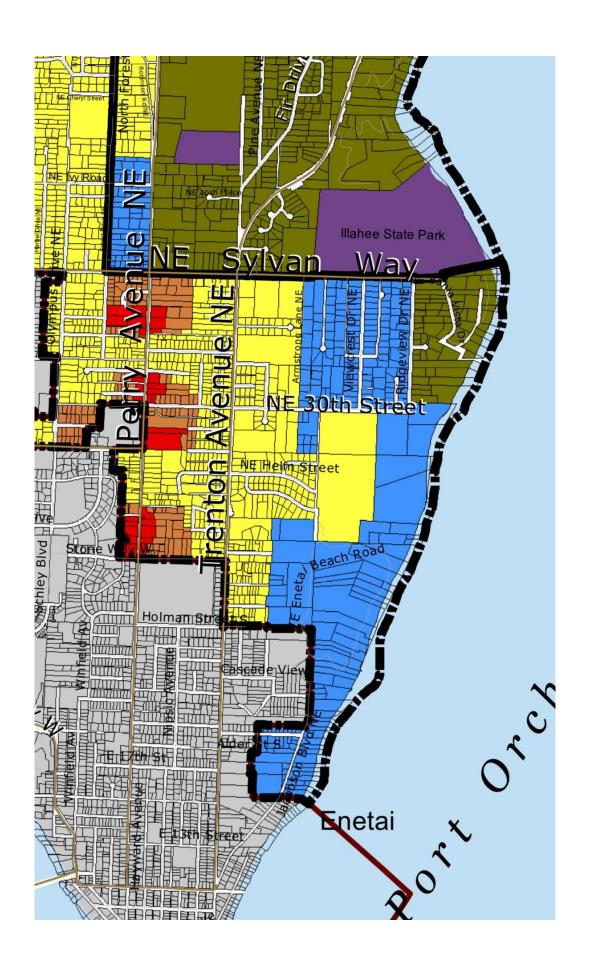
Cheney foundation rezoning document

http://compplan.kitsapgov.com/Documents/Cheney PC Hearing May 10 2016.pdf

Property historical data from Kitsap Sun

https://archive.kitsapsun.com/news/local/storied-enetai-property-on-sale-for-5-million-ep-1278293263-354474951.html

Blue is urban restricted and yellow is urban low density. This map does not include critical areas.



From: Karina Stone <karina.i.stone@gmail.com> Sent: Thursday, October 12, 2023 1:03 PM

To: City Council < City. Council@ci.bremerton.wa.us>

Subject: Opposition to Sewer Extension serving Fisher Property

Dear Councilmember Coughlin-

I am writing in opposition to the proposed City of Bremerton sewer extension to serve the un-annexed Fisher property located at the end of Keel, Helm & Rozewood area. The consideration of such an extension is irresponsible for the following reasons:

- The City has been unable to provide the annual and long-term maintenance cost for the sewer extension, pump station, and associated emergency storage.
- The City has been unable to provide the rate increases to City of Bremerton residents to cover the cost of
  the annual and long-term maintenance. City of Bremerton residents should not foot the bill for utility
  services to properties that are not annexed into the City.
- The Fisher property seeked annexation, however the surrounding community was overwhelmingly not in support of annexation. It does not appear the intent of the BMC to consider a non-contiguous parcel without majority community support and still consider extension of City utility services.
- The preliminary sewer plan schematically located a sewer pump station within critical areas. The plan failed
  to place the required 15,000 gallon emergency storage tank. When located in critical areas, failures of such
  systems would have catastrophic impacts to downstream neighboring properties. The allowance of the
  pump station and emergency overflow shall not be permitted in critical areas.
- The cost to surrounding County property owners to hook to sewer in such an event as a septic failure or an
  addition to a home would be a burden that many could not cover. The connection fees and installation of
  side sewer laterals (and in some cases individual e-one pumps) would be at minimum in the \$20k range for
  a single homeowner.

I urge the City council to closely consider the ramifications to not only City of Bremerton property owners, but also to the surrounding county parcels within the UGA, should this sewer line be provided to the Fisher property. Please take into account all of the items outlined above. Thank you for your consideration.

Sincerely, Karina Stone Manette Resident From: Brian Anderson <bri> spriananderson554@gmail.com>

**Sent:** Friday, October 13, 2023 8:47 AM

**To:** Jeff Coughlin <Jeff.Coughlin@ci.bremerton.wa.us>; City Council <City.Council@ci.bremerton.wa.us>;

Anna Mockler < Anna. Mockler@ci.bremerton.wa.us>

**Cc:** Greg Wheeler < Greg. Wheeler @ci.bremerton.wa.us>; Jordan Lewis < lewisjcnw@gmail.com>; Andrew

Sharman <andsha@gmail.com>; Orrin Koepke <Koepkeorrin@gmail.com>; David Albright

<david@dalbright.com>

**Subject:** Vote AGAINST request to extend city sewer in East Bremerton

Dear Bremerton City Council,

I am writing to urge you all to vote AGAINST the developer's request to extend the city sewer out into the urban growth boundary in East Bremerton.

If you have not already read the opinion piece in KitsapSun explaining why this would be a wrong decision, I strongly urge you to do so. <u>Link here</u>

This topic was already decided upon by Bremerton voters, and the resounding will of the people was against this.

I recognize there is a housing affordability issue; however, we are also in a climate crisis and clear-cutting 50 acres of old forest to make way for 200+ homes in a critical watershed is not the solution. Instead, I'd like to see more surface parking lots and abandoned buildings in Bremerton's core get converted into housing. Our community should be pro-density and walkability - not pro suburban sprawl.

As heat waves grow stronger and winter storms get more severe, these forested areas near our city will play more and more of a vital role in terms of climate resiliency. I truly hope you will consider all these factors and even go walk the proposed site to be developed before you vote to allow its destruction. These valuable natural spaces once gone are lost forever.

Sincerely, Brian Anderson D3 Resident From: Orrin Koepke <koepkeorrin@gmail.com>

**Sent:** Friday, October 13, 2023 9:17 AM

To: Brian Anderson <bri> spriananderson554@gmail.com>

**Cc:** Jeff Coughlin <Jeff.Coughlin@ci.bremerton.wa.us>; City Council <City.Council@ci.bremerton.wa.us>;

Anna Mockler < Anna. Mockler@ci.bremerton.wa.us>; Greg Wheeler

<Greg.Wheeler@ci.bremerton.wa.us>; Jordan Lewis <lewisjcnw@gmail.com>; Andrew Sharman

<andsha@gmail.com>; David Albright <david@dalbright.com>

**Subject:** Re: Vote AGAINST request to extend city sewer in East Bremerton

Agree, it's an exploitative and inappropriate development for the area.

-Orrin Koepke D3 Resident From: Donna Homan <dlhoman2@gmail.com>

Sent: Friday, October 13, 2023 9:51 AM

To: City Council <City.Council@ci.bremerton.wa.us>

**Subject:** Fisher Plat

Concerns with Fisher Plat

Donna Homan

TO: City Council

FROM: Donna Homan

DATE: Oct 13. 2023

RE: Fisher Plat

Let me start by saying there have been no letters sent to the public about this proposal. I just found out the day before the meeting. This affects all of us. Not only the hundreds of residents but also the forest land, wildlife, habitats and the environment. What about the proximity to the water? I addition to all of this, 189 lots will affect not only EMS and police services but schools, transportation, postal services and waste management.

One of the reasons we moved to Rozewood was for the quiet street and safety. As you know, an attempt was made in 2022 for annexation which failed.

I strongly do not think this proposal would be good for the public or the environment.

Thank you for your time.

Donna Homan

3010 Rozewood Dr

From: Donna Homan <dlhoman2@gmail.com> Sent: Monday, October 16, 2023 10:42 AM

**To:** City Council < City.Council@ci.bremerton.wa.us>

Subject: Re: Public Comments - Fisher Plat (Donna Homan)

Thank you. I'm also concerned about the animals and owls in the neighborhood. There are so many

factors with this proposal

Donna

From: Katie Herzog <a href="mailto:krherzog@gmail.com">krherzog@gmail.com</a>> Sent: Sunday, October 15, 2023 4:48 AM

To: City Council <City.Council@ci.bremerton.wa.us>

Subject: Enetai Beach development

I am a Bremerton resident and I am writing to voice my concern over the proposed Enetai Beach development. Besides the added stress and traffic to the neighborhood, demolishing more forest for this project is unconscionable and directly contradicts the city and county's stated climate resilience goals.

The neighborhood is livid over this plan, which will enrich outside developers while destroying what little forest we have left. Please take our voices into consideration.

Katie Herzog

From: David Gravenkemper <dgravenkemper@gmail.com>

**Sent:** Monday, October 16, 2023 1:48 PM

**To:** City Council < City.Council@ci.bremerton.wa.us> **Subject:** Stop City Council Resolution No. 3367

Dear Bremerton City Council Members,

I am part of a property ownership group at 2256 Enetai Beach Road. I am requesting that the city council stops Resolution No. 3367 - the Extension of Wastewater Utility Services to the Fisher Plat located within the East Bremerton Urban Growth Area.

The development in question is home to a delicate ecosystem that includes a salmon bearing creek (Enetai Creek), home to multiple bald eagles, home old growth trees, and home to many other diverse wildlife. The development calls for the building of 200 homes which would severely affect the current ecosystem. I am asking that you put a stop to Resolution No. 3367 - the Extension of Wastewater Utility Services to the Fisher Plat located within the East Bremerton Urban Growth Area. This is not a suitable location for urban development.

I am also requesting a copy of the environmental study completed for the Fisher development plan.

Please confirm receipt of this email and request for the environmental study.

Regards,
David Gravenkemper
11338 17th Ave NE
Seattle, WA 98125
dgravenkemper@gmail.com
206-552-3198

From: Stephanie Gravenkemper <s\_gravy@hotmail.com>

Sent: Monday, October 16, 2023 2:42 PM

**To:** City Council < City.Council@ci.bremerton.wa.us> **Subject:** Stop City Council Resolution No. 3367

Dear Bremerton City Council Members,

I am part of a property ownership group at 2256 Enetai Beach Road. I am requesting that the city council stops Resolution No. 3367 - the Extension of Wastewater Utility Services to the Fisher Plat located within the East Bremerton Urban Growth Area.

The development in question is home to a delicate ecosystem that includes a salmon bearing creek (Enetai Creek), home to multiple bald eagles, home old growth trees, and home to many other diverse wildlife. The development calls for the building of 200 homes which would severely affect the current ecosystem. I am asking that you put a stop to Resolution No. 3367 - the Extension of Wastewater Utility Services to the Fisher Plat located within the East Bremerton Urban Growth Area. This is not a suitable location for urban development.

I am also requesting a copy of the environmental study completed for the Fisher development plan.

Please confirm receipt of this email and request for the environmental study.

Regards, Stephanie Gravenkemper 11338 17th Ave NE Seattle, WA 98125 From: Jack Gravenkemper < jgravenkemper 04@gmail.com>

**Sent:** Monday, October 16, 2023 2:44 PM

To: City Council <City.Council@ci.bremerton.wa.us>

**Subject:** Cheney housing development

Dear Bremerton City Council Members,

I am part of a property ownership group at <u>2256 Enetai Beach Road</u>. I am requesting that the city council stops Resolution No. 3367 - the Extension of Wastewater Utility Services to the Fisher Plat located within the East Bremerton Urban Growth Area.

The development in question is home to a delicate ecosystem that includes a salmon bearing creek (Enetai Creek), home to multiple bald eagles, home old growth trees, and home to many other diverse wildlife. The development calls for the building of 200 homes which would severely affect the current ecosystem. I am asking that you put a stop to Resolution No. 3367 - the Extension of Wastewater Utility Services to the Fisher Plat located within the East Bremerton Urban Growth Area. This is not a suitable location for urban development.

I am also requesting a copy of the environmental study completed for the Fisher development plan.

Please confirm receipt of this email and request for the environmental study.

- Thank you for your time,

Jack Gravenkemper 401 E Dean Boulevard a207 206-552-1365 From: jaglady56@aol.com <jaglady56@aol.com>

Sent: Monday, October 16, 2023 3:01 PM

**To:** City Council < City.Council@ci.bremerton.wa.us> **Subject:** Stop City Council Resolution No. 3367

Dear Members of the Bremerton City Council,

I have been coming to 2256 Enetai Beach Road for 68 years, and I currently am part of the ownership of the property. I am against moving forward with the development of the Fisher Plat, and I am requesting that the city council stop Resolution No. 3367 - the Extension of Wastewater Utility Services to the Fisher Plat located within the East Bremerton Urban Growth Area.

The development in question is home to a delicate ecosystem that includes a salmon bearing creek (Enetai Creek), home to multiple bald eagles, home old growth trees, and home to many other diverse wildlife. The development calls for the building of 200 homes which would severely affect the current ecosystem. I am asking that you put a stop to Resolution No. 3367 - the Extension of Wastewater Utility Services to the Fisher Plat located within the East Bremerton Urban Growth Area. I believe that this is not a suitable location for this many home as the wildlife that lives here needs protection. I enjoy seeing the deer, eagles and heron.

I am also requesting a copy of the environmental study completed for the Fisher development plan. I believe a full environmental study is required before moving forward with any development of this property, and I am shocked and appalled that The council would move forward with this project without an environmental study in place.

Please confirm receipt of this email and request for the environmental study.

Regards,
Cathy Hatch-Daniels
1337 Lower Marine Dr.
Bremerton 98312
and
2256 Enetai Beach Road
jaglady56@aol.com
206-459-1094

From: Brock Logan <br/> Sent: Tuesday, October 17, 2023 6:45 AM

To: City Council <City.Council@ci.bremerton.wa.us>

Subject: Policy Exception for City Sewer Service to Fischer Plat

Bremerton City Council Members,

We write to urge that you not approve the requested policy exception to grant city sewer services to the proposed development of the Fischer project in the vicinity of Enetai Beach, Rosewood and Helm Avenues and East 30th Street in East Bremerton.

The people's representatives had sound reasons for prohibiting non-contiguous areas from being annexed into cities. For similarly valid reasons, the City of Bremerton has established, as a matter of policy, that it will not provide city utility services to areas outside of its boundaries. While the City Council, in its sole discretion, may approve an exception to this policy, doing so for this project, at least at this time, is not justified and should not be granted.

The distance between the parcels involved and existing City boundaries and utilities is too great to warrant such an exception. There is insufficient existing utility and transportation infrastructure to support such a development - a problem the City of Bremerton will likely inherit in the future. Without meaningfully addressing these issues, the complete lack of community support in the wider area to be impacted by the proposed extension argues strongly against this policy exception.

We understand that the City is currently considering only the determination of whether or not to approve an exception to existing City of Bremerton policy that would allow the extension of city sewer services to these parcels and that the City is not making decisions on the appropriateness of the proposed development, considering environmental impacts, addressing density and affordable housing issues, etc... Those considerations and decisions will made by Kitsap County. That said, the properties involved are in the Urban Growth Area and are likely to be incorporated into the City of Bremerton at some point in future. Therefore, the City has a vested interest in when and how this property should be developed and should, at the very least, consult and coordinate with the County to ensure that any development in this area is consistent with the City's and community's long-term interests and needs and is both responsible and sustainable.

As noted above, it is not a foregone conclusion that this property will be developed, at least not in the manner currently presented by the developer in its request for City of Bremerton sewer service. Kitsap County has not yet weighed in on what they might approve and under what conditions. Given the critical environmental concerns, such as unstable slopes, watershed, wetland and wildlife habitat factors involved, there is a lot to be considered. Sufficient time, study, community input and evaluation must be allowed before a decision such as this is made.

Now is not the time to abandoned well-reasoned City policy and rush through the approval of this request for sewer services. If this matter comes up for a vote, please vote "No."

Thank you.

Brock and Kim Logan Community Members

From: EDWARD DAVIS <davis13489@comcast.net>

Sent: Monday, October 16, 2023 7:48 PM

**To:** City Council < City.Council@ci.bremerton.wa.us>

**Subject:** We are opposed to the sewer system for the Fisher development

Our family owns a house on Enetai beach and we were alerted that the Fisher development has a proposal pending for a sewer system and ultimately 200 home development. Please do not approve this! The neighborhood would be changed forever and this would bring further concerns about erosion, water runoff and traffic.

**Edward Davis** 

2234 NE Enetai Beach Drive

From: Janna Krein <jannakrein@gmail.com> Sent: Tuesday, October 17, 2023 7:06 AM

To: City Council < City.Council@ci.bremerton.wa.us > Subject: Opposed to Enetai housing development

### Hello,

I am writing to express my opposition to the proposed Enetai Beach development, which will destroy much-needed habitat for our wildlife population while doing nothing to lower housing costs for our most vulnerable citizens. The neighborhood is universally opposed to this development, and because you represent the people of this neighborhood, it is your duty to reject it as well.

Thanks,

Janna Krein, Manette

From: Jeannie Gravenkemper <jgraccoon@comcast.net>

Sent: Monday, October 16, 2023 8:22 PM

To: City Council <City.Council@ci.bremerton.wa.us> Subject: Stop City Council Resolution No. 3367

To Bremerton City Council Members,

My maternal grandfather, Otto B. Rupp, bought our 2256 Enetai Beach Road property in April 1924. Five generations of the Rupp/ Hatch clan have spent summers and holidays there. I am requesting that the city council stops Resolution No. 3367-the Extension of Wastewater Utility Services to the Fisher Plat located within the East Bremerton Urban Growth Area.

The eco system of the plat area includes Enetai Creek which is a salmon bearing water, many Bald eagles and their nests, old growth Douglas Fir trees, deer, plus many more birds and critters that will no longer have habitat in which to live. Putting 200 homes in a development there is not a suitable location for urban development.

Please confirm receipt of this email.

Regards,
Jeannie Hatch Gravenkemper
2238 Waverly Way East
Seattle, WA 98112
Jgraccoon@comcast.net
206 724 1831

From: Olivia Rose Muzzy <orosemuzzy@gmail.com>

Sent: Tuesday, October 17, 2023 1:52 PM

**To:** City Council <City.Council@ci.bremerton.wa.us> **Subject:** Public comment re: Fisher Plat development

Dear members of the Bremerton City Council,

<u>Please do not extend city wastewater services to the Fisher Plat development in Enetai</u>. This area is a wildlife corridor and includes old growth forest. Once this natural resource is disturbed, there is no going back. To allow this step in development would be essentially approving clear cutting for some of our closest (and oldest) forests near the city limits, and to lose that would be an ecological travesty right here in our own community.

Olivia Muzzy 98310 resident From: Stephanie Vezina <stephanielvezina@gmail.com>

Sent: Tuesday, October 17, 2023 2:26 PM

To: City Council <City.Council@ci.bremerton.wa.us>

Subject: Enetai Development

### Dear City Councilmembers,

I am deeply concerned about the deforestation of this area. Based on the <u>parcel map</u> (see attached), these parcels are currently marked as having multiple critical areas, which include high to moderate erosion, streams (possible fish habitat), and Bald Eagle nests. Not only will development in this area lead to a significant loss of food and habitat for animals, but it will also have a lasting impact on continued soil erosion and depletion of groundwater levels - generating greater risks that will affect future generations, the land, and the environment.

While I agree we need an affordable housing solution, this is compounding problems. We need a better plan for affordable housing that is sustainable; a siloed approach is not serving us. We are in a housing crisis and the problem isn't just a lack of inventory, it's also economical - including unreasonable financing options, soaring prices, and the bidding process.

I've heard that the developer may be reimbursed for sewer connection fees when legacy homes are required to connect. Do you know if this is true?

Thanks for making space for public comments in this process for the Enetai community.

Sincerely,

Stephanie Vezina (she/her)

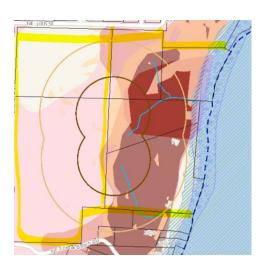
m: 360-250-0650

e: stephanielvezina@gmail.com

Schedule an appointment with me

Manette Real Estate Co. 1104 Pitt Ave. Bremerton, WA 98310

Search for your next at <a href="https://www.househunter360.com">www.househunter360.com</a>



From: Scott Ballinger <scott@pareto.net>
Sent: Tuesday, October 17, 2023 8:19 AM

To: City Council <City.Council@ci.bremerton.wa.us>; KWalters@kitsap.gov

**Subject:** Fisher development sewer connection

Hello,

I am writing to oppose the development of 200 new homes near our house in Enetai Beach. The increased traffic & pollution will negatively impact our neighborhood. The proposed sewer line extension serves no one but Mr Fisher, as evidenced by the resounding NO vote on annexation. This is an environmental issue. A safety issue. A neighborhood issue. Please consider these issues before allowing Mr Fisher to add 200 unwanted houses to our neighborhood.

Thank you, /Scott Ballinger 2234 NE Enetai Beach Rd 206 713 6006 (cell) From: Susan Ingham <sfingham@yahoo.com> Sent: Tuesday, October 17, 2023 5:24 PM

To: City Council < City. Council@ci.bremerton.wa.us>

Subject: Do Not Pass Resolution No. 3367 - the Extension of Wastewater Utility Services to the Fisher

Plat

Dear Members of the Bremerton City Council,

I am a property owner near the Fisher plat and am strongly opposed to Resolution No. 3367 - the Extension of Wastewater Utility Services to the Fisher Plat located within the East Bremerton Urban Growth Area. This area is a fragile ecosystem that includes Enetai Creek, a salmon bearing creek, as well as habitat for many animal species including bald eagles, ospreys, herons, otters, dear, seals and sea lions, and other diverse wildlife. There are also numerous old growth trees and other plant life that is crucial to maintain to support these species. The extension of wastewater utility services will have an extremely negative impact on this ecosystem and should NOT be allowed. Please do not pass Resolution No. 3367.

Thank you,

Susan Ingham 2256 NE Enetai Beach Road Bremerton, WA

and

2016 26th Avenue East Seattle, WA

From: Charles Warren <apias.lab@gmail.com> Sent: Tuesday, October 17, 2023 8:27 PM

**To:** City Council <City.Council@ci.bremerton.wa.us>

**Subject:** proposed Rozewood development

### Dear Bremerton City Council,

I am writing to you as a concerned citizen and property owner in opposition to the immediately-proposed sewer installation and construction of 200+ homes on what is currently forested buffer land adjacent to two small residential communities with dead-end road access: Rozewood and Enetai Beach.

It is unclear how the significant impacts of the sewer expansion and eventual development will be mitigated, or if that is even possible. The current forested area targeted for development is immediately upland of both steep upper-bank and low-bank waterfront, with limited current drainage and floodwater control. Storm drain and sewer overflow management will inevitably direct contaminated material into the drainage routes and onto the beach. The need for pump stations, impacts of failing septic systems, and costs shifting to surrounding properties and taxpaying communities are significant concerns.

As a utility provider, it is incumbent on the City of Bremerton to responsibly manage the timing and size of potential expansions, and carefully consider the impacts and mitigations for the existing community. Approval of the current proposed expansion is very premature, and until the many unanswered concerns about overall development density can be resolved the applications for significant expansion should be denied.

My family has owned property and various generations have lived in the Enetai Beach community for more than 120 years. We are just asking that there be some balance and consideration of the current residential density, and that this current sewer expansion not be approved until some overall concerns, such as those above, can be addressed.

Sincerely,

Charles Warren

From: Wendy Rexin <plannerwendy@gmail.com>

Sent: Tuesday, October 17, 2023 10:14 PM

To: City Council <City.Council@ci.bremerton.wa.us>

Subject: Enetai Development

### Hello,

I am curious to know if Bremerton has any guidelines for affordable housing units in new developments? The proposed Fisher property development in Enetai purportedly aids in minimizing suburban sprawl, but I wonder if there are any considerations for creating affordable housing as part of the proposed development? If not, it seems we are simply creating more expensive housing in a town whose real and desperate need is for affordable housing.

Thank you for your kindly consideration.

Wendy Rexin Enetai neighbor From: Frederick Ingham <fingham@yahoo.com> Sent: Tuesday, October 17, 2023 11:05 PM

To: City Council < City.Council@ci.bremerton.wa.us>

**Subject:** Resolution No. 3367

Re: Resolution No. 3367

### Dear City Council:

My family has owned property on Enetai Beach for over 100 years. We appreciate its serene natural beauty. It was with great dismay that I learned of a proposal to extend city sewer service into this undeveloped area to enable a residential development of up to 200 homes. This land is heavily forested, which protects the slope from erosion and the Sound from toxic runoff. If a host of new homes were built on this pristine land, there would be a significant increase in noise, crowding, erosion and runoff of petroleum products, rubber, and lawn chemicals into Puget Sound.

Furthermore, it seems that this developer, who recently attempted to get neighbors to agree to annexation by the City of Bremerton and lost nearly unanimously, is now trying to "end run" the process by establishing this hookup outside of a democratic process. We neighbors have an interest in preserving the unique environment of Enetai Beach, which protects Puget Sound and provides an oasis for wildlife and neighbors alike. A wealthy developer should not be able to destroy the character of a community without significant due process, review and community input.

Furthermore, it is my understanding that there has been no environmental impact assessment evaluating the potential risks of extending the sewer line and building up to 200 homes on this ecologically sensitive land. It would be irresponsible, (and potentially illegal?), for the Council to approve this sewer line extension and the consequent denuding of 50 acres of forest land and building 200 homes without a very thorough, deliberate and public review of the environmental implications of such a huge development. If I am incorrect, and such an environmental review has been done, please provide a link to it.

You are our only hope to protect our land, our environment, and the character of our community. If this hookup goes in, Fisher will doggedly pursue development to enrich himself at the expense of his neighbors, the environment and Puget Sound. The only purpose of this sewer hookup is to enable this oversized development. If you approve the one, you are guaranteeing the other will ultimately follow, which will forever alter the character of this special part of our community.

I implore you to vote NO on this resolution. Do not initiate the destruction of 50 acres of forestland in the heart of our community. This area is not appropriate for urban development and doesn't need a sewer hookup.

Fred Ingham 2256 Enetai Beach Road From: Micah Hutchinson <a href="mailto:hutchinsonmicah@gmail.com">hutchinsonmicah@gmail.com</a>

Sent: Wednesday, October 18, 2023 9:03 AM

To: City Council < City.Council@ci.bremerton.wa.us>

**Subject:** Proposed Fisher Development

Good morning, I am concerned about Bremerton's seeming support to provide sewer access to county lands which allows for development of excessively high density neighborhoods. This recent trend of high density development is alarming as it changes the face of our communities particularly as these developments tend to age poorly.

I further understand there are environmental concerns with privately maintained septic systems and do not think providing sewer access is a bad principle unto itself. However, the city providing utilities which allow developers to circumvent reasonable density stipulations in order to maximize profits to one entity while causing undue harm on the existing, mature forestland and communities in lieu of establishing a reasonable development plan is failing the future of our community.

Thank you for your consideration,

Micah Hutchinson

From: Jeff Coughlin < Jeff.Coughlin@ci.bremerton.wa.us>

Sent: Tuesday, October 17, 2023 10:15 PM

To: Sarah Palama-Hoffer <sarahpalama@gmail.com>

Cc: City Council <City.Council@ci.bremerton.wa.us>; Katie Walters <kwalters@kitsap.gov>

Subject: Re: Enetai/Fisher plat Instagram post by Jeff Coughlin

Hi Sarah,

I deeply appreciate all of your public input on this. Even though you are not a Bremerton resident, I am more than happy to respond to your input. Since you live in the County, I'm also CC-ing your County Commissioner Katie Walters.

As you note, I use my Council social media to alert my constituents to important items coming before Council because I value Public outreach and engagement. My social media has all comments disabled to ensure I comply with the Washington Public Records Act --- I have it essentially set up as a bulletin board. Users are free to share my posts and do with them what they will, but all comments on issues before Council are required to be e-mailed to the <a href="City.Council@ci.bremerton.wa.us">City.Council@ci.bremerton.wa.us</a> e-mail address to ensure they are properly recorded in the Public record.

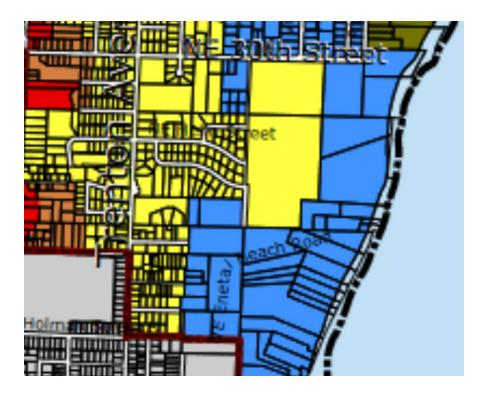
I wanted to highlight this issue because of the potentially far-ranging impacts that the Bremerton Council's decision may have, and because my City district (#3) is one of the two that are closest to it. The other district that is close is #2, represented by Councilmember Frey --- the two of us took a long tour of the area and surrounding neighborhoods the other week to ensure we are familiar with the area, which being in County is all outside our City districts that we are most familiar with. It is because of the potential far reaching impacts that the Bremerton Council decided at last Wednesday's Study Session to hold a Public Hearing this week to get more public input, and not take any action until at least two weeks from now.

• it is not deceptively complex.

By "deceptively complex" I was trying to convey that a seemingly "simple" decision of whether to provide Wastewater service or not, as was presented to Council, has long-ranging and significant impacts --- one that myself and the Council are taking seriously by taking our time on this issue to get all the facts on the table and public input heard.

A land owner is trying to build a subdivision on a piece of property zoned urban low even though it is surrounded by urban restricted. We would share hillside dr ne with this plat and while our property is flat and free of wetlands, it is zoned urban restricted, which it was rezoned to in 2016. This particular property was somehow able to remain urban low even though it is more greatly affected by environmental changes than our property. Clearly that is not on the city but I personally see that as a failure on the county when rezoning happens.

By my reading of the Kitsap County zoning map, the majority of land to the West of the parcel in question is also zoned Urban Low Density Residential, but I appreciate that your street on the NW corner of the parcel is zoned Urban Restricted. I would have to defer to Commissioner Walters and the County on any reasoning for the zoning.



•When you say "the county has it slated for development" do you simply mean it is slated for development at some point because it's within the urban growth area? Urban growth plans are written for areas that are meant to be annexed by the city within 20 years and this specific parcel and urban growth area is now sitting at around 30 years

By zoning this parcel Urban Low Density Residential, the County has intended this area to be developed according to the regulations of the Urban Low Density Residential Zoning.

• You mention the money you receive from the developer but fail to mention how much it will cost for the city to maintain it and failed to mention to your constituents that the potential of increased rates may also have to happen to help with maintenance fees.

By my best understanding, there would be no increase in cost to any Bremerton residents for maintenance of this extension, as the money paid by property owners for sewer service pays for the maintenance. And since there would actually be a 50% rate increase for users not in City limits, my understanding is that the City would profit from this.

• You also mentioned increasing our local housing supply is desperately needed. I partially agree with this statement but think that AFFORDABLE HOUSING is what is desperately needed. In order to recoup cost, this subdivions in no way would be affordable housing. And according to the Comprehensive plan update 2044 from tonight, it sounds like the city is more interested in building dense housing in already dense areas of town. This subdivision also strongly goes against Washington legislation rcw 36.70A.020 Nearly all increases in any housing supply reduce the cost of housing across all economic levels, but I too deeply agree we need affordable-rate housing, and I have supported many updates to Bremerton's zoning in the past several years to enable increased density and support missing middle housing. There has not yet been, by my knowledge, any indication on the price of homes in this parcel should it be developed, but I would be interested to learn that, although to conform with Urban Low Density Residential, it's nearly guaranteed these will not be luxury homes. This area is in the County, so none of the city goals apply to it, and I defer to Commissioner Walters and the County on any County comprehensive planning and how it

relates to RCW 36.70A.020.

•I think it's fair to say that this is surrounded by neighborhoods but that is only a shred of an assessment of this area. It is forested HISTORICAL property, part of old Bremerton that existed before any of us were born. Home to native wildlife including but not limited to deer, owls, a bear and a pack of coyotes This is why I pointed out to folks that this is a forested area, and why, even though I have no control over the zoning and development of this area, I genuinely am taking this request before the Bremerton Council seriously. There are many areas north of Manette and along the 303 corridor that have been developed with a loss of local forest.

If it weren't for the efforts of Councilmember Younger and past Councils to enact a Bremerton ordinance that required these decisions to extend sewer service outside City limits to come before Council, it is extremely likely that sewer usage would have already been granted without any public input or involvement.

- Yes this project could continue with septic. While the information was not easily accessible on the Kitsap county website, it appears pierce county requires a minimum of 12,500 square feet per septic system which would cut his density down to less than half of any of his development options and would not even put him anywhere close to urban low density. Thank you --- one of the outstanding questions that Council raised at last week's study session that we want to have resolved before any vote is taken is the requirements of septic systems in Kitsap County, along with the potential environmental impacts of septic systems.
- I as a highly impacted resident understand that these battles will be ongoing in the urban growth area and while I do appreciate you understand that this decision is impactful, I Hope you understand that 100s of current resident in the uga and surrounding areas will be greatly impacted by your choice. Members that have been part of this community for decades. This will set precedent for similar choices you make in the future that could also affect our ever dwindling green space.

I do. It's again why I suggested Council take this slow, gather as much Public input as possible, and get all the facts on the table and questions answered before making this decision.

I very much look forward to you attending the Council meeting Wed. and hearing your input in-person, and would be happy to chat with you before or after as time allows. And encourage you to also have conversations with Commissioner Walters, who I will also be looking to for input on this decision.

Cheers, Jeff

--



This e-mail and further communication may be subject to public disclosure, if requested under the Washington Public Records Act (RCW 42.56).

**From:** City Council < <u>City.Council@ci.bremerton.wa.us</u>>

Sent: Tuesday, October 17, 2023 5:44 PM

**To:** Jeff Coughlin < <u>Jeff.Coughlin@ci.bremerton.wa.us</u>>

**Subject:** FW: Enetai/Fisher plat Instagram post by Jeff Coughlin

Attn: Council President Coughlin

From: Sarah Palama-Hoffer <sarahpalama@gmail.com>

**Sent:** Monday, October 16, 2023 9:26 PM

**To:** City Council < <u>City.Council@ci.bremerton.wa.us</u>> **Subject:** Enetai/Fisher plat Instagram post by Jeff Coughlin

### Hello and good evening.

A friend within Jeff Coughlin's district alerted me to a post he made on Instagram regarding the proposed sewer extension to the urban growth area. While I appreciate him engaging with some of the city dwellers that follow him on social media, I find it a bit discouraging that not only was commenting turned off on that post(and it seems all other posts) but also the post was riddled with misinformation.

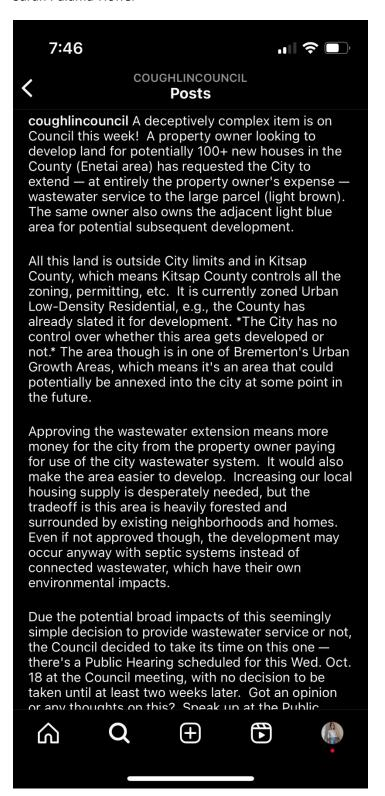
- it is not deceptively complex. A land owner is trying to build a subdivision on a piece of property zoned urban low even though it is surrounded by urban restricted. We would share hillside dr ne with this plat and while our property is flat and free of wetlands, it is zoned urban restricted, which it was rezoned to in 2016. This particular property was somehow able to remain urban low even though it is more greatly affected by environmental changes than our property. Clearly that is not on the city but I personally see that as a failure on the county when rezoning happens.
- •When you say "the county has it slated for development" do you simply mean it is slated for development at some point because it's within the urban growth area? Urban growth plans are written for areas that are meant to be annexed by the city within 20 years and this specific parcel and urban growth area is now sitting at around 30 years
- You mention the money you receive from the developer but fail to mention how much it will cost for the city to maintain it and failed to mention to your constituents that the potential of increased rates may also have to happen to help with maintenance fees.
- You also mentioned increasing our local housing supply is desperately needed. I partially agree with this statement but think that AFFORDABLE HOUSING is what is desperately needed. In order to recoup cost, this subdivions in no way would be affordable housing. And according to the Comprehensive plan update 2044 from tonight, it sounds like the city is more interested in building dense housing in already dense areas of town. This subdivision also strongly goes against Washington legislation rcw 36.70A.020
- •I think it's fair to say that this is surrounded by neighborhoods but that is only a shred of an assessment of this area. It is forested HISTORICAL property, part of old Bremerton that existed before any of us were born. Home to native wildlife including but not limited to deer, owls, a bear and a pack of coyotes
- Yes this project could continue with septic. While the information was not easily accessible on the Kitsap county website, it appears pierce county requires a minimum of 12,500 square feet per septic system which would cut his density down to less than half of any of his development options and would not even put him anywhere close to urban low density.
- I as a highly impacted resident understand that these battles will be ongoing in the urban growth area and while I do appreciate you understand that this decision is impactful, I

Hope you understand that 100s of current resident in the uga and surrounding areas will be greatly impacted by your choice. Members that have been part of this community for decades. This will set precedent for similar choices you make in the future that could also affect our ever dwindling green space.

I very much look forward to the upcoming meeting on Wednesday. I'm really proud of our community and we have spent years showing up for one another.

I promise you will hear less from me at some point this year but I feel it very necessary to speak up for our aging neighbors that cannot make it to the meetings and for the ones that find the internet difficult to navigate. I'll try my best to keep my comments to 3 minutes on Wednesday. I tend to talk really fast. Have a great week and we will all see you Wednesday.

Sarah Palama-Hoffer



From: Sarah Palama-Hoffer <sarahpalama@gmail.com>

**Sent:** Wednesday, October 18, 2023 10:28 AM **To:** City Council < City.Council@ci.bremerton.wa.us>

Subject: Public comment for tonight

I have written and re written my public comment for tonight countless times and the tightest time I can get it to is 3 minutes 30 seconds. In the event I get my time get cut off, I wanted the council to have my full written comments from tonight.

Sincerely, Sarah Palama-Hoffer

### Hello and good evening council,

I want to start by saying thank you to all of our neighbors and members of this community that have shown up in person and to those tuning in through zoom in opposition to this overhaul of the urban growth area and building of an entirely new city sewer system outside of city limits near critical areas. My name is Sarah Palama-Hoffer and my family and I are residents on hillside drive NE, directly across from the fisher plat. We have resided at this address since 2010 and purchased the empty lot next to our home in 2014 when our elderly neighbors were no longer able to maintain it. In 2016 both of our properties were rezoned from urban low density to urban restricted due to steep slopes and the physical characteristics of our properties. A portion of homes off of 30th, part of enetai beach road and portions of the properties now owned by the fishers were also rezoned to urban restricted due to the same changes. The previous owner of this plat appealed the counties decision to rezone the now fisher plat in question stating the property was unchanged since the last assessment in 2012. I am assuming the county allowed this appeal to proceed under the guise that it was in the urban growth area and could potentially be developed in the future. At the time, this parcel was up for sale, along with an adjacent property in enetai. While I cannot place the blame on any specific aspect of how this property was able to retain its urban low zoning, I do believe the county has a duty to confirm the zoning is appropriate for this area before the city approves a sewer build. Steep slopes, characteristic changes, and wetlands need to be addressed. In the almost 8 years it has been since the surrounding areas were rezoned, we have seen countless mudslides and temperatures over 100 degrees and under 15 degrees. There is absolutely no way this plat has been unchanged in that period of time. Making the choice to simply approve an entirely new sewer to be put in before any other assessments have been made would be reckless. It's frustrating as a resident of this community to watch the city and county pass the buck back and forth on what should be done first. We hear "it's the counties decision " when we hear from the city. Then we hear from the county "oh that's a city decision" so you can understand how that makes us residents feel. Like we have absolutely no representation. If the only representation we get is this 90 minute public meeting, it feels almost inappropriate to give the city full control on approving CITY sewer to a property that has no definite plans to absorb into the city soon. We as a community already expressed our thoughts on annexation less than two years ago as it was an overwhelming no from the neighborhood. to think we will be forced to accept city lines on our property feels like our neighborhood is being sold to the highest bidder. And feels like we don't even get a choice. Busses don't come down the urban growth area so this in no way would be accessible to those riding public transportation, roads and sidewalks are built to county standards and would put a further strain on ems and fire services.

I'm a believer in change and know in order for our community to grow, we need housing but we cannot fail to protect our counties green space and this development in no way would support the councils agenda to add affordable housing to our community. This is a for profit subdivision being built by a developer who does not even live in our community. According to an article published in the island wanderer the fishers split their time between Bainbridge island and London. They recently acquired The Winslow mall and have been drastically changing the small town charm of downtown Bainbridge. Please vote knowing how greatly this will affect our community and neighbors already living around and in the urban growth area. Those with jobs in our community, shopping at our local groceries stores, supporting local business in Bremerton, with children in our school districts and families that have cherished this city and community for many years. Thank you.

From: James Warren <jbwarren08@gmail.com>
Sent: Wednesday, October 18, 2023 1:27 PM
To: City Council <City.Council@ci.bremerton.wa.us>

Subject:

Dear Bremerton City Council,

I am writing to you as a concerned citizen and property owner in opposition to the immediately-proposed sewer installation and construction of 200+ homes on what is currently forested buffer land adjacent to two small residential communities with dead-end road access: Rozewood and Enetai Beach.

It is unclear how the significant impacts of the sewer expansion and eventual development will be mitigated, or if that is even possible. The current forested area targeted for development is immediately upland of both steep upper-bank and low-bank waterfront, with limited current drainage and floodwater control. Storm drain and sewer overflow management will inevitably direct contaminated material into the drainage routes and onto the beach. The need for pump stations, impacts of failing septic systems, and costs shifting to surrounding properties and taxpaying communities are significant concerns.

As a utility provider, it is incumbent on the City of Bremerton to responsibly manage the timing and size of potential expansions, and carefully consider the impacts and mitigations for the existing community. Approval of the current proposed expansion is very premature, and until the many unanswered concerns about overall development density can be resolved the applications for significant expansion should be denied.

My family has owned property and various generations have lived in the Enetai Beach community for more than 120 years. We are just asking that there be some balance and consideration of the current residential density, and that this current sewer expansion not be approved until some overall concerns, such as those above, can be addressed.

Sincerely,

James Warren

From: Blake Hoffer <br/>
Sent: Wednesday, October 18, 2023 8:39 AM<br/>
To: City Council <City.Council@ci.bremerton.wa.us><br/>
Cc: Janelle Hitch <Janelle.Hitch@ci.bremerton.wa.us>

Subject: Re: Public Comments - Fisher Plat Project (Blake Hoffer)

### Good morning-

I have been working on my public comments for the meeting this evening and it appears I have too much to say to stay within the three minute time limit. Is there a way to suspend the time limit for my comments or beg/borrow time from other community members? I will copy my full statement below in hopes of getting the full text included in the documented public comments. I have reduced the comments considerably in an effort to get under the three minute limit (I've gone from over ten minutes to just over five minutes), but a further reduction would be required. Reducing much more will miss valuable points that the public needs to hear tonight.

Here are my full, unreduced comments for your consideration:

My name is Blake Hoffer and I have lived in my home which is bordering what is now the Fisher plat since 2010. I have already sent the City several emails containing a lot of concerns I have with the proposed wastewater extension and I am sure to speak tonight on at least some similar themes, as well as others, so this will not entirely be a repeat of those emails. I trust the Council has been provided with my emails and has read them.

I attended the study session for this proposal last week and some of the statements from the Council have really resonated with me. First, it was stated that people who currently have septic that could fail in the future would feel pretty lucky if this wastewater extension is provided so they can just hook up to the City's system. While I will not discount this experience entirely because I am sure it can and does happen, I will offer an alternative viewpoint. First, I would like to point out that if City sewer was such a widespread relief for the public, then it would seem the mandate to require anyone in close proximity to hook up to it at some point is unnecessary. In my particular situation, my property borders the proposed development area and should my septic fail, I would undoubtedly be required to hook into the City's system. However, a portion of my property is reserved from development so that I have space available should my septic fail and I need a new one. Being required to hook into the City's system, even if it is more economical to simply install a new septic system is a very real concern for me. Additionally, there are other circumstances that may also force us to hook up to the City's system, like an addition to our house. This is something my wife and I have been planning and saving for for several years. To find out that we need to save a quite large additional sum of money to execute our long planned addition and move it several more years into the future is again a very real concern for me. To summarize this point bluntly, I do not need City sewer and I do not want City sewer.

A couple other items discussed during the study session that have stuck with me were first the opinion that the Council should put blinders on to ignore every aspect of this wastewater extension request and merely focus on how the City engineering staff performed preliminary calculations and the City's wastewater system was determined to be adequate to accept the expected additional loading from the proposed development. As an engineer myself, I understand the urge to just go with the numbers and take this very narrow viewpoint, however I

wholeheartedly disagree with it. This wastewater extension request has huge ramifications that demand the Council to take a much wider viewpoint and consider all the consequences of an approval to this request. I was somewhat relieved to hear later in the study session that Bremerton Municipal Code 15.03.040, the code governing this wastewater extension request, was created to be a mechanism to stop developers from always being able to connect to the City's wastewater system. In essence, this code mandates the Council to review the full picture and circumstances, not merely leave this a rubber stamp process after preliminary calculations by City engineers. This is where we find ourselves today, with the community helping to provide opinions and details about this request not from the viewpoint of a developer financially incentivized to push this request through, but from the viewpoint of the surrounding community that will be left behind to live with the consequences of any development, should it be approved.

The last piece of information from the study session that I would like to comment on was the statement by the City engineers regarding the expectation for the City to generate \$250,000 per year from user fees for the proposed development. City engineers made no mention of any cost the City will surely incur due to new equipment/systems and increased demand on existing infrastructure (e.g. increased operation and maintenance costs, the potential to need additional staffing, any impact this new obligation could have on rate payers within City limits, etc.). This statement appeared to lack the required information and any proof of thorough consideration to make such a claim.

As I said earlier, I have lived in the surrounding neighborhood since 2010 and my wife and I have lived through several phases of life in our house. We started out just the two of us, but then soon after moving in, we added two dogs to our home. Incrementally, we also added two children to our family and this community has been a part of their entire lives. I started working at Puget Sound Naval Shipyard in 2006, but in 2014, I moved to a new position with the Federal Aviation Administration (FAA). To avoid any ethics issues, let me state that what I have written is my own personal position and does not reflect any FAA policy. I really enjoy my job and I would like to keep it. The offices for this new position were in Renton at the time, so being faced with a considerable commute, my wife and I considered moving for the first time. In the end, we decided our roots ran too deep in our home and community to move, so I found a vanpool and got used to commuting. My position with the FAA requires frequent travel for extended periods of time. Knowing my family has a community they can rely on if something adverse should happen while I am away is a big deal to me. Being part of a small community that watches out for each other, shovels driveways for each other if we receive snow, checks in if it has been any abnormal length of time since we have seen each other is a big deal to me. Worrying about my kids getting hit by one of the 400 new vehicles making one of the 2,000 predicted end trips per day on streets not designed for this amount of traffic is a big deal to me. This entire community would be negatively impacted if the development is allowed to be built at the proposed density. in no small part because a wastewater extension request is approved by the Council. Make no mistake, a vote in favor of this proposed wastewater extension is a vote in favor of developing this untouched wilderness area to the maximum extent possible, no matter the consequences on nature and the surrounding communities.

I think it is fair to say that without an approved wastewater extension request, any development of the Fisher plat would look much different, specifically the number of homes would need to be drastically reduced. Not denied entirely, but reduced. So, why is the development proposing such high housing densities, housing densities much higher than the surrounding communities? That answer must be based in profit. I understand that profit is not always bad, in some cases portions of profit can go to funding new research that the world desperately needs. But, this is

not that kind of profit. This profit is the old fashioned kind. The kind where nature and local communities are irreparably harmed, while a select few individuals reap the rewards. In one interview the property owners gave in support of a business they own on Bainbridge Island, the owners stated they split their time between Bainbridge Island and London. So in this case, these select few individuals reaping the rewards are not even part of the local community. They will not be faced with any long term negative consequences of this development.

As a dedicated civil servant my whole professional career up to today (and hopefully my entire career), I can say that I take pride in knowing society gets to benefit from my work. I will never have millions of dollars available in my budget to buy large properties, but I can live with that. I also find myself uplifted when I read about emerging evidence showing that current job seekers are looking into company values to see if they match their own when they are contemplating job offers or looking where to apply. This can be a strong tool for changing how society operates and adds new considerations in the profit equation. I do not know any of the Council members personally, so I can only guess at what your core values may be. Since each of you represent the community, I can hope that at least some of our core values are similar. I have reviewed the 2023 City Council Goals and Priorities and I certainly see some common ground between our values. What I do not see is anything supporting a development like this proposal represented anywhere on that document. This development is definitely not going to support affordable housing and it will not build what the Council defines as "Missing Middle Housing". In fact, I would argue the proposed development directly conflicts with some of the Council's Goals and Priorities, specifically developing policies that encourage environmental stewardship as one example.

In closing, I would like to summarize by saying that there are ample reasons for the Council to vote against the requested wastewater extension. Bremerton Municipal Code 15.03.040 puts this decision on the Council, so now we, the impacted community, ask the Council to see the negative consequences of approving this wastewater extension request far outweigh any supposed benefits and vote against this proposal.

Blake Hoffer

# Published for October 11 Study Session

# **ITEM A5 – Public Comments**

From: Janelle Hitch < Janelle. Hitch@ci.bremerton.wa.us>

**Sent:** Friday, October 6, 2023 2:14 PM **To:** Blake Hoffer <br/>blakejhoffer@gmail.com>

Cc: City Council <City.Council@ci.bremerton.wa.us>

Subject: RE: Fisher Plat Project

Good Afternoon,

Thank you for your message. I have copied the City Council to inform them on the community interest in this matter.

The owners of the Fisher Property have requested wastewater service for the proposed development. The property is outside City Limits but withing the East Bremerton Urban Growth Area (UGA) which is a designated wastewater service area. The City's 2014 Wastewater Comprehensive Plan Update can be found at: <a href="https://www.bremertonwa.gov/DocumentCenter/View/1972/2014-Wastewater-Comprehensive-Plan-PDF?bidId="https://www.bremertonwa.gov/DocumentCenter/View/1972/2014-Wastewater-Comprehensive-Plan-PDF?bidId="https://www.bremertonwa.gov/DocumentCenter/View/1972/2014-Wastewater-Comprehensive-Plan-PDF?bidId="https://www.bremertonwa.gov/DocumentCenter/View/1972/2014-Wastewater-Comprehensive-Plan-PDF?bidId="https://www.bremertonwa.gov/DocumentCenter/View/1972/2014-Wastewater-Comprehensive-Plan-PDF?bidId="https://www.bremertonwa.gov/DocumentCenter/View/1972/2014-Wastewater-Comprehensive-Plan-PDF?bidId="https://www.bremertonwa.gov/DocumentCenter/View/1972/2014-Wastewater-Comprehensive-Plan-PDF?bidId="https://www.bremertonwa.gov/DocumentCenter/View/1972/2014-Wastewater-Comprehensive-Plan-PDF?bidId="https://www.bremertonwa.gov/DocumentCenter/View/1972/2014-Wastewater-Comprehensive-Plan-PDF?bidId="https://www.bremertonwa.gov/DocumentCenter/View/1972/2014-Wastewater-Comprehensive-Plan-PDF?bidId="https://www.bremertonwa.gov/DocumentCenter/View/1972/2014-Wastewater-Comprehensive-Plan-PDF?bidId="https://www.bremertonwa.gov/DocumentCenter/View/1972/2014-Wastewater-Comprehensive-Plan-PDF?bidId="https://www.bremertonwa.gov/DocumentCenter/View/1972/2014-Wastewater-Comprehensive-Plan-PDF?bidId="https://www.bremertonwa.gov/DocumentCenter/View/1972/2014-Wastewater-Comprehensive-Plan-PDF?bidId="https://www.bremertonwa.gov/DocumentCenter/View/1972/2014-Wastewater-Comprehensive-Plan-PDF?bidId="https://www.bremertonwa.gov/DocumentCenter/View/1972/2014-Wastewater-Comprehensive-Plan-PDF?bidId="https://www.bremertonwa.gov/DocumentCenter/View/1972/2014-Wastewater-Comprehensive-Plan-PDF?bidId="https://www.bremertonwa.gov/DocumentCenter/View/

To provide wastewater service to the Fisher Plat, an extension of service would be required to be designed, installed, and funded by the developer if the City Council agrees to provide service. The constructed sewer main and pump station would be transferred to the City for operation and maintenance. The developer has provided a Sanitary Sewer Capacity Analysis (attached) completed by Team4 Engineering with a conceptual design for the extension. The proposed system is designed to include a contributing area beyond the proposed plat boundary so that property owners in the vicinity could connect to the service if needed in the future.

Attached is a copy of our standard Outside Utility Agreement per your request.

Sincerely,

Janelle Hitch, P.E.

Managing Engineer – Development

Public Works & Utilities – Engineering
(360) 473-5285

Janelle.hitch@ci.bremerton.wa.us



From: Blake Hoffer < blakejhoffer@gmail.com > Sent: Wednesday, October 4, 2023 9:46 PM

To: Janelle Hitch < Janelle. Hitch@ci.bremerton.wa.us >

**Subject:** Fwd: Fisher Plat Project

Please see email below.

Blake Hoffer

----- Forwarded message -----

From: Blake Hoffer < blakejhoffer@gmail.com >

Date: Wed, Oct 4, 2023 at 8:33 PM

Subject: Fisher Plat Project

To: <<u>mark@team4eng.com</u>>, <<u>tim@team4eng.com</u>>
CC: Garrett Jackson <Garrett.Jackson@ci.bremerton.wa.us>

### Good evening-

I am writing to inquire about the subject development project in Kitsap County. It is my understanding that the local survey to annex the project property, as well as the surrounding area, into Bremerton failed to yield the developer's desired result. Other attempts to force the annexation have also failed, so now it is up to the Bremerton City Council to subvert the will of the community and potentially provide utilities to support the development of the property.

Reading through Bremerton Municipal Code 15.03.040, providing utilities in this manner would only be allowed if the City Council determines it is necessary or appropriate due to the previous failed annexation efforts. On what grounds is the developer basing the necessity of this utility connection that would be an exception to general policy per the previously mentioned code? Additionally, per the code, in order to receive the City of Bremerton utility service, the property owner must execute an Outside Utility Agreement with the City. Can you please share this agreement? Can you also please share any plans of feasibility? From my understanding of the developer's plan, the development will require a pump station and long connection runs to existing City lines. If the development is not annexed into Bremerton, who pays to install, operate, and maintain these systems? Furthermore, as a property owner adjacent to the development area, how am I affected by Bremerton Municipal Code 15.03.050? This property development plan appears to directly impact my neighbors and me in many negative ways.

Blake Hoffer

# SANITARY SEWER CAPACITY ANALYSIS

## **PERRY AVE**

BETWEEN

NE RIDDELL RD & E 18<sup>™</sup> ST

FOR

**ENETAL - FISHER PLAT** 

LOCATED IN NW1/4, SEC. 7, TWP. 24 N., RGE. 2E., W.M.

**Assessor Account Numbers:** 

072402-2-107-2007, 072402-2-104-2000, 072402-2-108-2006

KITSAP COUNTY, WASHINGTON

Prepared
September 12, 2023

Prepared for

### JOHN AND SHAWNA FISHER

6964 Wing Point Rd NE Bainbridge Island, WA 98110 (808) 620-7027



Prepared by

**TEAM4 ENGINEERING** 

5819 NE Minder Rd Poulsbo, WA 98370 (360) 297-5560



# **Table of Contents**

l.	I	ntroduction	. 1
II.	F	Project Location	. 1
III.	F	Proposed Design Flows	.2
	В.	Contributing Area Proposed Design Flows Recommended Design Flows	.4
IV.	E	Baseline Data	.5
		Baseline Service Areas and Flows  Baseline Flow Data	11 11
		SSA Model of Baseline Data	13 13 13
V.		Force Main Route Alternatives	
•.	A. B. C. D.	Route 1: NE 30th Street & Perry Avenue	14 15 16 17
VI.	А. В.	Perry Avenue Sanitary Sewer Capacity Analysis	18 18
	A. B. C. D.	Pump Station Sizing  Wet Well  Electrical Service  Force Main Pipe Size  Pump Sizing	19 19 19 20
VII	I. (	Conclusions and Recommendations	20

# **Appendicies**

Appendix A	Pre-Submittal Report BP21 00148
Appendix B	City of Bremerton Engineering Department Contributing Area Request
Appendix C	Baseline Flow SSA Analysis – Minimum Density
Appendix D	Baseline Flow SSA Analysis - Average Density
Appendix E	Baseline Flow SSA Analysis - Maximum Density
Appendix F	Baseline + Pumping Station Flow SSA Analysis - Maximum Density
Appendix G	Force Main Sizing Check
Appendix H	Wet Well, Force Main, Pump Sizing, and Pump Curve

# **List of Figures and Tables**

<u> </u>	
Figure 1 – Vicinity Map	1
Figure 2 – Trenton Sewer Basin and Total Contributing Area	2
Figure 3 – Contributing Area	3
Figure 4 – Perry Ave Sanitary Service Basin NE Riddell Road to E 18th Bypass	5
Figure 5 – MH#2 Zoning	6
Figure 6 – MH#12 Zoning	7
Figure 7 – MH#13 Zoning	7
Figure 8 – MH#14 Zoning	8
Figure 9 – MH#15 Zoning	8
Figure 10 – MH#16 Zoning	8
Figure 11 – MH#17 Zoning	9
Figure 12 – MH#18 Zoning	9
Figure 13 – MH#19 Zoning	9
Figure 14 – MH#20 Zoning	10
Figure 15 – MH#21 Zoning	10
Figure 16 – Bremerton GC Zone Density	11
Figure 17 – Route 1 – Plan & Profile	14
Figure 18 – Route 2 – Plan & Profile	15
Figure 19 – Route 3 – Plan & Profile	16
Figure 20 – Route 4 – Plan & Profile	17
Table 1 – Proposed Pumping Station Flows by Area and Density	4
Table 2 – Baseline Flows	12
Table 3 – Summary of Results	18
Table 4 – Force Main Pipe Size	19

### I. INTRODUCTION

As discussed in pre-submittal conference between the property owners and the City of Bremerton (City), the proposed project is to include an approximately 189 lot subdivision. A summary of the topics discussed has been recorded in Pre-Submittal Report BP21 00148 (BP148). The full report is provided in Appendix A.

BP148 states a study and report are required before the City can make a determination about the sanitary sewer utility availability. As requested in BP148 page 3, this report addresses the following topics:

- Contributing Area
- Pump Station Sizing
- Sanitary Sewer Capacity Perry Avenue

This report has been prepared to provide the City with the background and information to make the determination about the sanitary sewer utility availability.

### II. PROJECT LOCATION

The proposed project is located within the East Bremerton Urban Growth Area but has not been annexed into the City of Bremerton and remains in unincorporated Kitsap County (County). This area is known as the Enetai neighborhood, just northeast of the city boundary of the City of Bremerton, overlooking Port Orchard (the water body) to the east, and bounded by the following streets: Hillside Drive NE, NE 30th Street and NE Enetai Beach Road, see Figure 1.



Figure 1 - Vicinity Map

### III. PROPOSED DESIGN FLOWS

BP148 defines the contributing area as follows: provide a graphic showing the maximum contribution area that the pump station will provide service for, including low pressure sewer systems serving properties to the east and downslope.

### A. Contributing Area

The contributing area of the proposed project includes areas served by gravity sanitary sewer and low-pressure sewer systems. Per the 2014 Wastewater Comprehensive Plan Update (Comp Plan), the project area is within the Trenton Avenue Sewer Basin service area TRT-1. Per a request from the City of Bremerton Engineering Department (see Appendix B), the gravity portion of the proposed service area has been requested to also include the adjacent areas within TRT-2, TRT-3, and TRT-4 that will flow by gravity to the proposed project Pumping Station location. The low-pressure areas were determined by estimating the capabilities of E-One individual pumping stations that will generally allow up to 100 feet of lift with approximately ¼ mile of pressure pipe from the proposed pumping station. The total area of the contributing area boundary is 105.0 acres. The Trenton Sewer Basin and contributing area boundary are shown in Figure 2.

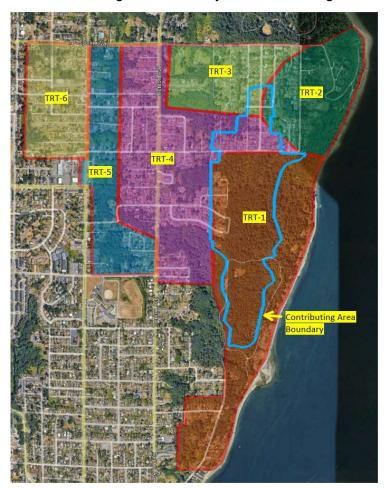


Figure 2 – Trenton Sewer Basin and Total Contributing Area

The final contributing area has been reduced by excluding certain critical areas and community roads. Steep or un-buildable slopes (generally 30% or greater) were determined by the Kitsap GIS website and include erosion and landslide hazards. The critical areas within the contributing area total 54.0 acres. This remaining area has been further broken down into the current Zoning by Kitsap County, 55.1 acres is within the Kitsap Urban Restricted Zone (UR) and 33.0 acres are within the Kitsap Urban Low Zone (UL), see Figure 3.



Figure 3 – Contributing Area

### **B. Proposed Design Flows**

The proposed sanitary pumping station will convey wastewater from the proposed pumping station and the adjacent properties within the contributing area as described in Section III-A above. For the remainder of this analysis and report, full build-out conditions have been assumed on all contributing adjacent properties, while the proposed plat assumes the proposed number of dwelling units. The number of design dwelling units were then used to calculate average daily flow and peak design flow per the Criteria for Sewage Works Design, August 2008 (Orange Book). The calculations are based on the following assumptions: estimated flow of 71 gallons per person per day (gpd/person), an average of 2.4 people per dwelling unit (DU), and a peaking factor of 4. The calculations and results have been provided in Table 1 below with the Peak Design Flow at 247 gallons per minute (gpm).

Avg No. of Residents / DU = 2.40 Water Usage per DU (WU)= 71 gpd DU Calcs Design Approx Min Max Description Area Color Zone (DU/Acre) (DU/Acre) (Acres) DU/Acre DUs Proposed Plat 27.8 UL Kitsap 5 9 7.2 200 Yellow Adjacent UL 5.2 Kitsap 5 9 9 Yellow UL 47 5 Adjacent UR 1 5 55.1 Blue UR Kitsap 276 522 Design DUs = 522 Avg Daily Flow (gpm) = Flow = WU x DUs = 170 gpd/DU 62 Peaking Factor = Peak Design Flow (gpm) = 247 Peak Design Flow (cfs) = 0.551

Table 1 - Proposed Pumping Station Flows by Area and Density

### IV. BASELINE DATA

Upon request by Team 4 Engineering, City engineering staff provided the Perry Avenue sanitary sewer service basin from NE Riddell Rd to the East 18<sup>th</sup> St bypass. Team 4 has expanded this general service area by further dividing the area by City/County Zoning (see Figure 4 below).



Figure 4 – Perry Ave Sanitary Service Basin NE Riddell Road to E 18<sup>th</sup> Bypass

Based on the contributing area and dwelling unit density of each zone in the basin, the proposed design flows have been estimated at the minimum, average, and maximum densities. The densities were then used to calculate average daily demand, maximum daily demand, and peak hourly demand. Figures 5-16 provide a detailed view of each service area and the receiving manhole.

### C. Baseline Service Areas and Flows

The sewer service basin to MH#2 at NE 30<sup>th</sup> Street and Perry Avenue and the zone are shown in Figure 5 below.



Figure 5 - MH#2 Zoning

The sewer service basin to MH#12 at Sheridan Rd and Perry Avenue and the zone are shown in Figure 6 below.



Figure 6 - MH#12 Zoning

The sewer service basin to MH#13 located north of NE Fruitland Street and Perry Avenue and the zone are shown in Figure 7 below.



Figure 7 - MH#13 Zoning

The sewer service basin to MH#14 at Sunset Lane and Perry Avenue and the zone are shown in Figure 8 below.



Figure 8 - MH#14 Zoning

The sewer service basin to MH#15 located north of NE Stone Way and Perry Avenue and the zone are shown in Figure 9 below.



Figure 9 - MH#15 Zoning

The sewer service basin to MH#16 at NE Stone Way and Perry Avenue and the zone are shown in Figure 10 below.



Figure 10 - MH#16 Zoning

The sewer service basin to MH#17 located east of Fir Court at Perry Avenue and the zone are shown in Figure 11 below.



Figure 11 - MH#17 Zoning

The sewer service basin to MH#18 at Holman Street and Perry Avenue and the zone are shown in Figure 12 below.



Figure 12 – MH#18 Zoning

The sewer service basin to MH#19 at Parker Place and Perry Avenue and the zone are shown in Figure 13 below.



Figure 13 - MH#19 Zoning

The sewer service basin to MH#20 at Cascade Trail and Perry Avenue and the zone are shown in Figure 14 below.



Figure 14 - MH#20 Zoning

The sewer service basin to MH#21 at E 18<sup>th</sup> Street and Perry Avenue and the zone are shown in Figure 15 below.



Figure 15 – MH#21 Zoning

## D. Baseline Flow Data

Based on the contributing area and dwelling unit density of each zone in the basin, the proposed design flows have been estimated at the minimum, average, and maximum densities. The densities were then used to calculate average daily demand, maximum daily demand, and peak hourly demand per the Orange Book.

The Department of Ecology approximates Infiltration and Inflow (I&I) via a peaking factor and a flow value of 100 gallons per day per person. The City of Bremerton states an average flow value of 71 gallons per day per person from the 2014 Wastewater Comprehensive Plan. The proposed project has utilized the City of Bremerton's sewer flow rate in conjunction with the peaking factor, with the understanding from City staff that I&I will be drastically reduced in this sewer basin via City cure-in-place-pipe (CIPP) methods as well as a small number of existing sewer connections upstream of the force main connection point.

The calculations are based on the following assumptions: estimated flow of 71 gallons per person per day (gpd/person), an average of 2.4 people per dwelling unit (DU), and a peaking factor of 4.

#### Bremerton General Commercial (GC) Zone

The City of Bremerton requires the GC Zone density to be based on the estimated number of people rather than the number of dwelling units per acre. The narrative below provides justification to match the Bremerton GC Zone to the County Zoning min/max densities.

The zone includes the Perry Avenue Mall and surrounding area (see Figure 16 below). The zone includes an area of 10.5 acres and currently has 470 parking spaces surrounding nine single, and one two story building. The buildings are mixed use including a gas station, grocery store, barber shop, retail, and office space.



Figure 16 – Bremerton GC Zone Density

At the Kitsap County GC min density of 10 DU/acre = 252 people (= 10 DU/acre x 10.5 acres x 2.4 people/DU). Assuming 1.6 people per vehicle and a 1/3 full lot, the number of people would be 251 (=  $1.6 \times 470 \text{ spaces x } 1/3 \text{ full}$ ). At the Kitsap County GC max density of 30 DU/acre = 756 people (= 30 DU/acre x 10.5 acres x 2.4 people/DU). Assuming 1.6 people per vehicle and a full lot, the number of people would be 752 (=  $1.6 \times 470 \text{ spaces}$ ). Therefore, we have estimated the City GC densities of 10 and 30 DU/acre are reasonable for the proposed analysis which match the Kitsap County GC densities.

#### **Existing Dwelling Units**

The existing dwelling units have been estimated in each zone to gain a general understanding of the current density in each zone. In each Zone area, as shown in Figures 5 - 15, the dwelling units were counted based on the June 2022 imagery of Google Earth.

## **Baseline Flows**

Using the zone areas, the minimum, average, and maximum densities, and calculations; the baseline results are a minimum flow of 696 gpm, an average flow of 1,126 gpm, and a maximum flow of 1,556 gpm. The existing dwelling unit data, at an estimated 596 gpm, indicates the total baseline area is less than the anticipated flows at minimum density. The full data has been provided in Table 2 below.

Manhole Location Zone Flow x Peak (cfs) nitary Analys Flow x Peak (cfs) Flow x Peak (cfs) (Acres) DUs DUs Manhole ID County Commercial (10-30 DU/Ac) 131 County UM (10-18 DU/Ac) 268 127 0.283 375 178 482 509 NE 30th St MH #2 .610 1502 0.81 1.58 0.5 1.19 County Commercial (10-30 DU/Ac) 44 21 88 42 88 6 20 132 62 .139 093 Bremerton GC (Assume 10-30 DU/Ac) 10.2 .215 remerton R-18 (10-18 DU/Ac) 121 57 Sheridan Rd MH#12 County UM (10-18 DU/Ac) 10.2 102 48 0.108 143 68 .151 184 87 194 .028 & Perry Ave County UL (5-9 DU/Ac) 0.171 219 Subtotal 0.45 0.72 1.00 0.41 N of NE Fruitland MH#13 St & Perry Ave 0.0 0.01 County Commercial (10-30 DU/Ac) 0.6 .013 12 43 18 56 .019 12 (2) 6 .013 ounty UM (10-18 DU/Ac) Sunset Lane County UL (5-9 DU /Ac) 34 .035 .049 & Perry Ave 71 102 10.4 25 0.14 0.02 0.07 0.10 N of NE Stone 10 64 .101 64 (2) 3 MH#15 Way & Perry Ave Subtotal 0.0 0.06 0.10 0.06 County Commercial (10-30 DU/Ac) Bremerton R-18 (10-18 DU/Ac) .004 MH#16 .114 Perry Ave 8.7 30 48 137 66 187 62 0.0 0.06 Bremerton R-18 (10-18 DU/Ac) 10 E of Fir Ct Bremerton R-10 (1-10 DU/Ac) MH # 17 3.6 & Perry Ave Subtotal 0.01 0.03 0.05 0.02 Bremerton R-10 (1-10 DU/Ac) MH # 18 & Perry Ave 0.01 0.04 0.07 0.04 Parker Place 6.3 & Perry Ave Subtotal 0.06 0.02 Cascade Trail MH # 20 & Perry Ave 0.01 0.11 0.06 Bremerton R-10 (1-10 DU/Ac) E 18th St & Perry 6.5 0.038 016 MH#21 Ave (Bypass) 0.01 0.00 0.06 0.03 Totals 237.0

Table 2 - Baseline Flows

Est How = 71 gpd / person

Residents/DU = 2.4 people/DU

Peak Factor = 4

Assumptions

(i) Existing DUs were estimated by counting the existing homes in each zone based on Google Earth Imaegry 8/2020

<sup>(2)</sup> Exisiting commercial DUs were estimated by using the average density DU value
(3) Exisiting school area DUs were estimated by using the average density DU value

#### E. SSA Model of Baseline Data

The minimum, average, and maximum baseline data was input into AutoCAD Storm and Sanitary Analysis 2021 (SSA) software. This serves as the baseline model to which the proposed contributing area flows have been added for analysis in Section VI of this report.

## Baseline at Minimum Flows

The SSA model at minimum baseline flows does not show any pipes at capacity or any surcharges within the analyzed system. See Appendix C for the full analysis.

#### Baseline at Average Flows

The SSA model at maximum baseline flows show the pipes between MH#2 to MH#1A and MH#1 to MH#12 are at capacity. All other pipes within the system are under capacity. See Appendix D for the full analysis.

#### Baseline at Maximum Flows

The SSA model at maximum baseline flows show the pipes between MH#2 to MH#1A and MH#1 to MH#12 are at capacity. The analysis also shows a slight surcharge of the pipe between MH#1A to MH#1, which is slightly over the 8-in pipe depth at 0.67 feet. All other pipes within the system are under capacity. See Appendix E for the full analysis.

#### F. Recommended Baseline Flows

As shown in Table 2 and described in Section IV-C, the estimated existing flow conditions for the system are well below the baseline flows at minimum density. Although, for the remainder of this analysis and report, we recommend using the baseline flow at maximum density data. This provides a worst-case scenario of the baseline area under current zones conditions.

# V. FORCE MAIN ROUTE ALTERNATIVES

BP148 guided the design team to connect to the City sanitary sewer system along Perry Avenue. We have laid out four proposed force main routes. The proposed connection points have been identified as follows:

- 1. NE 30<sup>th</sup> Street & Perry Avenue
- 2. NE Fruitland Street & Perry Avenue
- 3. NE Stone Way & Perry Avenue
- 4. Cascade Trail & Perry Avenue

## A. Route 1: NE 30th Street & Perry Avenue

This proposed force main route will pump sanitary sewage north through the proposed plat then west along NE 30<sup>th</sup> Street to Perry Avenue (see Figure 17 below). The existing sanitary sewer pipe at this location 8-in PVC.



Figure 17 - Route 1 - Plan & Profile

The pros and cons of this route include:

## Pros

- The route travels through public right of ways.
- The total static elevation change is 204 feet.

#### Cons

- The existing sanitary sewer pipe at the proposed connection point 8-in PVC, which is already at capacity under the maximum baseline scenario.
- The route is 4,920 feet long.

# B. Route 2: NE Fruitland Street & Perry Avenue

This proposed force main route will pump sanitary sewage west through the proposed plat then west along NE Helm and NE Fruitland Streets to Perry Avenue (see Figure 18 below).



Figure 18 - Route 2 - Plan & Profile

The pros and cons of this route include:

#### Pros

- The existing sanitary sewer pipe at the proposed connection point 12-in concrete.
- The route is 3,960 feet long (shortest route).
- The route travels through public right of ways.
- The total static elevation change is 169 feet (lowest).
- The route has adequate capacity at maximum baseline data.
- This route is also the proposed watermain route to connect the subdivision to Trenton Ave.

#### Cons

N/A

## C. Route 3: NE Stone Way & Perry Avenue

This proposed force main route will pump sanitary sewage southwest through the proposed plat then south along NE Enetai Beach Road and west to NE Stone Way and Perry Avenue (see Figure 19 below).



Figure 19 - Route 3 - Plan & Profile

The pros and cons of this route include:

#### Pros

- The existing sanitary sewer pipe at the proposed connection point 15-in concrete.
- The route is 4,320 feet long.

#### Cons

- The route travels through many private parcels.
- The route goes through a deep ravine which complicates maintenance.
- The total static elevation change is 225 feet.

## D. Route 4: Cascade Trail & Perry Avenue

This proposed force main route will pump sanitary sewage southwest through the proposed plat then south along NE Enetai Beach Road and west along Cascade Trail and Cascade View to Cascade Trail and Perry Avenue (see Figure 20 below).

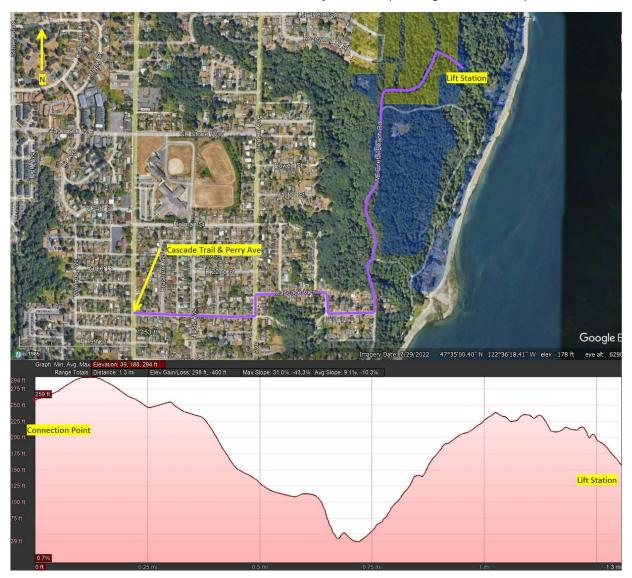


Figure 20 - Route 4 - Plan & Profile

The pros and cons of this route include: Pros

• The existing sanitary sewer pipe at the proposed connection point 15-in concrete. Cons

- The route is 6,850 feet long.
  - The route travels through many private parcels.
  - The route goes through a deep ravine which complicates maintenance.
  - The total static elevation change is 265 feet.

#### E. Recommended Force Main Route

Based on the pros and cons of each route, Routes 3 and 4 are eliminated for consideration due to the deep ravine. Routes 1 and 2 are both technically feasible. Comparing Routes 1 and 2, Route 2 is shorter by almost 1000 feet, has a lower static elevation change by 35 feet, and the connection point is into a 12-inch pipe rather than an 8-inch pipe. Both the length and the static elevation differences combine to require a smaller pump in the proposed pumping station. Therefore, Route 2 is the recommended alternative and will be used in the analysis in Section VI below.

## VI. PERRY AVENUE SANITARY SEWER CAPACITY ANALYSIS

BP148 defines the sewer capacity analysis as follows: the capacity of the Perry Avenue sanitary sewer main will be analyzed; potential upsizing may be required.

## A. Proposed Pumping Station Design Flows at Maximum Denisty

In Section III of this report, the proposed subdivision pumping station design flows were analyzed. The worst-case baseline flows were recommended to be at maximum density.

## **B.** Baseline Flows at Maximum Denisty

In Section IV of this report, the baseline flows were analyzed. The worst-case baseline flows were recommended to be at maximum density.

# C. Baseline and Pumping Station Flows at Maximum Denisty

Since the pumping station flows at maximum density were added to the baseline system at MH#13 (per Route #2), the upper section of the baseline analysis remains unchanged. The SSA model at maximum baseline plus the maximum pumping station flows show all pipes downstream of the connection point (MH#13 at NE Fruitland St and Perry Avenue) are under capacity. See Appendix F for the full analysis and a summary of the results is provided in Table 3 below.

				_			
No	ode	Pipe	Size	Baseline Max	Baseline + Pumping	Additional	BL + PS
From	То	(in)	(ft)	Density, Max Flow Depth (ft)	Station at Design Peak Flow, Max Flow Depth (ft)	Flow Depth (ft)	Percent Full by Area
MH#2	MH#1A	8	0.67	0.55	0.55	0.00	88.2%
MH#1A	MH#1	8	0.67	0.67	0.67	0.00	100.5%
MH#1	MH#12	8	0.67	0.55	0.55	0.00	88.2%
MH#12	MH#13	12	1.00	0.46	0.50	0.04	50.0%
MH#13	MH#14	12	1.00	0.53	0.62	0.09	65.1%
MH#14	MH#15	12	1.00	0.56	0.65	0.09	68.8%
MH#15	MH#16	12	1.00	0.56	0.65	0.09	68.8%
MH#16	MH#17	15	1.25	0.50	0.56	0.06	43.4%
MH#17	MH#18	15	1.25	0.46	0.52	0.06	39.4%
MH#18	MH#19	15	1.25	0.45	0.50	0.05	37.4%
MH#19	MH#20	15	1.25	0.41	0.46	0.05	33.4%
MH#20	MH#21	15	1.25	0.39	0.43	0.04	30.5%

0.39

0.42

0.03

22.9%

Table 3 – Summary of Results

1.50

MH#21 Out-01

## VII. PUMP STATION SIZING

BP148 defines the pump station to be sized as follows: the proposed pump station shall be sized for this contribution area and will dictate sizing for the wet well, force main pipe, and the electrical service while the pumps can be initially sized for the current development only.

## A. Wet Well

The final wet well size is dependent on the peak hourly demand for the contributing area. In general, based on the largest peak hourly demand (i.e. the maximum density per Table 1) and the recommended force main route (Route 2), the proposed wet well is anticipated to be approximately 10-feet in depth and 8-foot diameter with a 3.3-foot depth for an operating volume of approximately 1241 gallons. See Appendix G for the full analysis.

Due to the remote location of this pump station, it is anticipated the final design will be using a portable engine generator for back up service. Per the Orange Book, this scenario recommends an overflow capacity of a minimum of one hour at peak flow conditions. Under the preliminary wet well sizing, 15,000 gallons of overflow storage is recommended.

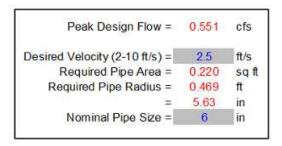
## **B. Electrical Service**

The required electrical service is anticipated to be 3-phase power.

## C. Force Main Pipe Size

The force main pipe size is based on the selected force main route and the peak hourly demand for the contributing area. Based on the peak design flow (per Table 1), the recommended Route 2, and the force main pipe size is estimated to be 6-inches in diameter. See Table 4 below. A minimum flow required to achieve 2 ft/s in the 6-inch diameter force main is 176 gpm.

Table 4 - Force Main Pipe Size



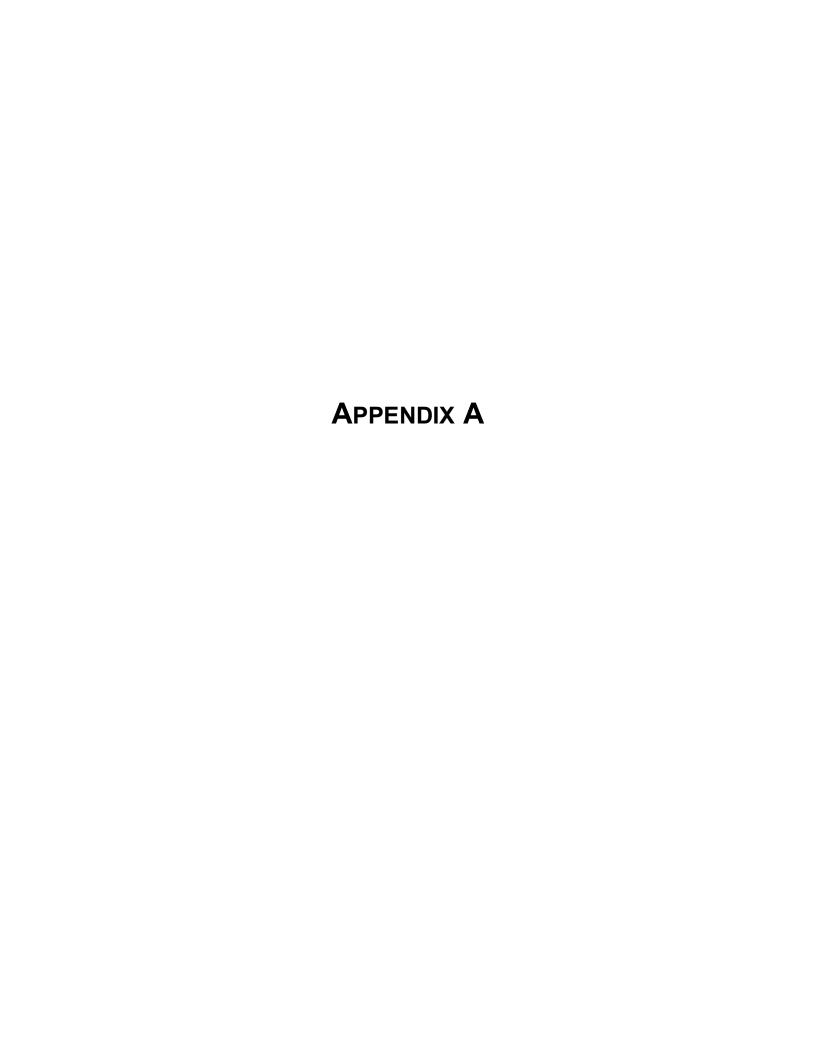
As a general check of the calculated force main size, we compared the friction losses in various pipe diameters to estimate the approximate optimal size force main required. At the peak design flow, recommended Route 2, and nominal pipe sizes; the total head for a 4-inch pipe is 130 ft, a 6-inch pipe is 18 ft, and an 8-inch pipe is 4 ft (see Appendix G). A higher the dynamic head loss increases the size of the required pump. In this case, a 4-inch dynamic head loss of 130 ft is very high, a 6-inch of 18 ft is moderate, and 4 ft is very low. Therefore, a nominal 6-inch force main is appropriately sized.

## D. Pump Sizing

The submersible pump is initially sized to meet the proposed development only and the minimum flow rate to meet a minimum of 2.5 ft/s in the force main pipe. Setting the initial target parameters at 250 gpm at a duty point of 200 ft of total dynamic head with the static head at 169 ft, there are four pumps that were selected for further review. Of the four proposed pumps, we recommend a Flygt 1330S-4X.263.S78.230 30Hp, three phase, 230-volt pump. The performance duty point of the recommended pump is 250 gpm at 200 ft of total head at 45.5% efficiency. See Appendix H for the full analysis and pump curve.

# VIII. CONCLUSIONS AND RECOMMENDATIONS

Through this report, we conclude that the Perry Avenue baseline area and downstream of MH#13 near NE Fruitland Street and Perry Avenue have the capacity to add the proposed Fisher Plat subdivision sanitary sewer flows. Therefore, we request a sanitary sewer utility availability letter from the City.





#### Department of Community Development

345 6th Street, Suite 600 Bremerton, WA 98337-1873 Telephone: 360-473-5289

Fax: 360-473-5278

\_\_\_\_\_

## PRE-SUBMITTAL REPORT – BP21 00148

Distribution: Mark Kuhlman <a href="mark@team4eng.com">mark@team4eng.com</a>
John Fisher john@fisherohana.com

It is our understanding that you are proposing the annexation of property located adjacent to Hillside Drive (parcel # 072402-2-107-2007) in the East Bremerton Urban Growth Area, and once annexation in completed to subdivide that property. Based on your proposal, the following is a summary of the major points discussed at the pre-application meeting held Wednesday, October 6, 2021, and follow up meeting held January 18, 2022.

#### Land Use:

1. ANNEXATION. The City requires annexation prior to providing an application for subdivision. The property owner will have to petition the City in order to begin the annexation process. You should plan an approximate minimum time of six to eight month to complete annexation. Annexation approval is a City Council decision. To learn more about annexation, please visit our City webpage: <a href="http://www.ci.bremerton.wa.us/170/Annexation">http://www.ci.bremerton.wa.us/170/Annexation</a>.

UGA CONNECTI	NG TO CITY SEWER
ANNEXATION	REQUEST EXEMPTION
Applicant sends request to join annexa	tion effort to all property owners within the
geographical area identified at the end of the	his report. Please provide a draft of the proposed
notice to the City for co	oncurrence prior to mailing.
Results feasible to create geographical	Result not near 10%
area supporting 10% or greater	
Petition City Council for annexation.	Proceed with annexation exemption process.
Form attached, at which point staff will	
further engage. See attached flowchart.	

- 2. ZONING. If annexed, the proposed subdivision would be located in the Low Density Residential (R-10) zone per BMC 20.60.
- 3. SUBDIVISION. Subdivisions of 10 or more lots are considered a *Formal Subdivision* per BMC 20.12.080(b) and requires a Type III Hearings Examiner decision. Division of land will be processed per BMC 20.12 and BMC 20.60.065. All survey materials must be prepared by a qualified professional. Each of the listed permits must be completed in the following order:
  - i. Preliminary Formal Subdivision (Type III Hearings Examiner Decision)
  - ii. Site Development Permit (Type I Administrative Decision)
  - iii. Final Subdivision (Type I Administrative Decision)
  - iv. Building Permits for individual homes (Type I Administrative Decision)

## Presubmittal Report – BP21 00148

4. RESIDENTIAL CLUSTER DEVELOPMENT (RCD). As critical areas are found onsite, the applicant may want to consider a RCD, which is a specialty type of subdivision regulated per BMC 20.58.060. By setting aside certain areas for open space, including any unbuildable critical areas, additional flexibility is provided to the applicant in terms of setbacks, parking configurations, and townhomes are permitted with RCDs.

#### 5. CRITICAL AREAS.

- CATEGORY I CRITICAL AQUIFER. Per Kitsap County Critical Areas maps, the site contains critical aquifers. A Hydrogeological Assessment consistent with BMC 20.14.440 is required with the submittal for subdivision.
- GEOLOGICALLY HAZARDOUS AREAS. Per Kitsap County Critical Areas maps, highly geologically hazardous areas exist onsite. Any proposed subdivision would need to conform to standards found in BMC 20.14.600, including providing a report from a geotechnical engineer. BMC 20.14.660(h), third-party geotechnical review of the applicants submitted report may be required to protect public health, safety and welfare; it is not known at this time if third-party review would be required.
- STREAMS. Per Kitsap County Critical Areas maps, the site contains non-fish bearings streams. Please coordinate early with the Washington State Department of Fish & Wildlife (DFW) to ensure this stream typing is appropriate. It has been common DFW to change the type of such streams which could increase buffers and effect project configuration; early coordination could help avoid substantial revisions.

#### 6. DEVELOPMENT STANDARDS.

Front yard setback	15 feet	Development Coverage	60 percent
Side Yard Setback	5 feet	Maximum Driveway Width	20 feet
Rear Yard Setback	15 feet	Minimum Driveway Width	8 feet
Maximum Height	35 feet	Parking	2 spaces per unit
BMC 20.48.060(a) Dr shall have a paved sur		nd areas used for loading, parking	ng and maneuvering motorized vehicles

## To contact the Land Use Division call Garrett Jackson

(360) 473-5279, or email Garrett.Jackson@ci.bremerton.wa.us

## **Building Department:**

1. An accessible route shall be provided within the site to and from the sidewalks, public streets, public transportation stops, accessible parking, accessible loading zones and accessible building entrances. The accessible route shall be provided by means of walkways, sidewalks and ramps that will comply with A117.1 Accessible and Usable Buildings and Facilities. The slope and cross slope of the finished elevations of all walkways, sidewalks, and ramps that are required and intended to be used as part of the accessible route shall comply with a cross slope of not more than 2% and the slope of a walkway or ramp shall comply with the standards for accessibility.

To contact the Building Department call Stuart Anderson the main at (360) 473-5270 or email Stuart.Anderson@ci.bremerton.wa.us

## Presubmittal Report – BP21 00148

## Engineering Department:

1. Due to the nature of this project, no Utility Availability Letter was sent to the applicant and instead a letter describing the required sewer infrastructure improvements necessary to serve this Project was delivered, followed by a meeting between the City and the applicant. The proposed pump station location presented was agreed upon.

From this meeting the following items will need to be addressed with further coordination between the applicant and the City:

- a. A graphic showing the maximum contributing area that the pump station will provide service for, including low pressure sewer systems serving properties to the east and downslope.
- b. Pump station shall be sized for this contribution area and will dictate sizing for the wet well, force main pipe, and the electrical service while pumps can be sized for the current development.
- c. Perry Ave. sewer main capacity is a concern and will need to be analyzed; potential upsizing may be required.
- 2. Project transportation design and aspects should be designed to City of Bremerton Standards if the plat in Kitsap County will dedicate the roads as public due to the potential of the City taking ownership of these roads if this area were to annex in the future. The City is less inclined to accept ownership of roads platted as private within the UGA if this area is ever annexed. Water design and aspects shall be governed by North Perry Water District.
- 3. City of Bremerton will comment on the need for a Traffic Impact Analysis during the project's SEPA comment period with Kitsap County permit submittal.
- 4. Annexation process will be coordinated between the applicant, Public Works & Utilities, and Department of Community Development.

ENGINEERING DEPARTMENT – Staff Contact: Robert Endsley, (360) 473-2348 or Robert. Endsley@ci.bremerton.wa.us or call the main office at (360) 473-5270.

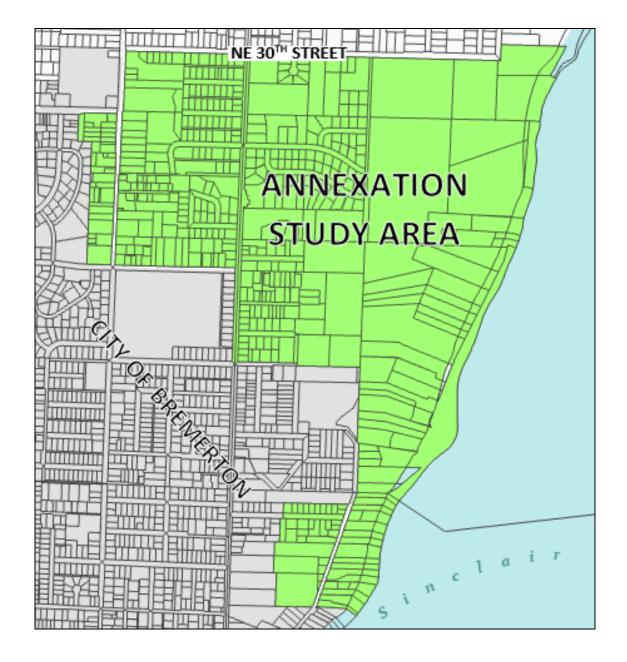
#### Fire Department:

1. No comments at this time.

To contact the Bremerton Fire Marshal's office: (360) 473-5386 or Michael.Six@ci.bremerton.wa.us

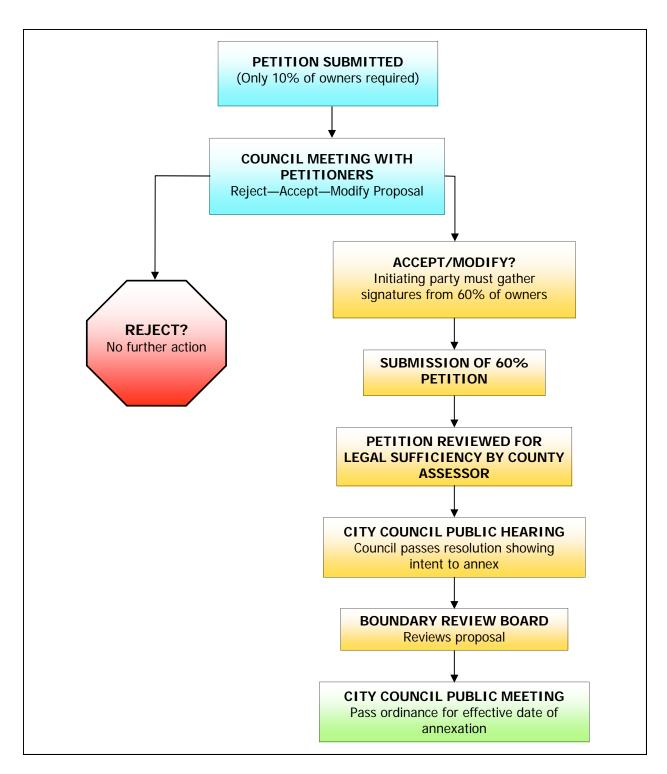
These comments are based on information provided prior to and at the pre-submittal meeting. The pre-submittal application conference is not intended to be an exhaustive review of all potential issues and the discussions shall not be binding or prohibit the enforcement of applicable laws. If you have any further questions, please contact the individual departments or the Department of Community Developments main line at (360) 473-5275.

# Presubmittal Report – BP21 00148



#### **Annexation Process – Petition Method**

There are eight methods of annexation available for the City of Bremerton to utilize. The likely method that could be used in the annexation of territory in SKIA would be the "Petition Method." This would require a petition of the owners of at least 60 percent of the assessed property value in the area to agree to petition to the city. In brief, diagrammed below are the steps that would be followed if a petition is submitted from the property owners for the City's consideration. Please see the following pages for a written discussion of the process.





November 16, 2021

Attn: FISHER JOHN C & EPP SHAWNA L 6964 WING POINT RD NE BAINBRIDGE ISLAND WA, 98110-2986

Re: Fisher Plat – BP21 00148

Mr. Fisher,

The City of Bremerton Department of Public Works & Utilities – Engineering has reviewed the submittal package for the Fisher Residential Plat for the presubmittal permit BP21 00148 for the meeting held on October 20, 2021. The Department has also reviewed the contents of the email from Mark Kulhman sent on October 25, 2021.

In response to the presubmittal meeting and the email correspondence, City staff are reluctant to draft a Conditional Utility Availability Letter for the project for the following reasons:

- There is no close or feasible sewer infrastructure available.
- The current 2021-2026 Capital Improvement Program (Six year CIP) does not account for any of the sewer improvements required for the Project as listed in the City's 2014 Wastewater Comprehensive Plan (WWCP). The 2014 WWCP has been attached for reference.

The Developer has the option to explore the route of providing sewer service via septic systems in accordance with Kitsap Public Health District's requirements. If the Developer would like to pursue City sewer service, then the following improvements and alternatives with estimated dollar amounts are available per the 2014 WWCP, and will need to be funded and constructed fully by the Developer:

# Alternative #1

CIP ID# and Description	Infrastructure Improvements Details	Estimated Cost with Prevailing Wages
NS-5C: Construct pump station TA-3 at along low point of NE Enetai Beach Rd. to convey sewer flow from sub-basin TRT-1. Additionally, install force main along NE	<ul> <li>3,300-gallon wet well with capacity of 900-gpm at 230-ft TDH</li> </ul>	\$ 6.00 million
Enetai Beach Rd. and Holman St. to convey flow to Perry Ave.	• 3,900-ft of 8-in force main	
NS-5E Construct gravity sewer from 30 <sup>th</sup> St. along NE Enetai Beach Rd. to proposed pump station TA-3 and along Holman St. from Trenton Ave. to NE Enetai Beach Rd.	• 4,200-ft of 8-in gravity sewer	\$ 1.63 million

# Alternative #2


CIP ID# and Description	Infrastructure Improvements Details	Estimated Cost with Prevailing Wages
NS-5B (Partial): Construct pump station TA-2 in the vicinity of NE Helm St. and Trenton Ave. to convey sewer flow from sub-basins TRT-4,5, and 6. Wet well to be sized for full buildout conditions with pumps sized for current contribution flows. Additionally, install force main along Sheridan Rd. to discharge into Cherry Ave. Basin in the vicinity of Schley Blvd.	<ul> <li>5,000-gallon wet well with capacity of 1,350-gpm at 210-ft TDH</li> <li>3,900-ft of 10-in force main</li> </ul>	\$ 9.48 million (This includes gravity sewer costs not required)
Project-Specific Pump Station Construct pump station to convey sewer flow for the proposed development. Install force main from project pump station to pump station TA-2.	<ul> <li>Wet well to be sized for development</li> <li>Force main sized for development</li> </ul>	N/A

Right-of-way acquisition, obtaining easements for access and utilities, obtaining permits from the applicable jurisdictions for both permitting and construction shall be the responsibility of the Developer. All sewer infrastructure shall adhere to the City of Bremerton Engineering Standards and shall adhere to the Bremerton Municipal Code.

If you would like to explore this further please feel free to reach out to me for discussion or to set up a follow up meeting.

Sincerely,

Robert Endsley
City of Bremerton, Engineering Division



April 19, 2023

Team 4 Engineering Attn: Matt Rasmusson, MSEM, PE 5819 NE Minder Rd. Poulsbo, WA 98370

Re: Fisher Plat – BP21 00148 Parcels # 072402-2-104-2000 & 072402-2-107-2007

Mr. Rasmusson,

The City of Bremerton Department of Public Works & Utilities – Engineering has reviewed the submittal package for the Fisher Residential Plat for the presubmittal permit BP21 00148 for the meeting held on October 20, 2021. Following this meeting, the City has been in communication and coordination with Team 4 Engineering regarding the sewer service area that can be achieved with this proposed Project's sewer pump station facility. Based on the proposed location of this sewer pump station facility, the actual sewer area that can be served reaches into the Trenton Avenue Basin: Sub-Basins denoted TRT-1, TRT-2, TRT-3, and TRT-4 per the attached exhibit; this proposed service area is in contrast to the City's 2014 Wastewater Comprehensive Plan for the Trenton Avenue Basin which depicts separate pump stations for each TRT.

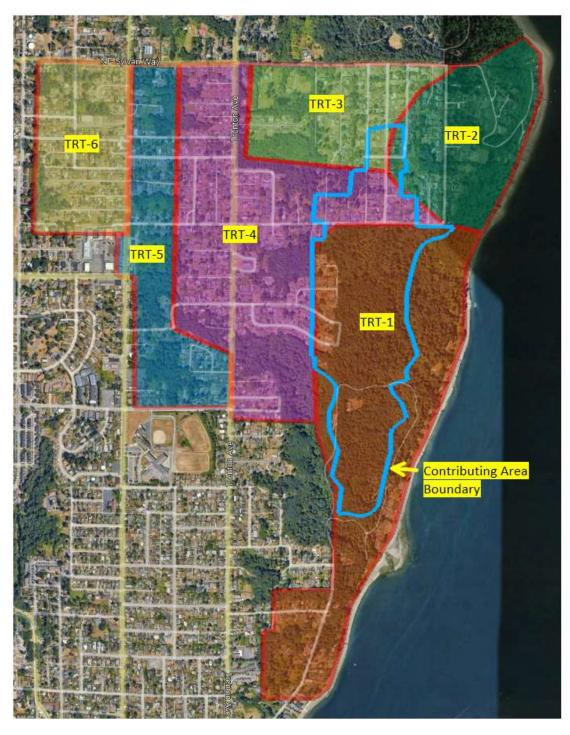
Based on the actual topography of the land and the proposed location of the sewer pump station facility, the City is requiring the sewer service area to extend into TRT-1, TRT-2, TRT-3, and TRT-4 per the attached exhibit. The City is currently updating its wastewater comprehensive plan and these Trenton Sub-Basins will be updated accordingly if this Project is constructed.

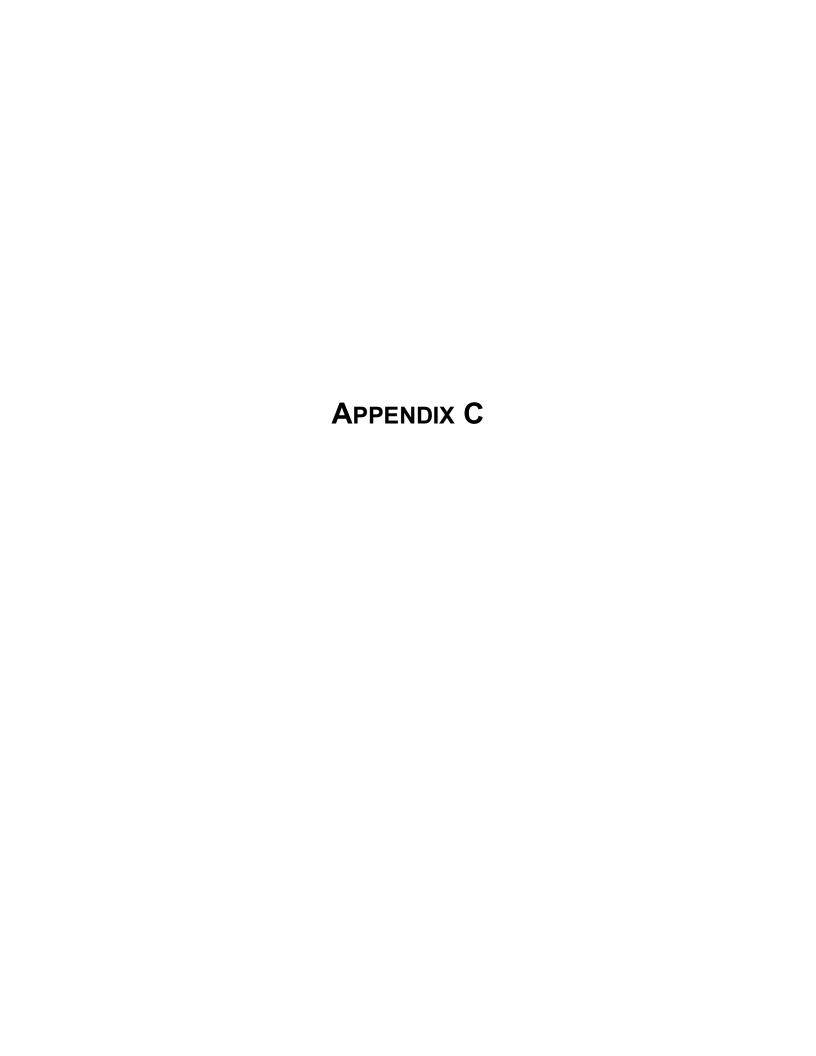
Sincerely,



Robert Endsley City of Bremerton Public Works & Utilities – Development Engineering (360) 473-2348 Robert.Endsley@ci.bremerton.wa.us

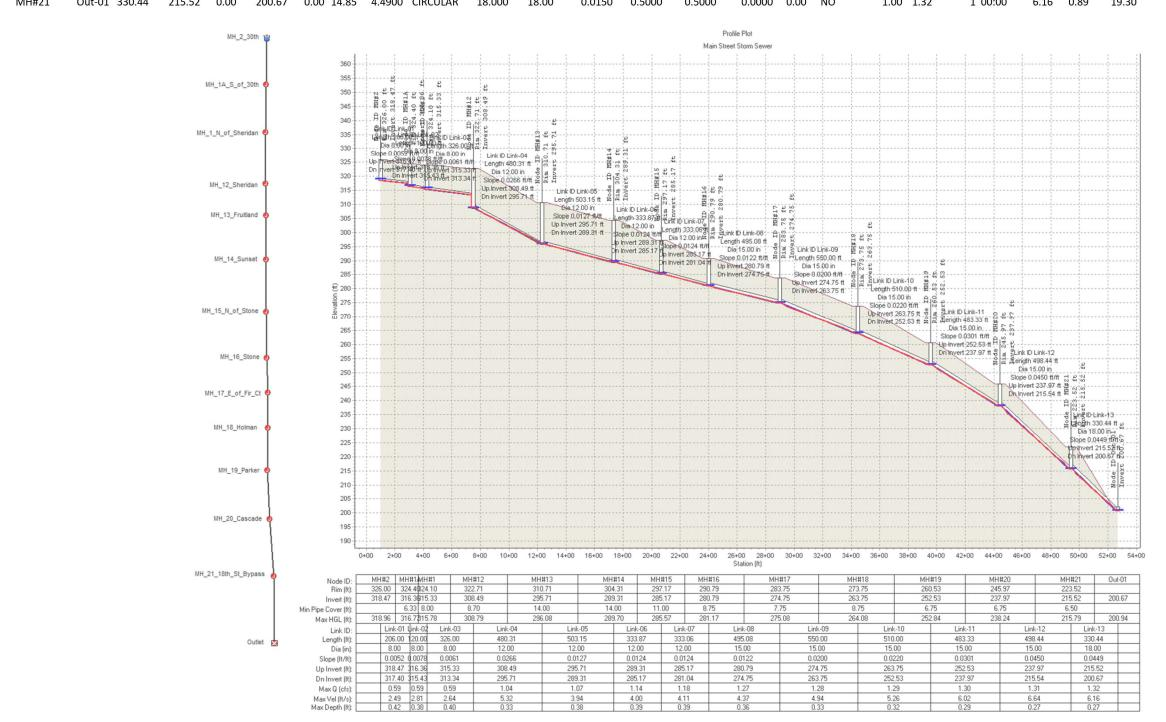
City Exhibit

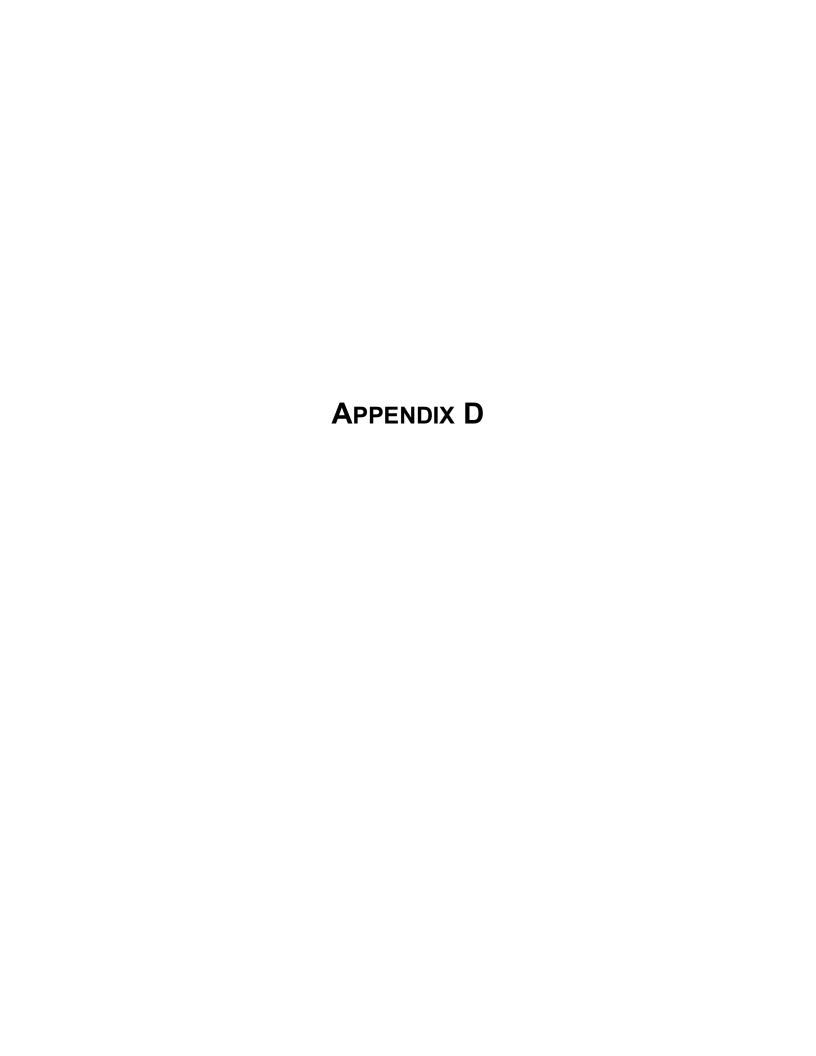




## Baseline Report at Minimum Density

SN Element Description	From (Inlet)	Γο (Outlet) Le	ngth	Inlet	Inlet	Outlet 0	Outlet T	otal A	erage/	Pipe	Pipe	Pipe	Manning's	Entrance	Exit/Bend /	Additional	Initial	Flap Le	engthening Peak	Time of	Max	Travel	Design I	Max Flow /	Max	Total	Max Reported	d
ID	Node	Node		Invert I	Invert	Invert	Invert D	Prop	Slope	Shape [	Diameter	Width	Roughness	Losses	Losses	Losses	Flow 0	Gate	Factor Flow	Peak	Flow	Time	Flow D	esign Flow F	ow Depth /	Time	Flow Condition	n
			Ele	evation (	Offset E	levation (	Offset			C	or Height									Flow	Velocity		Capacity	Ratio	Total Depth Su	rcharged [	epth	
																				Occurrence					Ratio			
			(ft)	(ft)	(ft)	(ft)	(ft)	(ft)	(%)		(inches)	(inches)					(cfs)		(cfs)	(days hh:mm)	(ft/sec)	(min)	(cfs)			(min)	(ft)	
1 Link-01	MH#2	MH#1A 20	06.00	318.47	0.00	317.40	1.04	1.07 (	0.5200	CIRCULAR	8.040	8.04	0.0150	0.5000	0.5000	0.0000	0.00	NO	1.00 0.59	1 00:00	2.49	1.38	0.75	0.78	0.64	0.00	0.42 Calculated	d
2 Link-02	MH#1A	MH#1 12	20.00	316.36	0.00	315.43	0.10	0.93 (	0.7800	CIRCULAR	8.040	8.04	0.0150	0.5000	0.5000	0.0000	0.00	NO	1.00 0.59	1 00:00	2.81	0.71	0.92	0.64	0.58	0.00	0.38 Calculated	b
3 Link-03	MH#1	MH#12 32	26.00	315.33	0.00	313.34	4.85	1.99 (	0.6100	CIRCULAR	8.040	8.04	0.0150	0.5000	0.5000	0.0000	0.00	NO	1.00 0.59	1 00:00	2.64	2.06	0.82	0.72	0.61	0.00	0.40 Calculated	d
4 Link-04	MH#12	MH#13 48	30.31	308.49	0.00	295.71	0.00 12	2.78	2.6600	CIRCULAR	12.000	12.00	0.0140	0.5000	0.5000	0.0000	0.00	NO	1.00 1.04	1 00:00	5.32	1.50	5.40	0.19	0.33	0.00	0.33 Calculated	b
5 Link-05	MH#13	MH#14 50	3.15	295.71	0.00	289.31	0.00	6.40	L.2700	CIRCULAR	12.000	12.00	0.0140	0.5000	0.5000	0.0000	0.00	NO	1.00 1.07	1 00:00	3.94	2.13	3.73	0.29	0.38	0.00	0.38 Calculated	d
6 Link-06	MH#14	MH#15 33	33.87	289.31	0.00	285.17	0.00	4.14	L.2400	CIRCULAR	12.000	12.00	0.0140	0.5000	0.5000	0.0000	0.00	NO	1.00 1.14	1 00:00	4.00	1.39	3.68	0.31	0.39	0.00	0.39 Calculated	d
7 Link-07	MH#15	MH#16 33	33.06	285.17	0.00	281.04	0.25	4.13	L.2400	CIRCULAR	12.000	12.00	0.0140	0.5000	0.5000	0.0000	0.00	NO	1.00 1.18	1 00:00	4.11	1.35	3.68	0.32	0.39	0.00	0.39 Calculated	b
8 Link-08	MH#16	MH#17 49	95.08	280.79	0.00	274.75	0.00	6.04	L.2200	CIRCULAR	15.000	15.00	0.0140	0.5000	0.5000	0.0000	0.00	NO	1.00 1.27	1 00:00	4.37	1.89	6.63	0.19	0.29	0.00	0.36 Calculated	d
9 Link-09	MH#17	MH#18 55	00.00	274.75	0.00	263.75	0.00 13	1.00	2.0000	CIRCULAR	15.000	15.00	0.0140	0.5000	0.5000	0.0000	0.00	NO	1.00 1.28	1 00:00	4.94	1.86	8.48	0.15	0.26	0.00	0.33 Calculated	b
10 Link-10	MH#18	MH#19 51	10.00	263.75	0.00	252.53	0.00 1	1.22	2.2000	CIRCULAR	15.000	15.00	0.0140	0.5000	0.5000	0.0000	0.00	NO	1.00 1.29	1 00:00	5.26	1.62	8.90	0.15	0.25	0.00	0.32 Calculated	d
11 Link-11	MH#19	MH#20 48	33.33	252.53	0.00	237.97	0.00 14	4.56	3.0100	CIRCULAR	15.000	15.00	0.0140	0.5000	0.5000	0.0000	0.00	NO	1.00 1.30	1 00:00	6.02	1.34	10.41	0.12	0.23	0.00	0.29 Calculated	d
12 Link-12	MH#20	MH#21 49	98.44	237.97	0.00	215.54	0.02 2	2.43	1.5000	CIRCULAR	15.000	15.00	0.0140	0.5000	0.5000	0.0000	0.00	NO	1.00 1.31	1 00:00	6.64	1.25	12.72	0.10	0.22	0.00	0.27 Calculated	d
13 Link-13	MH#21	Out-01 33	30.44	215.52	0.00	200.67	0.00 14	4.85	1.4900	CIRCULAR	18.000	18.00	0.0150	0.5000	0.5000	0.0000	0.00	NO	1.00 1.32	1 00:00	6.16	0.89	19.30	0.07	0.18	0.00	0.27 Calculated	b

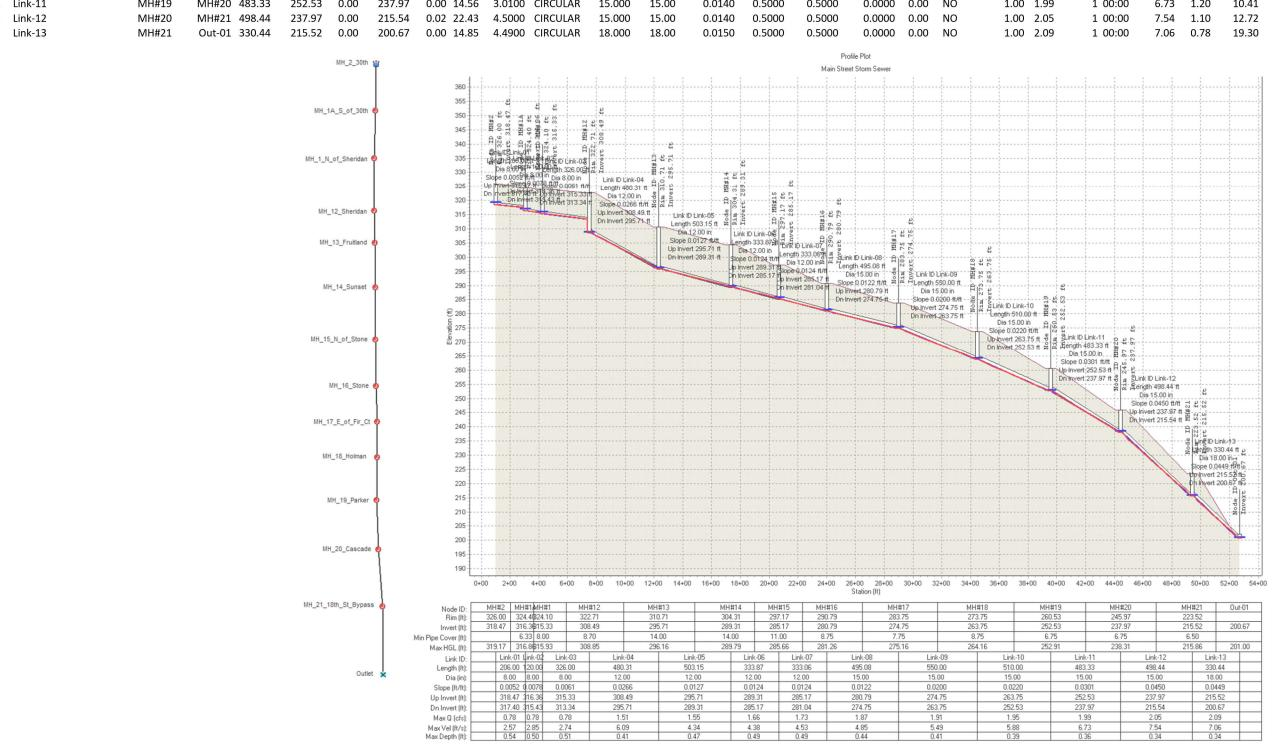


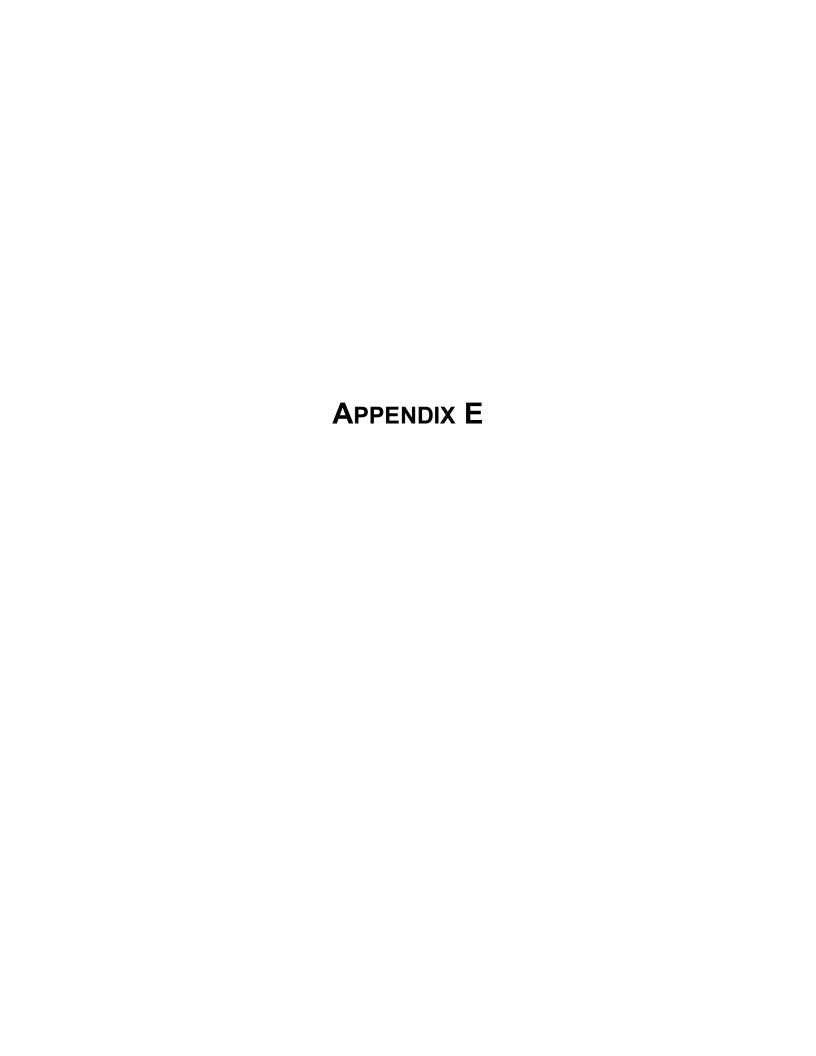


Enetai - Fisher Plat: Sanitary Sewer Capacity Analysis
Appendix D: 1 of 1

## Baseline Report at Average Density

SN Element	Description From (Inlet)	To (Outlet) Length	Inlet	Inlet	Outlet (	Outlet Total	Average	Pipe	Pipe	Pipe	Manning's	Entrance E	xit/Bend A	dditional	Initial	Flap Le	engthening Peak	Time of	Max	Travel	Design	Max Flow /	Max	Total	Max	Reported
ID	Node	Node	Invert	Invert	Invert	Invert Drop	Slope	Shape	Diameter	Width	Roughness	Losses	Losses	Losses	Flow	Gate	Factor Flow	Peak	Flow	Time	Flow	Design Flow	low Depth /	Time	Flow	Condition
			Elevation	Offset E	levation	Offset			or Height									Flow	Velocity		Capacity	Ratio	Total Depth S	urcharged [	epth	
																		Occurrence					Ratio			
		(ft)	(ft)	(ft)	(ft)	(ft) (ft)	(%)		(inches)	(inches)					(cfs)		(cfs)	(days hh:mm)	(ft/sec)	(min)	(cfs)			(min)	(ft)	
1 Link-01	MH#2	MH#1A 206.00	318.47	0.00	317.40	1.04 1.07	0.5200	CIRCULAR	8.040	8.04	0.0150	0.5000	0.5000	0.0000	0.00	NO	1.00 0.78	1 00:00	2.57	1.34	0.75	1.03	0.81	0.00	0.54 💡	> CAPACITY
2 Link-02	MH#1A	MH#1 120.00	316.36	0.00	315.43	0.10 0.93	0.7800	CIRCULAR	8.040	8.04	0.0150	0.5000	0.5000	0.0000	0.00	NO	1.00 0.78	1 00:00	2.85	0.70	0.92	0.85	0.75	0.00	0.50	Calculated
3 Link-03	MH#1	MH#12 326.00	315.33	0.00	313.34	4.85 1.99	0.6100	CIRCULAR	8.040	8.04	0.0150	0.5000	0.5000	0.0000	0.00	NO	1.00 0.78	1 00:00	2.74	1.98	0.82	0.95	0.76	0.00	0.51	Calculated
4 Link-04	MH#12	MH#13 480.31	308.49	0.00	295.71	0.00 12.78	2.6600	CIRCULAR	12.000	12.00	0.0140	0.5000	0.5000	0.0000	0.00	NO	1.00 1.51	1 00:00	6.09	1.31	5.40	0.28	0.41	0.00	0.41	Calculated
5 Link-05	MH#13	MH#14 503.15	295.71	0.00	289.31	0.00 6.40	1.2700	CIRCULAR	12.000	12.00	0.0140	0.5000	0.5000	0.0000	0.00	NO	1.00 1.55	1 00:00	4.34	1.93	3.73	0.42	0.47	0.00	0.47	Calculated
6 Link-06	MH#14	MH#15 333.87	289.31	0.00	285.17	0.00 4.14	1.2400	CIRCULAR	12.000	12.00	0.0140	0.5000	0.5000	0.0000	0.00	NO	1.00 1.66	1 00:00	4.38	1.27	3.68	0.45	0.49	0.00	0.49	Calculated
7 Link-07	MH#15	MH#16 333.06	285.17	0.00	281.04	0.25 4.13	1.2400	CIRCULAR	12.000	12.00	0.0140	0.5000	0.5000	0.0000	0.00	NO	1.00 1.73	1 00:00	4.53	1.23	3.68	0.47	0.49	0.00	0.49	Calculated
8 Link-08	MH#16	MH#17 495.08	280.79	0.00	274.75	0.00 6.04	1.2200	CIRCULAR	15.000	15.00	0.0140	0.5000	0.5000	0.0000	0.00	NO	1.00 1.87	1 00:00	4.85	1.70	6.63	0.28	0.35	0.00	0.44	Calculated
9 Link-09	MH#17	MH#18 550.00	274.75	0.00	263.75	0.00 11.00	2.0000	CIRCULAR	15.000	15.00	0.0140	0.5000	0.5000	0.0000	0.00	NO	1.00 1.91	1 00:00	5.49	1.67	8.48	0.22	0.33	0.00	0.41	Calculated
10 Link-10	MH#18	MH#19 510.00	263.75	0.00	252.53	0.00 11.22	2.2000	CIRCULAR	15.000	15.00	0.0140	0.5000	0.5000	0.0000	0.00	NO	1.00 1.95	1 00:00	5.88	1.45	8.90	0.22	0.32	0.00	0.39	Calculated
11 Link-11	MH#19	MH#20 483.33	252.53	0.00	237.97	0.00 14.56	3.0100	CIRCULAR	15.000	15.00	0.0140	0.5000	0.5000	0.0000	0.00	NO	1.00 1.99	1 00:00	6.73	1.20	10.41	0.19	0.29	0.00	0.36	Calculated
12 Link-12	MH#20	MH#21 498.44	237.97	0.00	215.54	0.02 22.43	4.5000	CIRCULAR	15.000	15.00	0.0140	0.5000	0.5000	0.0000	0.00	NO	1.00 2.05	1 00:00	7.54	1.10	12.72	0.16	0.27	0.00	0.34	Calculated
13 Link-13	MH#21	Out-01 330.44	215.52	0.00	200.67	0.00 14.85	4.4900	CIRCULAR	18.000	18.00	0.0150	0.5000	0.5000	0.0000	0.00	NO	1.00 2.09	1 00:00	7.06	0.78	19.30	0.11	0.22	0.00	0.34	Calculated



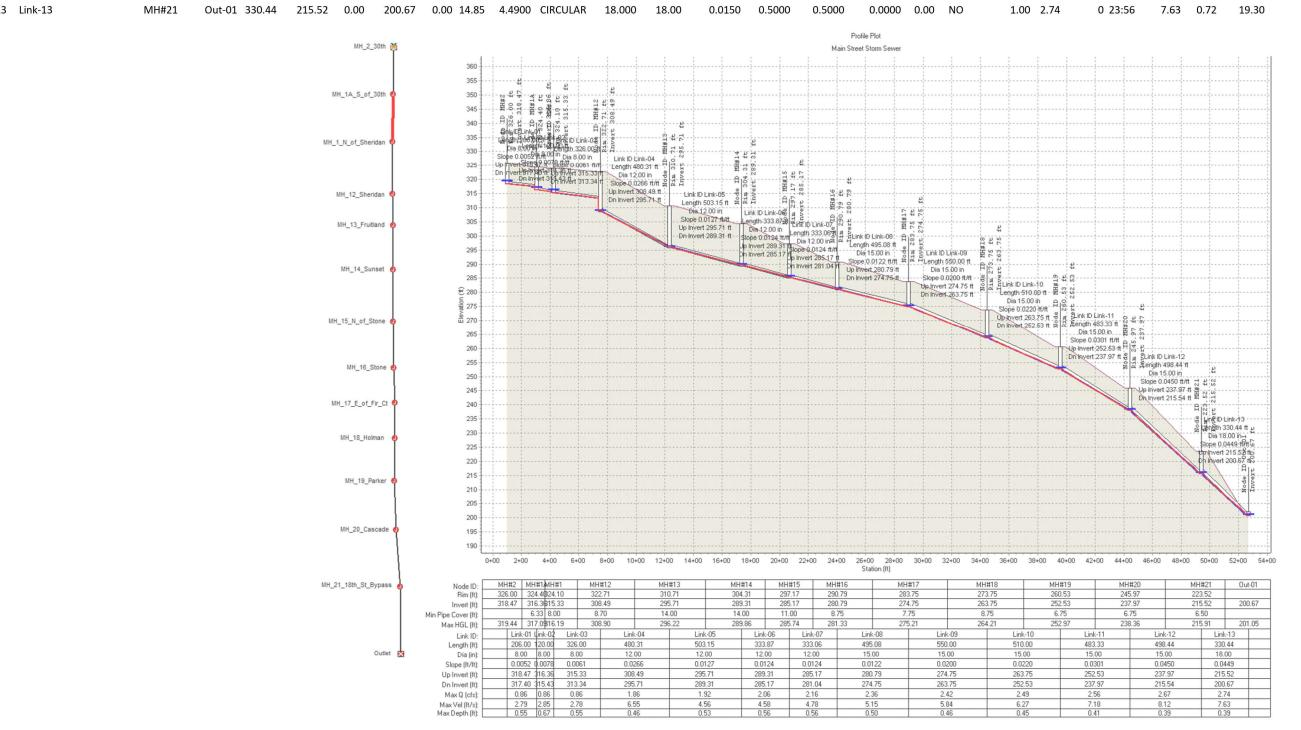


Enetai - Fisher Plat: Sanitary Sewer Capacity Analysis

Appendix E: 1 of 1

## Baseline Report at Maximum Density

SN Element Description	From (Inlet) T	o (Outlet) Length	Inlet	Inlet	Outlet (	Outlet To	al Average	Pipe	Pipe	Pipe	Manning's	Entrance l	xit/Bend A	Additional Initial	Flap L	engthening Peak	Time of	Max	Travel	Design	Max Flow /	Max	Total	Max	Reported
ID	Node	Node	Invert	Invert	Invert	Invert Dr	p Slope	Shape	Diameter	Width	Roughness	Losses	Losses	Losses Flow	Gate	Factor Flow	Peak	Flow	Time	Flow [	Design Flow F	low Depth /	Time	Flow	Condition
			Elevation	Offset E	levation	Offset			or Height								Flow	Velocity	,	Capacity	Ratio	Total Depth S	urcharged I	Depth	
																	Occurrence					Ratio			
		(ft)	(ft)	(ft)	(ft)	(ft) (	t) (%	(	(inches)	(inches)				(cfs)		(cfs)	(days hh:mm)	(ft/sec)	(min)	(cfs)			(min)	(ft)	
1 Link-01	MH#2	MH#1A 206.00	318.47	0.00	317.40	1.04 1.	7 0.5200	CIRCULAR	8.040	8.04	0.0150	0.5000	0.5000	0.0000 0.00	NO	1.00 0.86	1 00:00	2.79	1.23	0.75	1.14	0.83	0.00	0.55	> CAPACITY
2 Link-02	MH#1A	MH#1 120.00	316.36	0.00	315.43	0.10 0.	3 0.7800	CIRCULAR	8.040	8.04	0.0150	0.5000	0.5000	0.0000 0.00	NO	1.00 0.86	1 00:00	2.85	0.70	0.92	0.93	1.00	8.00	0.67	SURCHARGED
3 Link-03	MH#1	MH#12 326.00	315.33	0.00	313.34	4.85 1.	9 0.6100	CIRCULAR	8.040	8.04	0.0150	0.5000	0.5000	0.0000 0.00	NO	1.00 0.86	1 00:00	2.78	1.95	0.82	1.05	0.83	0.00	0.55	> CAPACITY
4 Link-04	MH#12	MH#13 480.31	308.49	0.00	295.71	0.00 12.	8 2.6600	CIRCULAR	12.000	12.00	0.0140	0.5000	0.5000	0.0000 0.00	NO	1.00 1.86	1 00:00	6.55	1.22	5.40	0.35	0.46	0.00	0.46	Calculated
5 Link-05	MH#13	MH#14 503.15	295.71	0.00	289.31	0.00 6.	0 1.2700	CIRCULAR	12.000	12.00	0.0140	0.5000	0.5000	0.0000 0.00	NO	1.00 1.92	0 23:51	4.56	1.84	3.73	0.51	0.53	0.00	0.53	Calculated
6 Link-06	MH#14	MH#15 333.87	289.31	0.00	285.17	0.00 4.	4 1.2400	CIRCULAR	12.000	12.00	0.0140	0.5000	0.5000	0.0000 0.00	NO	1.00 2.06	0 23:51	4.58	1.21	3.68	0.56	0.56	0.00	0.56	Calculated
7 Link-07	MH#15	MH#16 333.06	285.17	0.00	281.04	0.25 4.	3 1.2400	CIRCULAR	12.000	12.00	0.0140	0.5000	0.5000	0.0000 0.00	NO	1.00 2.16	0 23:52	4.78	1.16	3.68	0.59	0.56	0.00	0.56	Calculated
8 Link-08	MH#16	MH#17 495.08	280.79	0.00	274.75	0.00 6.	4 1.2200	CIRCULAR	15.000	15.00	0.0140	0.5000	0.5000	0.0000 0.00	NO	1.00 2.36	0 23:52	5.15	1.60	6.63	0.36	0.40	0.00	0.50	Calculated
9 Link-09	MH#17	MH#18 550.00	274.75	0.00	263.75	0.00 11.	0 2.0000	CIRCULAR	15.000	15.00	0.0140	0.5000	0.5000	0.0000 0.00	NO	1.00 2.42	0 23:53	5.84	1.57	8.48	0.28	0.37	0.00	0.46	Calculated
10 Link-10	MH#18	MH#19 510.00	263.75	0.00	252.53	0.00 11.	2 2.2000	CIRCULAR	15.000	15.00	0.0140	0.5000	0.5000	0.0000 0.00	NO	1.00 2.49	0 23:54	6.27	1.36	8.90	0.28	0.36	0.00	0.45	Calculated
11 Link-11	MH#19	MH#20 483.33	252.53	0.00	237.97	0.00 14.	6 3.0100	CIRCULAR	15.000	15.00	0.0140	0.5000	0.5000	0.0000 0.00	NO	1.00 2.56	0 23:55	7.18	1.12	10.41	0.25	0.33	0.00	0.41	Calculated
12 Link-12	MH#20	MH#21 498.44	237.97	0.00	215.54	0.02 22.	3 4.5000	CIRCULAR	15.000	15.00	0.0140	0.5000	0.5000	0.0000 0.00	NO	1.00 2.67	0 23:56	8.12	1.02	12.72	0.21	0.31	0.00	0.39	Calculated
13 Link-13	MH#21	Out-01 330.44	215.52	0.00	200.67	0.00 14.	5 4.4900	CIRCULAR	18.000	18.00	0.0150	0.5000	0.5000	0.000 0.00	NO	1.00 2.74	0 23:56	7.63	0.72	19.30	0.14	0.26	0.00	0.39	Calculated

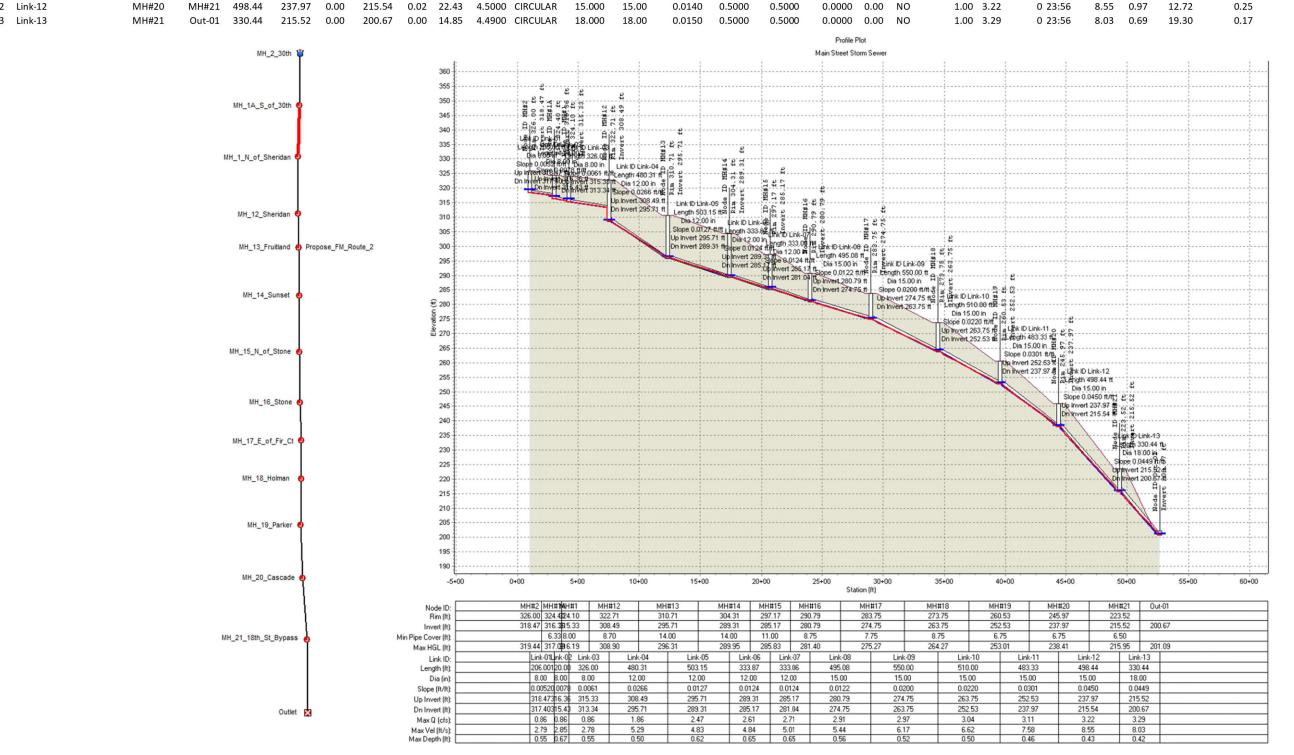


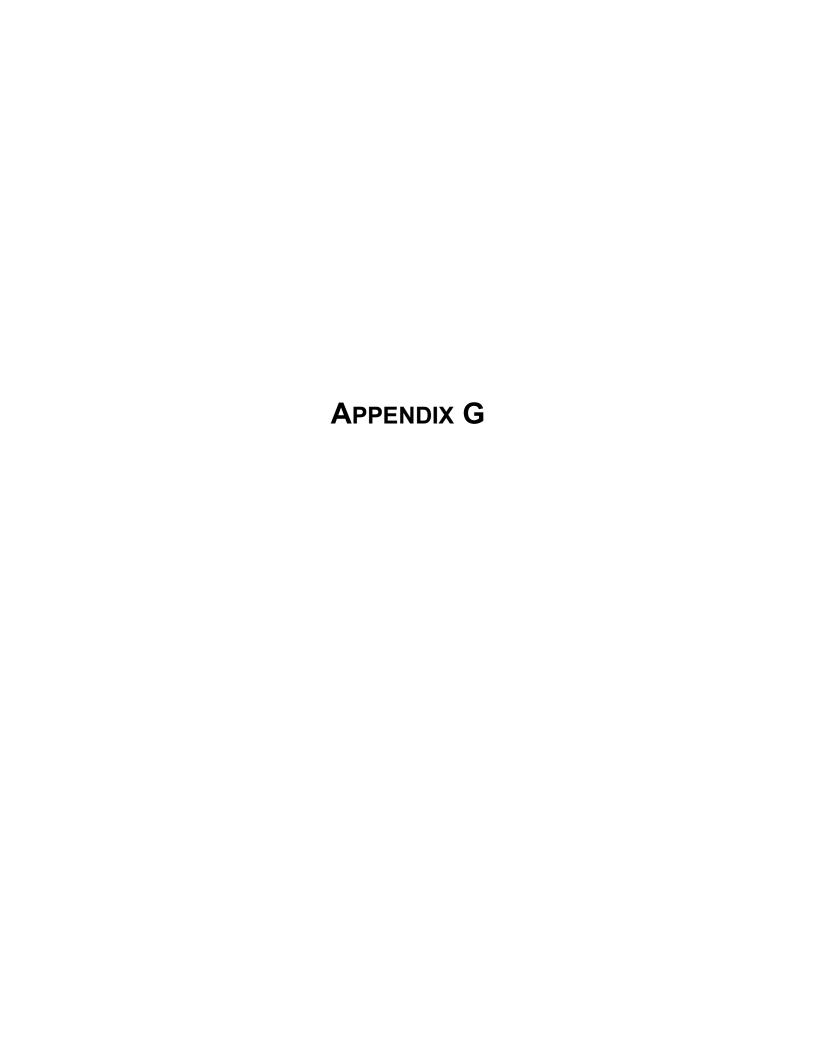


# Enetai - Fisher Plat: Sanitary Sewer Capacity Analysis

# Preferred Route #2 Analysis Baseline Flow + Pumping Station Peak Design Flow

																9 0.0			J. J											
S	N Elen	nent Description	From (Inlet)	Γο (Outlet)	Length	Inlet	Inlet	Outlet (	Outlet	Total	Average	Pipe	Pipe	Pipe	Manning's	Entrance	Exit/Bend	Additional	Initial	Flap Leng	gthening Peak	Time of	Max	Travel	Design	Max Flow /	Max	Total	Max	Reported
		ID	Node	Node		Invert	Invert	Invert	Invert	Drop	Slope	Shape [	Diameter	Width	Roughness	Losses	Losses	Losses	Flow	Gate	Factor Flow	Peak	Flow	Time	Flow D	esign Flow	Flow Depth /	Time	Flow	Condition
						Elevation	Offset E	Elevation (	Offset				or Height									Flow	Velocity	10	Capacity	Ratio	Total Depth Si	rcharged I	Depth	
																						Occurrence					Ratio			
					(ft)	(ft)	(ft)	(ft)	(ft)	(ft)	(%)		(inches)	(inches)					(cfs)		(cfs)	(days hh:mm)	(ft/sec)	(min)	(cfs)			(min)	(ft)	
	1 Lin	k-01	MH#2	MH#1A	206.00	318.47	0.00	317.40	1.04	1.07	0.5200	CIRCULAR	8.040	8.04	0.0150	0.5000	0.5000	0.0000	0.00	NO	1.00 0.86	1 00:00	2.79	1.23	0.75	1.14	0.83	0.00	0.55	> CAPACITY
	2 Lin	k-02	MH#1A	MH#1	120.00	316.36	0.00	315.43	0.10	0.93	0.7800	CIRCULAR	8.040	8.04	0.0150	0.5000	0.5000	0.0000	0.00	NO	1.00 0.86	1 00:00	2.85	0.70	0.92	0.93	1.00	8.00	0.67	URCHARGED
	3 Lin	k-03	MH#1	MH#12	326.00	315.33	0.00	313.34	4.85	1.99	0.6100	CIRCULAR	8.040	8.04	0.0150	0.5000	0.5000	0.0000	0.00	NO	1.00 0.86	1 00:00	2.78	1.95	0.82	1.05	0.83	0.00	0.55	> CAPACITY
	4 Lin	k-04	MH#12	MH#13	480.31	308.49	0.00	295.71	0.00	12.78	2.6600	CIRCULAR	12.000	12.00	0.0140	0.5000	0.5000	0.0000	0.00	NO	1.00 1.86	1 00:00	5.29	1.51	5.40	0.35	0.50	0.00	0.50	Calculated
	5 Lin	k-05	MH#13	MH#14	503.15	295.71	0.00	289.31	0.00	6.40	1.2700	CIRCULAR	12.000	12.00	0.0140	0.5000	0.5000	0.0000	0.00	NO	1.00 2.47	0 23:50	4.83	1.74	3.73	0.66	0.62	0.00	0.62	Calculated
	6 Lin	k-06	MH#14	MH#15	333.87	289.31	0.00	285.17	0.00	4.14	1.2400	CIRCULAR	12.000	12.00	0.0140	0.5000	0.5000	0.0000	0.00	NO	1.00 2.61	0 23:51	4.84	1.15	3.68	0.71	0.65	0.00	0.65	Calculated
	7 Lin	k-07	MH#15	MH#16	333.06	285.17	0.00	281.04	0.25	4.13	1.2400	CIRCULAR	12.000	12.00	0.0140	0.5000	0.5000	0.0000	0.00	NO	1.00 2.71	0 23:52	5.01	1.11	3.68	0.74	0.65	0.00	0.65	Calculated
	8 Lin	k-08	MH#16	MH#17	495.08	280.79	0.00	274.75	0.00	6.04	1.2200	CIRCULAR	15.000	15.00	0.0140	0.5000	0.5000	0.0000	0.00	NO	1.00 2.91	0 23:52	5.44	1.52	6.63	0.44	0.45	0.00	0.56	Calculated
	9 Lin	k-09	MH#17	MH#18	550.00	274.75	0.00	263.75	0.00	11.00	2.0000	CIRCULAR	15.000	15.00	0.0140	0.5000	0.5000	0.0000	0.00	NO	1.00 2.97	0 23:53	6.17	1.49	8.48	0.35	0.41	0.00	0.52	Calculated
1	0 Lin	k-10	MH#18	MH#19	510.00	263.75	0.00	252.53	0.00	11.22	2.2000	CIRCULAR	15.000	15.00	0.0140	0.5000	0.5000	0.0000	0.00	NO	1.00 3.04	0 23:54	6.62	1.28	8.90	0.34	0.40	0.00	0.50	Calculated
1	1 Lin	k-11	MH#19	MH#20	483.33	252.53	0.00	237.97	0.00	14.56	3.0100	CIRCULAR	15.000	15.00	0.0140	0.5000	0.5000	0.0000	0.00	NO	1.00 3.11	0 23:55	7.58	1.06	10.41	0.30	0.37	0.00	0.46	Calculated
1	2 Lin	k-12	MH#20	MH#21	498.44	237.97	0.00	215.54	0.02	22.43	4.5000	CIRCULAR	15.000	15.00	0.0140	0.5000	0.5000	0.0000	0.00	NO	1.00 3.22	0 23:56	8.55	0.97	12.72	0.25	0.35	0.00	0.43	Calculated
1	3 Lin	k-13	MH#21	Out-01	330.44	215.52	0.00	200.67	0.00	14.85	4.4900	CIRCULAR	18.000	18.00	0.0150	0.5000	0.5000	0.0000	0.00	NO	1.00 3.29	0 23:56	8.03	0.69	19.30	0.17	0.28	0.00	0.42	Calculated





## **Force Main Sizing Check**

 $\boldsymbol{Prob}$  determine the total head loss, system curve, and pump curves

Give Input Fields in Blue/Highlighted

Assu maximum flow

Solution:

**Head Loss** - using Hazen-Williams formula with various flows

$$H_L=(10.44)*L*Q^{1.85}/(C_h^{1.85}*d^{4.8655})$$

LS fittings	Equiv	. Length o	f Pipe
	4"	6"	8"
(pump)			
90 Elbow	10.1	15.2	20
90 Elbow	10.1	15.2	20
Check Valve	33.6	50.5	33.3
Gate Valve	2.4	3.5	4.5
90 Elbow	10.1	15.2	20
Tee	20.1	30.3	39.9
Gate Valve	2.4	3.5	4.5
Meter	2.4	3.5	4.5
(force main)			
	91.2	136.9	146.7

Original
Length of
Pipe = 3960

Total L(ft) = 4096.9

	Upper	
	Range	
	of	
	Output	
	Table	
L (ft)	Q (gpm)	C <sub>h</sub>
4096.9	250	150
		Range of Output Table L (ft) Q (gpm)

L= length (ft)
Q=flow (gpm)
C<sub>h</sub>= roughness coefficient
d=pipe inside diameter (in)

Nominal ID
(in)
4
6
8

## **Force Main Sizing Check**

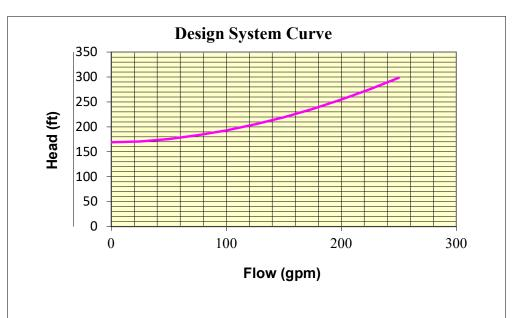
System Curves for various size force mains

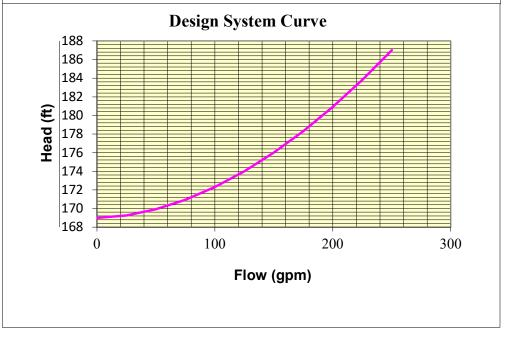
Output Field	s		
	Dynamic	Static	Total H <sub>L</sub>
Q (gpm)	H <sub>L</sub> (ft)	H <sub>∟</sub> (ft)	(ft)
0	0.00	169	169.00
25	1.83	169	170.83
50	6.59	169	175.59
75	13.96	169	182.96
100	23.77	169	192.77
125	35.92	169	204.92
150	50.33	169	219.33
175	66.94	169	235.94
200	85.70	169	254.70
225	106.56	169	275.56
250	129.50	169	298.50

Nomimal ID (in) 4

Output Field	s		
Q (gpm)	Dynamic H <sub>L</sub> (ft)	Static H <sub>L</sub> (ft)	Total H <sub>∟</sub> (ft)
0	0.00	169	169.00
25	0.25	169	169.25
50	0.92	169	169.92
75	1.94	169	170.94
100	3.31	169	172.31
125	5.00	169	174.00
150	7.00	169	176.00
175	9.31	169	178.31
200	11.92	169	180.92
225	14.82	169	183.82
250	18.01	169	187.01

Nominal ID (in) 6

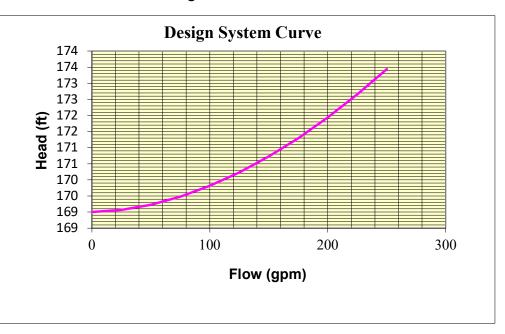





# Force Main Sizing Check

Output Field	s		
Q (gpm)	Dynamic H <sub>L</sub> (ft)	Static H <sub>L</sub> (ft)	Total H <sub>∟</sub> (ft)
0	0.00	169	169.00
25	0.06	169	169.06
50	0.23	169	169.23
75	0.48	169	169.48
100	0.82	169	169.82
125	1.23	169	170.23
150	1.73	169	170.73
175	2.30	169	171.30
200	2.94	169	171.94
225	3.66	169	172.66
250	4.44	169	173.44

Nomimal id (in) 8





**Problem:** determine the total head loss, system curve, and pump curves **Given:** Input Fields in Blue/Highlighted, Calculated values in Red

Assume: Peak flow

Solution:

Head Loss - using Hazen-Williams formula with various flows

$$H_L$$
=(10.44)\*L\*Q<sup>1.85</sup>/( $C_h^{1.85*}d^{4.8655}$ )

LS fittings	Equiv. Length of Pipe*			
	4"	6"	8"	
(pump)				
90 Elbow	10.1	15.2	20	
90 Elbow	10.1	15.2	20	
Check Valve	33.6	50.5	33.3	
Gate Valve (open)	2.4	3.5	4.5	
90 Elbow	10.1	15.2	20	
Tee	20.1	30.3	39.9	
Gate Valve (open)	2.4	3.5	4.5	
Meter	2.4	3.5	4.5	
(force main)				
,	91.2	136.9	146.7	

Original Length of Pipe =

Total L(ft) = 4096.9

\* Source = Handbook of PVC Pipe Design & Construction Table 9.1 and Figure 9.2

3960

IPS - Pipe Size	OD Size	Wall Thickness	Pressure / Rating	Ave. ID
4"	4.500	0.409	SDR 11, 160 psi	3.682
4"	4.500	0.265	SDR 17, 100 psi	3.970
6"	6.625	0.602	SDR 11, 160 psi	5.421
6"	6.625	0.390	SDR 17, 100 psi	5.845
8"	8.625	0.784	SDR 11, 160 psi	7.057
8"	8.625	0.507	SDR 17, 100 psi	7.611
10"	10.750	0.997	SDR 11, 160 psi	8.756
10"	10.750	0.632	SDR 17, 100 psi	9.486

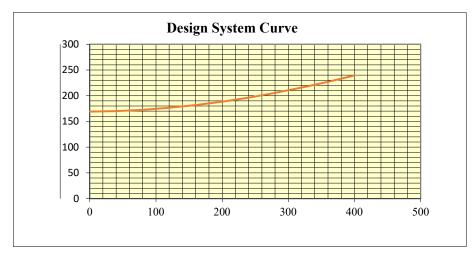
Input Fields		Upper Range of Output Table		
Static Head (ft)	L (ft)	Q (gpm)	C <sub>h</sub>	id (in)
169	4096.9	400	150	5.421

L= length (ft)
Q=flow (gpm)
C<sub>h</sub>= roughness coefficient
d=pipe inside diameter (in)

6" SDR 11, 160 psi

### System Curve

Output Fields			
Q (gpm)	Dynamic H <sub>L</sub> (ft)	Static H <sub>L</sub> (ft)	Total H <sub>L</sub> (ft)
0	0.00	169	169.00
40	0.99	169	169.99
80	3.58	169	172.58
120	7.59	169	176.59
160	12.92	169	181.92
200	19.53	169	188.53
240	27.36	169	196.36
280	36.39	169	205.39
320	46.59	169	215.59
360	57.93	169	226.93
400	70.39	169	239.39

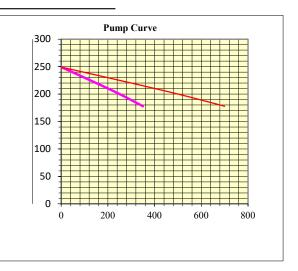


Pump Curve - Input Data from manufacturers Literature

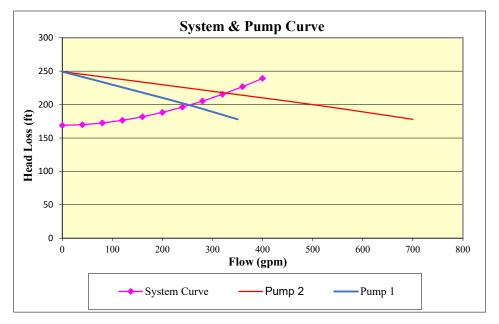
Pump: Flygt 1330S-4X.263.S78.230

30 Hp three phase, 230 volt

In	put Fields	7
x-axis	y-axis	Crv 2 x-axis
Q (gpm)	Total Head (ft)	Q (gpm)
1.0	249.0	2.0
150.0	220.0	300.0
250.0	200.0	500.0
350.0	178.0	700.0



System & Pump Curve - Pump Data from manufacturers Literature



Input Fields		Upper Range of Output Table		
Static Head (ft)	L (ft)	Q (gpm)	C <sub>h</sub>	id (in)
169	4096.9	400	150	5.421

Pump: Flygt 1330S-4X.263.S78.230 30 Hp three phase, 230 volt

Pipe: 6" SDR 11, 160 psi

Velocity:				Note:	
Single Pump	Optimum Flow	250	gpm	Flow needed to	maintain
(from	above curves)			3.0	ft/s
	Velocity =	3.48	ft/s	216	gpm

<b>Pump Station Sizing</b>		Fisher Plat	12-Sep-23
Design Criteria <u>Septage Flows</u> Peak Flow  Average Daily Flow	247 62	gpm gpm	
Lift Station Target Operating Volume Operating Volume (V) = t V =	x Q / 4 625	gal	per Orange Book
where: Time Between Starts (t) Pump Output Flow (1 pump) (Q)	10 250	min gpm	per City staff
Design Wet Well Sizing Diameter - I.D. Operating Depth	8 3.3	ft ft	per City staff
Operating Volume  Pump Data (1 pump)	1241	gal	exceeds target volume  Lead Pump only
Pump Output Flow (1 pump) Pump Run Time	250	gpm	Lead I dilip only
w/o inlet flow	5.0	min	
Combined Pump Data (2 pump Pump Output Flow Pump Run Time	os) 325	gpm	Lead + Lag Pumps
w/o inlet flow	3.8	min	
Peak Hour Flow Rate			Lead Pump only
Peak Flow	247	gpm	
Pump Run Time w/ inlet flows	446.6	min	
LS Fill Time	5.02	min	
Pump Run Frequency	6.01	runs / hr	
Average Daily Flow Rate			Lead Pump only
Average Daily Flow Pump Run Time	62	gpm	
w/ inlet flows	6.6	min	
LS Fill Time	20.08	min	
Pump Frequency	2.40	runs / hr	
Two Pumps Running at Peak Flo	w Rate		Lead + Lag Pumps
Peak Flow Pump Run Time	247	gpm	
w/ inlet flows	16.0	min	
LS Fill Time	5.02	min	
Pump Frequency	2.86	runs / hr	
One cycle every	21.0	min	
	0.35	hr	

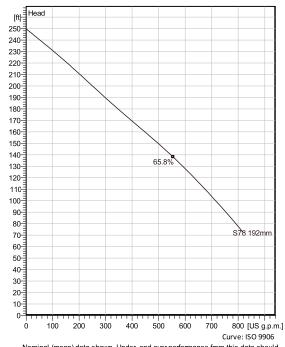
Submersible pumps for sewage and surface water within municipal and commercial building applications. Non-clog impellers are designed to maintain reliable performance at sustained efficiency.

# Steady

#### Technical specification



Water, pure [100%],39.2 °F,62.43 lb/ft³,1.6888E-5 ft²/s Curves according to:



Nominal (mean) data shown. Under- and over-performance from this data should be expected due to standard manufacturing tolerances. Please consult your local Flygt representative for performance guarantees.

9/13/2023

#### Configuration

K1330.181 25-18-2ZA-W 30hp

Installation type Wet well kit

Impeller diameter

Discharge diameter 4 inch

192 mm

#### **Pump information**

Impeller diameter

192 mm

Discharge diameter

4 inch

Inlet diameter

Maximum operating

**354€**¢pm

Number of blades

#### **Materials**

Impeller Grey cast iron

Stator housing material

Grey cast iron

Xylect-21129287 Created by Matt Rasmusson Project Last update

Block 0 Created on 9/13/2023

Steady

#### 1330S-4X.263.S78.230

#### Technical specification

K1330.181 25-18-2ZA-W 30hp

#### **Motor - General**

Motor number

Phases

Rated speed 3540 rpm

30 hp

Rated power

Starts per hour max.

ATEX approved Number of poles Rated current Stator variant 67 A

Rated voltage Type of Duty Frequency Insulation class 230 V

#### **Motor - Technical**

Power factor - 1/2 Load

0.86

Power factor - 1/1 Load Motor efficiency - 1/1 Load

1.6 lb ft2

Starting current, direct starting

Total moment of inertia

Motor efficiency - 3/4 Load Power factor - 3/4 Load 585 A 92.1 %

Motor efficiency - 1/2 Load  $91.6\,\%$ 

Starting current, star-delta 195 A

0.78

Project Xylect-21129287 Created by Matt Rasmusson 9/13/2023 Last update Block 0 Created on 9/13/2023

User group(s) Program version Data version 69.0 - 5/15/2023 (Build 33) 8/23/2023 9:00 A8P8

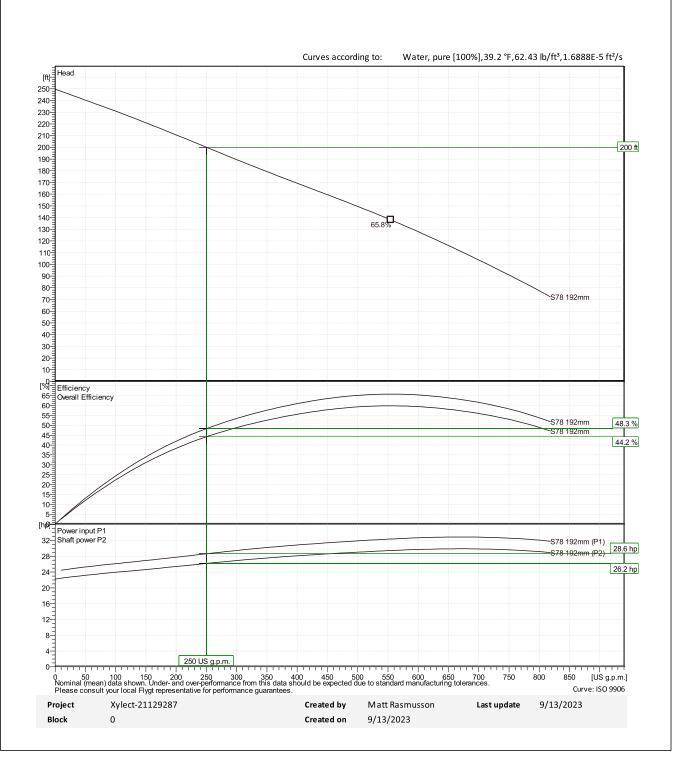
#### Performance curve

#### **Duty point**

 Flow
 Head

 250 US g.p.m.
 200 ft

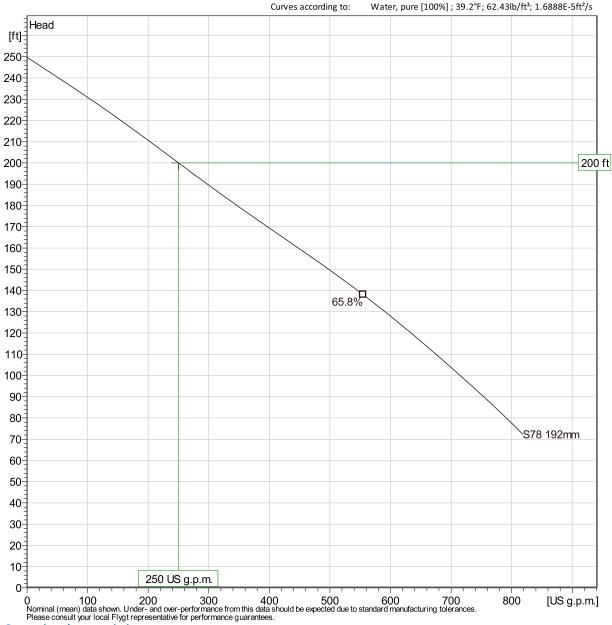




**Duty Analysis** 







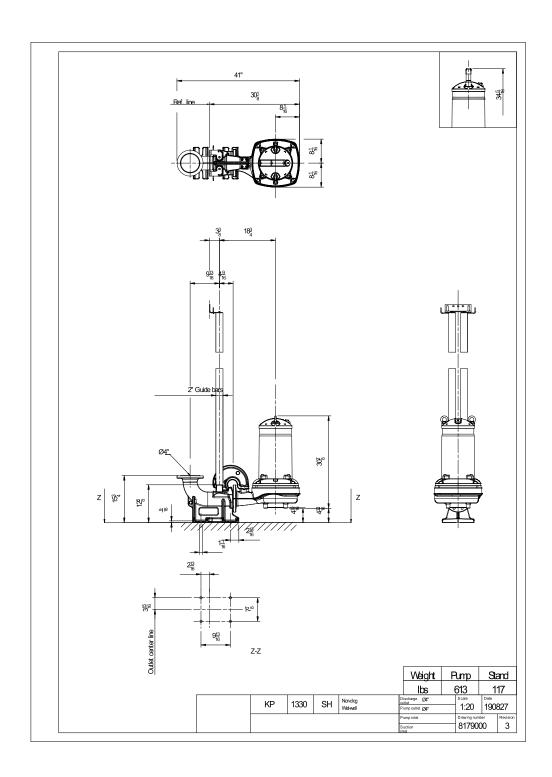
**Operating characteristics** 

Pumps / Systems	Flow	Head	Shaft power	Flow	Head	Shaft power	Hydr.eff.	Specific Energy	NPSHre
1	250 US g.p.m.	200 ft	26.2 hp	250 US g.p.m.	200 ft	26.2 hp	48.3 %	1420 kWh/US M	

9/13/2023 Project Created by Matt Rasmusson Last update Xylect-21129287 9/13/2023 Block Created on

Dimensional drawing

# Steady



Project Xylect-21129287 Created by Matt Rasmusson

Block 0 Created on 9/13/2023 Last update 9/13/2023

Return Address: City Clerk

City of Bremerton

345 Sixth Street, Suite 100 Bremerton, WA 98337

#### AUDITOR/RECORDER'S INDEXING FORM

Document Title(s): 1. Outside Utilities Agreemen	nt			
Reference Number(s) of Documents assigned or released: ${ m N/A}$				
Grantor(s): 1.				
Additional names on page	of document.			
Grantee(s): 1. The City of Bremerton				
Additional names on page	of document.			
Legal Description: (abbreviated)				
Additional legal is on page	of document.			
Assessor's Property Tax Parcel/Account Number:				
Project Name:				

## **OUTSIDE UTILITIES AGREEMENT**

**WHEREAS** the Bremerton Municipal Code requires property outside the city boundaries to support annexation to the City of Bremerton as a condition for receiving City utilities (BMC 15.02.040 and 15.03.040); and

**WHEREAS** the City of Bremerton has a primary obligation to its citizens to allocate limited service resources for adequate growth and development within the City; and

**WHEREAS** the undersigned, as owner of a parcel outside the City of Bremerton, has made application for city utilities;

**NOW, THEREFORE,** the undersigned owner (hereinafter "Owner") of real property located in Bremerton, Kitsap County, Washington, (hereinafter "Property"), legally described as:

#### SEE ATTACHED EXHIBIT A

and the City of Bremerton (hereinafter "City"), in consideration of the mutual covenants set forth herein including the furnishing of utility services by the City of Bremerton, do hereby promise and agree as follows:

- 1. <u>Services Provided</u>. City of Bremerton shall provide utility services consistent with service areas defined by the City comprehensive utility plans as amended, and terms and conditions of a current Letter of Availability from the Bremerton Utilities Department.
- 2. <u>Rates and Charges</u>. Owner shall pay when due all connection charges, assessments, and rates established for city utility services by City ordinance for the Owner's user class.
- 3. <u>Use</u>. Development of the property described above shall comply with the uses and development standards of City of Bremerton comprehensive land use plan adopted pursuant to RCW 35.13.177 and any adopted subdivision and street standards of the City of Bremerton.
  - 4. Utility Improvements.
- 5. <u>Annexation</u>. Owner, by signing below, grants to the City of Bremerton a Limited Power of Attorney to include this Agreement as Owner's consent to the annexation of the Property as part of any Notice of Intent or Petition for Annexation presented to the City of Bremerton.

The annexation petition supported by this Power may include proportional assumption of the City indebtedness by the area to be annexed. The petition shall require the concurrent adoption of land uses designated in any urban fringe comprehensive plan approved for the annexation area pursuant to RCW 35.13.177, or if none has been adopted, the land uses for annexed property as set forth in the Bremerton Zoning Code as amended.

This Power of Attorney is nonrevocable.

6.	Enforcement.	Violation of this Agreement may result in the immediate termination
of utility servi	ces to the above	-described property as well as other remedies provided by law.

7. <u>Covenants</u>. The undersigned further agrees that this Agreement and the promise made herein constitute a covenant running with the land and shall be binding upon the undersigned and his heirs, successors, and assigns, and that this Agreement shall be filed for record in the office of the Kitsap County Auditor.

OWNER(S):		
DATED:	BY:	
	Owner	
	BY:	
personally appeared to be the individual(s) described in acknowledged that he/she/they signed the uses and purposes therein mention	ndersigned, a Notary Public in and for the State of Washingto	vn nd or
	Notary Public in and for the State of Washington residing at: My appointment expires:	1,

### **CITY OF BREMERTON**

DATED:	BY:
	BY: Greg Wheeler, Mayor
DEPARTMENTAL APPROVAL:	
Thomas Knuckey Director of Public Works and Utilities	
Director of ruene works and canales	
APPROVED AS TO FORM:	
	<del>-</del>
Kylie J. Finnell, Bremerton City Attorney	
Angela Hoover, City Clerk	

 $R: Legal \land Egal \land Ega$ 

# **EXHIBIT A**

**From:** Sarah Palama-Hoffer <<u>sarahpalama@gmail.com</u>>

Sent: Monday, October 9, 2023 5:41 PM

**To:** Janelle Hitch < <u>Janelle.Hitch@ci.bremerton.wa.us</u>>

Cc: City Council < City.Council@ci.bremerton.wa.us>; Ned Lever < Ned.Lever@ci.bremerton.wa.us>;

Thomas Knuckey < Thomas.Knuckey@ci.bremerton.wa.us >

Subject: Re: Fischer property sewer proposal

Hello(again),

Reading through your email I would also like clarification on your statement that reads, "if the city decides annexation is not feasible"......

The community has already been polled and rejected the idea of annexation. It's not that this is "not feasible", it's more than the community has overwhelmingly rejected the idea already so saying it's "not feasible", is incorrect. The developer is trying to use a municipal code exception because annexation is not an option.

Also, you said "rates will be adjusted" to pay for the cost and maintenance of this new system. By "adjusted" do you mean "increased" for City of Bremerton residents?? So COB residents will have to pay higher rates to cover maintenance costs for a system that doesn't even serve COB property??!! You stated the extension is also for the "benefit" of surrounding areas...How would this benefit any of us if we were forced to pay into sewer because of septic failure, home renovations, etc. I doubt anyone has large amounts of extra funding laying around for tapping into city sewer.

Hoping for clarification on these questions and the questions I emailed earlier today. Thank you.

Sarah Palama-Hoffer

On Mon, Oct 9, 2023 at 3:30 PM Janelle Hitch <Janelle.Hitch@ci.bremerton.wa.us> wrote:

Ms. Palama-Hoffer,

Please see my responses below in red. I have copied the City Council to inform them on the community interest in this matter.

Thanks,

Janelle Hitch, P.E.

Managing Engineer – Development

Public Works & Utilities – Engineering

(360) 473-5285

Janelle.hitch@ci.bremerton.wa.us



**From:** Sarah Palama-Hoffer <<u>sarahpalama@gmail.com</u>>

Sent: Saturday, October 7, 2023 7:16 AM

**To:** Janelle Hitch < <u>Janelle.Hitch@ci.bremerton.wa.us</u>>

Subject: Re: Fischer property sewer proposal

I realized after I sent my original email, my email chose to not populate the first portion of my email so I will re-write it below. Feel free to disregard the original email I sent. Thanks so much!

Hello Janelle,

Kathie Lustig has been informing me of all of the communications she has received from you but I would love clarification on a few more things regarding this proposal for sewer in a non annexed/ non city maintained part of Bremerton.

1. If the city will be responsible to own and maintain this system, including pump stations and the additional impact to the wastewater treatment plant, will this essentially fall all on the backs of the City of Bremerton rate payers? If so, are they aware of this development attempting to get sewer put in? The non-annexed folks using this system have to pay 50% more then City rate payers...but where is the cost breakdown to show that this 50% surcharge is enough to cover the costs and long term maintenance of this massive extension, pump stations, etc? I find it troubling that as a neighborhood we have not seen any documentation regarding feasibility. Will families paying the city tax be informed of this project?

The City will own the sewer main, sewer laterals and pump station that are proposed. Rate studies are completed regularly and rates are adjusted to ensure adequate funding for operation and maintenance of facilities. The rate studies evaluate the general facility charges (GFCs) for connections to the wastewater system as well as ongoing service fees. The Comprehensive Plans that the City utilizes are the initial documentation regarding feasibility. The City did establish in the feasibility of serving the East Bremerton UGA in the Comprehensive Plan.

2. How will the wet well, pumps, and overflow storage be accessed and maintained by the City. It appears the location is in a critical area. What size will the vault be for overflow storage. In the event of an overflow beyond the storage, how will downstream neighboring properties and the associated downstream critical areas be impacted?

If the City Council agrees that annexation is not feasible, the location of the pump station will be evaluated as the design progresses. The City will require an accessible pump station and sewer main within City or County ROW or easements. Assessment of critical areas would be under the jurisdiction of Kitsap County. To ensure adequate capacity, systems are designed with redundancy of infrastructure. In addition, emergency power is required at all pump stations.

3. What is the annual and lifetime cost for the City of Bremerton to own, operate, and maintain this system, whose sole purpose is to serve a single, non-annexed residential development? How will actual City tax payers have to bear the cost for properties that aren't paying taxes into the City? Local City residents should in no way have to bear this cost for non-annexed property or for a development outside of city limits. It seems the ordinance they are referring to reads as if this is for a singular home hoping to access sewer lines already in place. Not a subdivision seeking new piping.

These costs are not readily available. There are no anticipated costs to other tax payers with the extension of systems through development. As was indicated above the developer pays for design and construction of the proposed facilities. The city evaluates and adjusts the GFCs and service fees regularly to cover the costs of operation and maintenance. The proposed system is being designed to accommodate not only the proposed subdivision but also surrounding area taking into account the larger plan of serving the entire East Bremerton UGA. The City will require any new system that is built to meet current design standard.

4. How does this sewer extension benefit the City? Why hasn't the developer explored septic and reduced the number of lots to achieve minimum density? Extending sewer to a non-annexed development appears to be the last solution after all others have been explored and their report is not reading that way considering it was written so recently by the same firm that is working with the developer to get this subdivision built.

UGAs are intended to support urban growth and density and require systems to support that. Extension of sewer support the UGA growth. The City has taken into account the zoning of the UGA when anticipating the capacity of the proposed system. An assessment of capacity for the City's entire system, both existing and yet unserved areas is completed with each Comprehensive Plan.

5. If accessing sewer was not feasible in 2021 per the documentation supplied to Kathie, why is the city even entertaining this idea for the developer. If anything, the pricing he was given for the 2 other options has certainly inflated.

Please clarify your question.

As I am sure you know, we are on a massive time crunch so a prompt reply would be greatly appreciated

Sarah Palama-Hoffer

2753 hillside dr ne

On Fri, Oct 6, 2023 at 5:20 PM Sarah Palama-Hoffer <sarahpalama@gmail.com> wrote:

will be responsible to own and maintain this system, including pump stations and the additional impact to the wastewater treatment plant, will this essentially fall all on the backs of the City of Bremerton rate payers? If so, are they aware of this development attempting to get sewer put in? The non-annexed folks using this system have to pay 50% more then City rate payers...but where is the cost breakdown to show that this 50% surcharge is enough to cover the costs and long term maintenance of this massive extension, pump stations, etc? I find it troubling that as a neighborhood we have not seen any documentation regarding feasibility. Will families paying the city tax be informed of this project?

- 2. How will the wet well, pumps, and overflow storage be accessed and maintained by the City. It appears the location is in a critical area. What size will the vault be for overflow storage. In the event of an overflow beyond the storage, how will downstream neighboring properties and the associated downstream critical areas be impacted?
- 3. What is the annual and lifetime cost for the City of Bremerton to own, operate, and maintain this system, whose sole purpose is to serve a single, non-annexed residential development? How will actual City tax payers have to bear the cost for properties that aren't paying taxes into the City? Local City residents should in no way have to bear this cost for non-annexed property or for a development outside of city limits. It seems the ordinance they are referring to reads as if this is for a singular home hoping to access sewer lines already in place. Not a subdivision seeking new piping.
- 3. How does this sewer extension benefit the City? Why hasn't the developer explored septic and reduced the number of lots to achieve minimum density? Extending sewer to a non-annexed development appears to be the last solution after all others have been explored and their report is not reading that way considering it was written so recently by the same firm that is working with the developer to get this subdivision built.
- 4. If accessing sewer was not feasible in 2021 per the documentation supplied to Kathie, why is the city even entertaining this idea for the developer. If anything, the pricing he was given for the 2 other options has certainly inflated.

As I am sure you know, we are on a massive time crunch so a prompt reply would be greatly appreciated

Sarah Palama-Hoffer

2753 hillside dr ne

**From:** kathie.lustig@icloud.com <kathie.lustig@icloud.com>

Sent: Saturday, October 7, 2023 1:50 PM

**To:** City Council < City.Council@ci.bremerton.wa.us> **Cc:** KWalters@kitsap.gov; APresson@kitsap.gov

Subject: Public Comment: Extension of Sewer to Fisher Plat in UGB 10/11 and 10/18

Dear Bremerton City Council,

I am contacting you about the Developer's Request to Extend City Sewer outside the sitting of Bremerton but within the UGB (urban growth boundary) that you will be discussing at a study session on October 11th. I have read the published packet and pages 154-164 (A-5) generated by the Bremerton Public Works & Development Department

My name is Kathie Lustig and I am a resident of Kitsap County residing in the area of Rozewood Estates accessed via Trenton Ave. I have been active in our neighborhood as a community organizer around issues related to opening up ROW at the end of our subdivision, as well as brought to light the misleading annexation attempt made by Team4Engineering for their client and developer, Mark Fisher. See attached letter that went out to a select group of residents about annexation in March 2022. This language was approval by the City planning department. The letter failed to disclose the true purpose of the inquiry, which was their client to get his property annexed to the City so he could get sewer hookup to maximize density and profits for his proposed subdivision of 200+ houses.

The City's Public Works Department Memo dated Sept 15th to City Council fails to accurately represent the significant public outcry that occurred when this annexation attempt occurred when residents found the real purpose behind the annexation attempt. It was overwhelmingly rejected my residents by approximately 99.9%. The annexation attempt failed. The memo lists ONE person under public comments and misrepresents the shear number of people opposed to this.

Team4Engineering then moved towards <u>circumventing the will of the people</u> by submitting a presubmittal permit BP21 00148 requesting a Conditional Utility Availability. The City issued a letter dated November 16, 2021 (see attached) that determined there is "no close or feasible sewer infrastructure available." Options were given to pursue city sewer at the sole cost of the developer. The developers analysis appears to have rejected those options and chose their own. Those options are before the City Council to review. Keep in mind, the cost to developer to construct a sewer line, will not just be the developers burden. It will be passed on to residents whom will be forced to hookup to it when our septics failed and ultimately residents of the City of Bremerton. Their preference to use Helm/Fruitland from Perry Avenue to bring sewer to their proposed development does not consider, among other things, the critical habitat of Enetai Creek that State Fish & Wildlife lists as having salmon that would be dug up and disturbed by the proposed sewer line. These environmental impacts should be a consideration by the City Council BEFORE it approves sewer hookup.

Albeit the County DCD would review other permitting related to this potential development, the City Council cannot turn a blind eye to Critical Areas and animal habitat on this parcel. Development of this parcel at such high density will have devastating impact to wildlife and all the residents surrounding it. The traffic alone will overwhelm our neighborhoods due to its location that is at a dead end. This is not an appropriate location for a high density subdivision of this type that sits at a dead end. The developer intends to discharge run off from the developement into the Puget Sound waters. It is well known the area consists of significant geological hazards and prone to soil instability. Recent earthquake research

data put a fault line just to the north in Illahee that shows the location at extreme risk of slide and upheaval. It simply is not safe to have so many homes on such unstable ground and discharge run off in such a manner.

Washington State mandates how annexation is handled to protect the rights of the citizens and to keep it a democratic one (RCW Ch. 35.13). Information about what has transpired between Team4Engineering, the developer Mark Fisher and the Department of Public Works, Utilities and Engineering has been held behind a veil of secrecy to the public and particularly from the residents whom are impacted by the City agreeing to allow a wastewater utility service. My attempts to communicate to city council members about this matter have been ignored. The public has not been allowed to have any input into this process and it appears that "City Council may, in it's sole and absolute discretion, provide wastewater utility services to properties outside the city limits if certain conditions are met." "Certain conditions' don't appear to include public comment or opinion.

The public has been given 7-days notice of this review and decision making by the City Council. Is the City Council going to protect the rights of its citizens or use its sole authority and absolute discretion to circumvent the will and the rights of the people for one developer? We at a minimum should be allowed to have more input and time to review the developers sewer analysis. I sincerely hope the City Council will give this thorough review and take into consideration that no resident in the surrounding neighborhood wants this. To ignore our opinions, and move forward with an approval is not what I call a democratic process and certainly will not be protecting the rights to all of its citizens.

I appreciate you taking the time to consider my thoughts and opinions, many that are shared by the overwhelming majority of residents around me. The entire Rozewood Estates neighborhood, as well as the subdivision to the north of 30th adjacent are against this. Many down at Enetai Beach community oppose it as well. I implore the City Council to deny this request for utility hookup. The request is premature and should not be considered until all SEPA review is done related to proposed sewer line(s) options.

Sincerely,

Kathie Lustig Community Organizer 2811 Rozewood Drive

From: Garrett Jackson < Garrett. Jackson@ci.bremerton.wa.us>

Subject: City of Bremerton, Pending Enetai Utility Service Request

**Date:** October 3, 2023 at 4:57:19 PM PDT

**To:** Garrett Jackson < <u>Garrett.Jackson@ci.bremerton.wa.us</u>>

Cc: Greg Wheeler < Greg. Wheeler @ci.bremerton.wa.us>, City Council

<<u>City.Council@ci.bremerton.wa.us</u>>, Andrea Spencer <<u>Andrea.Spencer@ci.bremerton.wa.us</u>>,

Thomas Knuckey <a href="mailto:Knuckey@ci.bremerton.wa.us">Knuckey@ci.bremerton.wa.us</a>, Ned Lever

< Ned.Lever@ci.bremerton.wa.us >, Janelle Hitch < Janelle.Hitch@ci.bremerton.wa.us >

Interested Citizen - I'm sending you this message because you have shared your contact information with me as an interested party related to annexation and extension of utilities in the Enetai area and there is a pending action that you may be interested in knowing more about. Please see the information below

**BACKGROUND:** In 2022 a property owner in the Enetai area spoke with staff at the City of Bremerton regarding the potential to either annex their property into the City or the potential to connect to the city sewer without annexation. Enetai is located within an Urban Growth Area (UGA), and with this designation it is anticipated that the area will annex to the City at some point in time. In addition to the area being within Bremerton's UGA, Enetai is also in the City's sewer service area. It is the general policy of the City of Bremerton that properties located outside the City limits annex into the City before sewer utility services are extended outside of City limits. However, the City's adopted policies allow the City Council to review proposals for extension of sewer without annexation if it is infeasible to annex.

**ANNEXATION FEASIBILITY:** The property owner in Enetai engaged in a public outreach process in the Spring of 2022 (?) to determine if neighboring properties were interested in joining them in annexation, and during that process they were unable to gain enough support to make annexation feasible. Having shown that no other individuals wanted to join their annexation bid, the property owner is now seeking to obtain sewer service from the City without annexation and is following the process outlined in the City's regulations under Bremerton Municipal Code (BMC 15.03.040(b)).

SEWER EXTENSION WITHOUT ANNEXATION: Following the demonstration that annexation is infeasible a property owner can obtain sewer service if it can be demonstrated that providing sewer service to the properties is technically possible and the City Council agrees to approve the extension without annexation. Since the Spring of 2022 the property owner and the City Engineering Division have been analyzing whether providing sewer service to their property was feasible, and it has been determined that it is possible to provide sewer service to their property. The property owner has now submitted a formal request to the Bremerton City Council to approve extension of sewer service without annexation, and the City Council will soon be reviewing the applicant's request.

**BREMERTON CITY COUNCIL PROCESS & DECISION:** The City Council is expected to discuss the proposed extension of utilities without annexation at a Study Session next Wednesday October 11<sup>th</sup>, with a formal decision potentially anticipated at the regular City Council meeting on Wednesday October 18<sup>th</sup>. Please note that all Council meetings are open to the public and conducted in a hybrid format that allows attendees to participate either in-person or by zoom. The Council study sessions (in this case October 11) are for the Council to receive information from staff regarding proposals. At study sessions there are no decisions made by the Council and there is also not an opportunity for public comment. The City Council will be encouraging public comments at their October 18<sup>th</sup> regular meeting regarding this request for extension of sewer service.

BREMERTON CITY COUNCIL MEETING INFORMATION & CONTACT: The City Council staff updates the Council webpage with all meeting information, please see their webpage here for updates::https://meetings.municode.com/PublishPage/index?cid=BREM&ppid=d33416d7-25d1-44e6-9d32-55b97fa53824&p=-1 . The meeting packets are typically first published the Friday before the meetings, so check that link to obtain the meeting packet information. If you would like to provide public comment to the City Council please use the following email <a href="City.Council@ci.bremerton.wa.us">City.Council@ci.bremerton.wa.us</a>.

**BREMERTON ENGINEERING CONTACT:** If you have questions about proposed sewer service, please contact Manager of Development Engineering Janelle Hitch, 360-473-5285, Janelle.Hitch@ci.bremerton.wa.us.

**DEVELOPMENT PERMITTING - KITSAP COUNTY DCD:** Please note, the proposal before the Bremerton City Council is limited to a sewer extension request. The City of Bremerton is not the permitting authority for this potential development, it is within the jurisdiction of Kitsap County. If you have questions about the development application status you can contact Kitsap County Community Development at: 360-337-5777, email <a href="mailto:help@kitsap1.com">help@kitsap1.com</a>.

#### **Garrett Jackson**

Planning Manager (360) 473 - 5289

Mailing Address: 345 6<sup>th</sup> Street, Suite 100 Physical Address: 345 6<sup>th</sup> Street, Suite 600

Bremerton, WA 98337



November 16, 2021

Attn: FISHER JOHN C & EPP SHAWNA L 6964 WING POINT RD NE BAINBRIDGE ISLAND WA, 98110-2986

Re: Fisher Plat – BP21 00148

Mr. Fisher,

The City of Bremerton Department of Public Works & Utilities – Engineering has reviewed the submittal package for the Fisher Residential Plat for the presubmittal permit BP21 00148 for the meeting held on October 20, 2021. The Department has also reviewed the contents of the email from Mark Kulhman sent on October 25, 2021.

In response to the presubmittal meeting and the email correspondence, City staff are reluctant to draft a Conditional Utility Availability Letter for the project for the following reasons:

- There is no close or feasible sewer infrastructure available.
- The current 2021-2026 Capital Improvement Program (Six year CIP) does not account for any of the sewer improvements required for the Project as listed in the City's 2014 Wastewater Comprehensive Plan (WWCP). The 2014 WWCP has been attached for reference.

The Developer has the option to explore the route of providing sewer service via septic systems in accordance with Kitsap Public Health District's requirements. If the Developer would like to pursue City sewer service, then the following improvements and alternatives with estimated dollar amounts are available per the 2014 WWCP, and will need to be funded and constructed fully by the Developer:

## Alternative #1

CIP ID# and Description	Infrastructure Improvements Details	Estimated Cost with Prevailing Wages
NS-5C: Construct pump station TA-3 at along low point of NE Enetai Beach Rd. to convey sewer flow from sub-basin TRT-1. Additionally, install force main along NE	<ul> <li>3,300-gallon wet well with capacity of 900-gpm at 230-ft TDH</li> </ul>	\$ 6.00 million
Enetai Beach Rd. and Holman St. to convey flow to Perry Ave.	• 3,900-ft of 8-in force main	
NS-5E Construct gravity sewer from 30 <sup>th</sup> St. along NE Enetai Beach Rd. to proposed pump station TA-3 and along Holman St. from Trenton Ave. to NE Enetai Beach Rd.	• 4,200-ft of 8-in gravity sewer	\$ 1.63 million

# Alternative #2

CIP ID# and Description	Infrastructure Improvements Details	Estimated Cost with Prevailing Wages
NS-5B (Partial): Construct pump station TA-2 in the vicinity of NE Helm St. and Trenton Ave. to convey sewer flow from sub-basins TRT-4,5, and 6. Wet well to be sized for full buildout conditions with pumps sized for current contribution flows. Additionally, install force main along Sheridan Rd. to discharge into Cherry Ave. Basin in the vicinity of Schley Blvd.	<ul> <li>5,000-gallon wet well with capacity of 1,350-gpm at 210-ft TDH</li> <li>3,900-ft of 10-in force main</li> </ul>	\$ 9.48 million (This includes gravity sewer costs not required)
Project-Specific Pump Station Construct pump station to convey sewer flow for the proposed development. Install force main from project pump station to pump station TA-2.	<ul> <li>Wet well to be sized for development</li> <li>Force main sized for development</li> </ul>	N/A

Right-of-way acquisition, obtaining easements for access and utilities, obtaining permits from the applicable jurisdictions for both permitting and construction shall be the responsibility of the Developer. All sewer infrastructure shall adhere to the City of Bremerton Engineering Standards and shall adhere to the Bremerton Municipal Code.

If you would like to explore this further please feel free to reach out to me for discussion or to set up a follow up meeting.

Sincerely,



Robert Endsley City of Bremerton, Engineering Division



March 28, 2022

Subject: City of Bremerton Annexation

Dear Property Owner:

We are currently investigating the potential community support of an annexation to the City of Bremerton (City) for properties in your Enetai neighborhood. The City has requested we contact other properties in the area so that the annexation petition can include other properties that may be interested in annexing to the City.

The City of Bremerton provides an annexation calculator to assist property owners with estimated costs to individual lots that can be expected after annexation; please feel free to visit the City of Bremerton webpage to utilize this service <a href="https://www.bremertonwa.gov/1002/Annexation-Calculator">https://www.bremertonwa.gov/1002/Annexation-Calculator</a>. Your neighborhood is labeled as "Enetai". If you have questions regarding City standards, please contact City of Bremerton Planning Manager, Garrett Jackson, (360) 473-5289.

Please complete the enclosed self-addressed, stamped post card and return it to us noting if you are interested in participating in annexation or not.

If you have any questions, please feel free to contact me at (360) 297-5560 for more information.

Sincerely,

Matt Rasmusson, P.E. Team4 Engineering Principal Engineer Please complete and return by April 29, 2022. Thank you.

Email:

Phone:

Account:

46320000120004

I am interested in participating in the annexation.

☐ YES ☐ NO Team4 Engineering 5819 NE Minder Road Poulsbo, WA 98370 **From:** Meredith Sobolesky <meredithsobolesky@gmail.com>

Sent: Tuesday, October 10, 2023 9:57 AM

**To:** City Council < City.Council@ci.bremerton.wa.us> **Subject:** Concerns for Sewer Extension Request

Mr. Jeff Coughlin,

I am a resident of the Manette area and it was recently brought to my attention that the city council will be reviewing a service request for sewer hookup by Mark Fisher in regards to his proposed 200+ subdivision development. I had a few concerns as a city resident to allow a non city development use and access to city utilities.

- 1. What are the environmental impacts of a proposed sewer extension of this magnitude to areas such as Enetai Creek?
- 2. If such a connection would be approved, who would own the sewer line installed by the developer?
- 3. Who would maintain the portion of the sewer line including the pump stations required?
- 4. How would impacts to the current City of Bremerton wastewater treatment plant be impacted by allowing such a utility hookup?
- 5. What information was used determining the feasibility of providing the sewer service to the property?
- 6. How will this impact current City of Bremerton residents in the future for taxes funds, and staff required to maintain non annexed properties?

Thank you for representing Manette.

Sincerely,

Meredith Sobolesky

From: John & Kathy Park < jkpark506@yahoo.com > Sent: Tuesday, October 10, 2023 12:44 PM

**To:** City Council < <a href="mailto:city.Council@ci.bremerton.wa.us">city.Council@ci.bremerton.wa.us</a> <a href="mailto:Subject">Subject</a>: Please listen to those most impacted

I will start by saying I was born in Bremerton in the mid 40s and have lived here my whole life. My family home was off Trenton Avenue and now I live in NW E Bremerton.

I have heard about this possible development and I have a friend who lives off Keel on the edge of this property.

When several homes were built in the early 2000s at the end of Keel off Hillside Drive the water run off issues negatively impacted homes on the N side of Keel. I can see more issues should this acreage be allowed to move forward.

These small residential streets weren't meant for lots of traffic.

The impact on wildlife will be devastating. "We" are taking down their homes and pushing them into neighborhoods because there is no place for them to go.

I have driven up 30th and looked at the property. So many trees would be lost.

There would have to be so much fill in areas to make it even accessible let alone viable for building homes.

PLEASE - look at this proposal and the property involved and think of the residents around it. There are other properties better suited for this type of development.

Thank you for your time.

**From:** Robin Smith <moet2@comcast.net> **Sent:** Monday, October 9, 2023 7:27 PM

To: KWalters@kitsap.gov

**Cc:** City Council <City.Council@ci.bremerton.wa.us>

**Subject:** Proposed Fisher Development

Hello- My message is regarding developer John Fisher and his pursuit of putting 200 homes on 50 acres of forested land bordering 30th Ave, east of Trenton, the east border of Rozewood Estates and the community of Enetai Beach. My home and property are adjacent to the Fisher acreage. I consider myself a steward of my property. I feel that at present there is an abundance of housing being built in this county. The parcel in question here is home to a significant amount of wildlife. I see deer, eagles, hawks daily from my house. In March of 2022, I received a letter about annexing into the City of Bremerton sent out by Mr Fisher's engineers (Team4Engineers). I feel that this letter was not transparent regarding their true goal. Regardless, they didn't break any laws and I believe that this is, in general, how large developers conduct themselves. I do realize that money talks and the government runs on tax dollars. My hope is that our Kitsap County government values our ever shrinking forested habitat and sees fit to not let every square inch of it be destroyed. This isn't a case of "not in my backyard". My backyard just happens to be an important part of the habitat and ecosystem that makes Kitsap County and Washington State one of the most wonderful places in the world.

Sincerely- Robin Smith

From: Carly Rhaburn <carly@gracepointkitsap.com>

Sent: Tuesday, October 10, 2023 8:40 PM

To: City Council < City.Council@ci.bremerton.wa.us>

**Subject:** Enetai

To Whom It May Concern,

My name is Carly Rhaburn and I am the Children's Ministry Director of GracePoint Church in Bremerton, WA. I've lived here almost my entire life--32 years now. My father is a retired homicide detective from the Kitsap County Sheriff's Department. I've lived here long enough to see scores of trees that majestically lined our landscape cut down to build walmarts, starbucks', what it seems like a billion walgreens... The last 15, I've resided in Enetai off of 30th across from a beautiful parcel of cherished forest-land of old-growth trees that houses an incredible amount of wildlife, as it's a destination for deer coming from the Illahee Preserve.

A developer from Bainbridge Island is pushing to squeeze 200 houses into this small piece of land by circumventing the wishes of everyone who lives around it, and the many people who enjoy walking this very loved block.

I have 3 small children and the more traffic coming through this road is already worrisome, and now this would completely change the landscape and safety of where we live.

Someone once told me "class" was when you know when to say "no" to something; the wisdom to know when to preserve and when to pursue, whether it comes to fashion, architecture, or any decision, really. When will Bremerton have the class to say enough is enough, and preserve the beauty we have?

This just makes me so sad and I wish that there could be a willingness to discuss the cons to this, and make sure this is the right thing to do.

I'm sure the people wanting to build this a) wouldn't want to live there themselves b) wouldn't want someone cutting down a forest of trees to build 200 tiny cookie cutter homes across from where they live c) be forced to hookup to sewer if they don't want to

My neighbors and I just don't know what to do to have our voices heard.

Thanks for your time.

Carly Rhaburn
Carly@gracepointkitsap.com
360-550-5652

From: Anita <poodlegirl1961@gmail.com>
Sent: Wednesday, October 11, 2023 3:40 PM
To: City Council & City Council & in promorton we

**To:** City Council <City.Council@ci.bremerton.wa.us>

Subject: Fisher Development bordering E. 30th East Bremerton

Please DO NOT permit this development.

Access roads cannot support this development.

With 200 additional homes (with 2-car garages, and on-street parking) there will be at a minimum 400 additional vehicles traveling E. 30<sup>th</sup> street (Main entrance of development) on a daily basis. There are no bike lanes or sidewalks to support this development on any of the roads servicing this development, and all roads are just 2-lane roads – one lane each direction. E. 30<sup>th</sup> has a steep incline to the immediate west of the entrance of this proposed development which also limits visibility – so another safety concern when accessing the proposed site.

The nearest Kitsap Transit bus stop (serviced only on weekdays – 3 times a day to Bremerton Transportation Center, 6 times a day to Wheaton Way Transit Center) is located approximately 1 mile away.

Unless the Developer (Fisher) is willing to upgrade the public road system for vehicular, bicycle and pedestrian traffic to support this additional burden please do not allow this development.

Also, forcing the public to purchase a sewer hookup (if needed) from a private entity (Fisher) does not appear to be within the scope of the city's comprehensive plan

Please do not push this decision off on Kitsap County to correct your error AFTER you greenlight this project. This would be a waste of taxpayer time and dollars as county residents will not support this action.

Signed,
Anita Banks, Impacted Resident of Kitsap County

Sent from Mail for Windows

**From:** Judy McDonald <judymc90@gmail.com> **Sent:** Tuesday, October 10, 2023 10:29 PM

**To:** City Council <City.Council@ci.bremerton.wa.us>

Subject: Fwd: Fisher Plat service extension

----- Forwarded message -----

From: Judy McDonald < judymc90@gmail.com >

Date: Tue, Oct 10, 2023 at 5:26 PM Subject: Fisher Plat service extension To: <citycouncil@ci.bremerton.wa>

Dear City Council members,

Please consider the uniqueness of the Fisher Plat property that will be destroyed by approving the extension of wastewater service. This area has deep ravines, old growth trees, Enetai Creek and its own population of wild life.

Don't look at this strictly from a financial position but instead consider the loss of this natural asset to the community. Please visit the property yourself to see how approval the proposed extension will impact both people and animals. Vote for keeping this area natural versus having it become another housing development.

Sincerely,

Judy McDonald Manette From: Larry Beal <br/>
Sent: Wednesday, October 11, 2023 9:08 AM<br/>
To: City Council <City.Council@ci.bremerton.wa.us>

**Subject:** Sewer Line Extension

Dear Bremerton City Council,

We are very concerned about a proposal by a developer to extend city sewer up to a parcel directly across the street from our home on the corner of NE 30th and Hillside Drive. My understanding is that the purpose of the request before the City Council will allow for the developer to ultimately seek to build 200 homes on the acreage of untouched heavily wooded land that we view daily from the front window of our home.

Please don't approve the request from the developer to put in a city connected sewer system. The developer would then be able to create high-density housing which would negatively affect the traffic in our rural area.

Please consider your decisions carefully and consciously as they have severe ramifications further down the development line.

Thank you for your consideration,
Jill and Larry Beal
Homeowners of 40 Years at 3048 NE 30th Street

From: Tamma Farra <trfarra@colorsonsilk.com> Sent: Wednesday, October 11, 2023 8:18 AM To: City Council <City.Council@ci.bremerton.wa.us>

Subject: Proposed grant to extend sewer service to development

City Council Members,

I was alarmed to read the editorial in this mornings paper by Katy Lustig regarding the development of a 50 acre parcel just south of Illahee State Park.

The points she made were well taken.

The public did not want this annexation.

As it seems to me, the developer and perhaps the City Council are set to bypass public opinion on this as they meet today to talk about allowing sewer extension.

Please allow more time and include the public before this decision is made.

Tamma Farra District 3

trfarra@colorsonsilk.com

From: leenrach@juno.com <leenrach@juno.com> Sent: Wednesday, October 11, 2023 11:04 AM To: City Council <City.Council@ci.bremerton.wa.us>

Cc: rachnlee@juno.com

Subject: Fisher Development East Bremerton

#### City Council Members,

I want to express my opposition to the 200 home development being planned for East Bremerton in the area south of 30th street. I live on Viewcrest Drive.

- 1) The area in on a steep slope that has a history of sliding.
- 2) 200 homes is too dense of a development for the neighborhood, the roads cant support the traffic.
- 3) I don't want to be forced, now or in the future, to to hook up to public sewer. I just installed a new septic system at great expense.

Lee Parsons

From: Rebecca Chappell <rebellen22@gmail.com>
Sent: Wednesday, October 11, 2023 1:19 PM

**To:** City Council <City.Council@ci.bremerton.wa.us>

**Cc:** kathie.lustig@icloud.com

**Subject:** Proposed subdivision off 30th in Bremerton

I would like to express my opposition to the proposed development of the 50 acres off of 30th in Bremerton. It appears that the city is more influenced by deep pockets than by the citizens they represent. I feel that this subdivision does not follow the same requirements that the homeowners in this area have to meet to build. This development seems like a case of a big builder buying their way around the codes. They are being given a green light despite the opposition of and impact on the existing neighborhood. The proposed density is much higher than the surrounding neighborhoods. This new subdivision will completely destroy an untouched forest. Has there been studies done on the effects of removing all the trees on runoff and erosion? Has the city reviewed the plans for this development to determine if they fit, or if they will just be an eyesore and damaging to the surrounding neighborhood? What is been done to mitigate the impact of increased traffic? This development is not a good fit for this area!

--

Sincerely, Rebecca

From: Roberta Steen <bellagranny4@gmail.com>
Sent: Wednesday, October 11, 2023 1:47 PM

**To:** City Council <City.Council@ci.bremerton.wa.us>

Subject:


No way should we allow more developers to circumvent what is the best for the neighborhood over the reach of the hunt for mighty dollar we have too many developers wanting to put more high density apts an houses in neighborhoods that ruin the reason we settled in those areas I for one will fight it if it gets any worse in my neighborhood

From: Judy McDonald < <a href="mailto:judymc90@gmail.com">judymc90@gmail.com</a>>
Sent: Wednesday, October 11, 2023 1:45 PM
To: City Council < <a href="mailto:city.council@ci.bremerton.wa.us">city.council@ci.bremerton.wa.us</a>>

Subject: Fisher parcel Wildlife examples

This property is a sanctuary to many deer as well other wildlife that make this their home. Where will they go if Bremerton assists the owner to profit from its destruction?

Judy McDonald









**From:** Felicienne Griffin <feliciennegriffin@gmail.com>

**Sent:** Wednesday, October 18, 2023 5:28 PM **To:** City Council < City.Council@ci.bremerton.wa.us> **Subject:** Public Hearing on Resolution No. 3367

I am unable to make the public hearing tonight due to illness, so I am writing in opposition to the sewer extension to the Fisher plot. There are numerous reasons why but I wanted to address something that the City discussed during the study session last week. A statement was made by two people that it is not up to the city to consider what the county does, it is the city's job to approve or disapprove the sewer connection only. I would like to point out to the council member and public works department that this goes against your guidance.

Let me point out the Vision 2050; A plan for how and where we grow. You use this to develop the city's comprehensive plan, and guarantees you work closely with the county and multi-county governments for the greater good.

The plan includes a Regional Growth Strategy that focuses growth in centers and near transit, with the goal of sustaining and creating different types of urban communities, while preserving the region's working resource lands and open spaces. It directs PSRC to work with others to conserve, restore, and steward the region's open space and natural environment.

It states the region will protect natural areas and enhance the tree canopy. It guides growth that reduces development pressures that threaten farms, forests, and natural areas.

VISION 2050 supports the work of the Puget Sound Partnership to promote a coordinated approach to watershed planning and restoring Puget Sound. Key strategies for helping Puget Sound include protecting open space and restoring urban lands through redevelopment and public investment.

There is nothing about this proposed development that is low impact, will be a steward of the environment or retain tree canopies.

The goals of this document is to protect and restore natural resources that sequester and store carbon such as forests, farmland, wetlands, estuaries, and urban tree canopy. It also works to protect and enhance significant open spaces, natural resources, and critical areas. If you look at any county or state map you will see that this proposed area of development is exactly why you should care.

Further quote: Cities have an important role in accommodating new growth and taking development pressure off resource areas.

Per the regional open space network, we are in a parks gap (orange priority 4 and surrounded by 3). This area hosts walking trails, promotes biking, and helps the surrounding community stay cool in the summer, protecting us from storms, recharges our groundwater and protects endangered wildlife.

The whole parcel is marked as Farmland of statewide importance. The only thing better than that is the areas that would be contaminated by runoff which are marked "all areas are prime farmland". This land should be protected at all costs and not subjected to a developer who spends most of their time in London.

Furthermore, in WA State Department of Commerce guidance, the quality of groundwater in an aquifer is inextricably linked to its recharge area. Where aquifers and their recharge areas have been studied, counties and cities should use this information as the basis for classifying and

designating critical aquifer recharge areas. This area is marked as a Critical Recharge 1, very important for our safe, clean drinking water.

The engineer said the plot has wetlands, Commerce states Counties and cities are encouraged to make their actions consistent with the intent and goals of "protection of wetlands," per executive orders.

Again, cooperative and coordinated land use planning is critically important among counties and cities in a region for preserving fish and wildlife habitat conservation is the management of land for maintaining species in suitable habitats within their natural geographic distribution so that isolated subpopulations are not created. You cannot become isolated in your silo.

To bring it a little closer home, the Bremerton Comprehensive Plan Environmental Chapter's own vision is "Protect Bremerton's natural environment by meeting the needs of today's citizens without compromising the needs of future generations." As one council member stated, the incorporation of Enetai is inevitable. So not considering us now is not meeting the needs of future generations.

The goals of the Environment Element section are:

Stewardship: Provide stewardship by considering long-range implications of City policies on the environment, to conduct City operations in a manner that protects the environment.

Earth: Preserve and enhance vegetation and earth resources.

Water: Protect water resources for present and future generations.

Air: Ensure compliance with good federal, state, regional, and local air quality standards through coordinated, long-term strategies.

So what do we have and what does your plan say?

Wetlands. Wetlands help to maintain water quality; store and convey stormwater and floodwater; recharge groundwater; provide important fish and wildlife habitat; and serve as areas for recreation, education, scientific study and aesthetic appreciation. The City's overall goal shall be to achieve no net loss of wetlands.

Critical Aquifer Recharge Areas. Groundwater from aquifers provides a source of potable water and contributes to stream discharge/flow. Critical aquifer recharge areas contribute to the recharge of aquifers, springs and/or wells and are susceptible to contamination of water supplies through infiltration of pollutants through the soil. City residents rely on an essential life-sustaining safe drinking water supply.

Geologically Hazardous Areas. Regulation of geologically hazardous areas is meant to protect human life and property from potential risks related to development on or near geologically hazardous areas. Geologically hazardous areas include areas susceptible to erosion, sliding, geologic events, landslides, and moderate and steep slope areas.

Priority Habitat & Species. Identification of priority habitats and species is required when evaluating critical area sites where wetlands and/or Fish & Wildlife Conservation Areas are present.

Tree Canopy. Maintain and improve the City's tree canopy. This combats heat islands.

On all the maps presented during a City study presented recently, I quote "they showed the importance of keeping our resources as is."

We recently received an annexation request as you know. In the annexation FAQ from the city of Bremerton website, I quote "The City is conscientious of neighborhood compatibility and requires that new development be at a similar density to the homes around it". I share a property line with Fisher's development and I have a single family home on 4 acres. The others bordering him are 2-5 acres, with the smallest lots at 1/4 acre. The surrounding area is mostly sized at the 2-5 acre range but even the smallest lots in the surrounding neighborhoods are still large enough to have their own septic. The idea to put 189 homes on this plat would be scrutinized if the city considered their own density fact.

Even closer to home, in an email from Janelle Hitch dated May 19, 2022 she states: Upon receipt of a Utility Availability Request, the City will initiate the process to consider the request for sewer extension for the proposed development.

She listed 7 criteria used in the evaluation of sewer extension. I believe the Public Works provided 5 of those in their study session last week. The two that were not discussed will need to be answered prior to your decision. She states they are:

- Understanding of needed dedications, easements, and right-of-way for construction and operation of the proposed system.
- Impacts to critical areas and potential mitigation requirements.

This implies that it is not up to the county or the permitting to figure it out.

I hope you vote to reject the sewer extension.

Thank you, Felicienne Griffin and Jesse Matheson 3047 Rozewood Dr. From: <a href="mailto:kathie.lustig@icloud.com">kathie.lustig@icloud.com</a>>

Sent: Wednesday, October 18, 2023 4:35 PM

**To:** City Council < <a href="mailto:City.Council@ci.bremerton.wa.us">City.Council@ci.bremerton.wa.us</a>>

**Subject:** Exhibits for Meeting / Pending Enetai Utility Service Request

Dear Bremerton City Council,

Please see documents for your review

Kathie Lustig

# BEN B. CHENEY FOUNDATION

"Helping people and their communities"

May 6, 2016

Delivered by Hand May 10, 2016
To: David Greetham
Kitsap County Planning Supervisor

Re:	Parcel No.	Acres
	072402-2-005-2000	22.34
	072402-2-004-2001	19.66
	072402-2-006-2009	3.96
	072402-2-012-2001	<i>9.58</i>
	072402-2-013-2000	9.59
	Total acres	65.13

Dear Mr. Greetham:

I am writing to you as authorized agent for the above-referred properties. These properties have been owned by the Cheney family or their related entities since 1955. Currently, the properties are owned as tenants in common between Entetai Beach, LLC (owned in part by my sister Piper Cheney and me, or related trusts) and the Ben B. Cheney Foundation (referred together as "Owners").

As noted in the Central Kitsap Preferred Alternative Zoning Changes, Kitsap County Planning Department is recommending that the above-referenced properties be restricted by changing the zoning designation for the property from Urban Low Residential (5-9 du/ac) to Urban Restricted (1-5 du/ac).

# We Owners are strongly opposed to rezoning the property to Urban Restricted and request that the zoning designation remain as Urban Low Residential.

The rationale for our request includes the following:

- 1. Kitsap County performed a thorough comprehensive plan analysis in 2012 and designated the properties Urban Low Residential (5-9 du/ac). There is little justification to reduce the potential density of the site to Urban Restricted (1-5 du/ac). Planning staff has advised that the rationale for restricting the zoning designation to Urban Restricted (1-5 du/ac) is due to the steep slopes and other physical characteristics of the parcels. The Owners note that all physical features relating to the Property, including critical areas, have remained unchanged since 2012 and the Urban Low Residential designation was reasonable at that time, and remains reasonable at the present time.
- 2. The Property remains one of the largest, undeveloped water-front, residential properties in Kitsap County. Due to its size, any development of the Property would need to be approved through the Kitsap County subdivision code, Chapter 16.04. This subdivision code provides broad authority to Kitsap County to "regulate the segregation of land and to promote the public health, safety and general welfare in accordance with standards established by the state and county to prevent the overcrowding of land…" and address adverse impacts arising from the development of the parcels. See, KCC 16.04.020. A "strategic" reduction of the density for these parcels is not necessary to mitigate for topography or steep slope as those issues will need to be addressed through the subdivision process.

- 3. The Property is diverse in nature and does not deserve an overall designated change. Surrounded by residential subdivisions to the west and north the Property lends itself to future residential development. The Property does have slopes, wetlands, and habitat protection areas. If future development occurs it would need to be approved through a variety of additional codes within Kitsap County to address density and development concerns, including without limitation Title 12, Storm Water Drainage; Title 13, Water and Sewers; 14, Buildings and Construction; Title 18, Environment; Title 19, Critical Areas Ordinance; and Title 22, Shoreline Management Master Program. A "strategic" reduction of the density for these parcels is not necessary to mitigate for topography or steep slope as those issues will need to be addressed through the various development regulations noted above.
- 4. A reduction to the potential density within the properties is inconsistent with several policies within the Kitsap County Comprehensive plan to encourage growth within the urban areas. This property is designated within the Urban Growth Boundaries for the City of Bremerton. Moreover, the website for Kitsap County acknowledges that a reduction in density may impact "zones being suggested for changes to decreased density, generally to avoid development in critical areas and protect rural areas." Again, this Property is located in an urban area, not rural. The properties immediately adjacent to the Enetai Beach community, which remains highly developed at a much higher density than is being proposed for the property as Urban Restricted. To the undersigned's knowledge, the planning department's request for a reduced density of the property to Urban Restricted is the only decreased density proposal for residential use in an urban area in Kitsap County.

# Proposed Mitigation.

We Owners of the Property are strongly opposed to changing the existing zoning from urban low residential to urban restricted. As a compromise to the County's proposal we have filed and recorded boundary line adjustments (Recording #201605060109-May 6, 2016). We propose and would support the property having two zoning designations. As you can see by the attached map "Revised Parcels" as file with the County, we propose that the parcels A, D, and E remain Urban Low Residential (5-9 du/ac). As a note, Parcels A & D abut the residential neighborhood and Parcel E has opportunity for further waterfront development. Parcels B & C we propose be designation Urban Restricted (1-5 du/ac) due to slopes, springs and topography constraints.

We greatly appreciate your consideration of this proposed mitigation. If you have any questions I can be reached at (253) 572-2442 or brad@benbcheneyfoundation.org.

Very truly yours,

Bradbury F. Cheney

HAR CHENNES

Cc: Mark Holcomb, Attorney

After Recording, Return to:

Ben B. Cheney Foundation 3110 Ruston Way, Suite A Tacoma, WA 98402-5307

BEN CHENEY FOUNDATION 201605060109

Boundary Line Adjustment Rec Fee: \$ 79.00
05/06/2016 12:13 PM Page: 1 of 7
Dolores Gilmore, Kitsap Co Auditor

# **DECLARATION OF BOUNDARY LINE ADJUSTMENT**

Assessor's Tax Account Numbers:

07-24-02-2-013-2000, 07-24-02-2-012-2001, 07-24-02-2-006-2009, 07-24-02-2-004-2001 & 07-24-02-2-005-2000

Location:

NE 1/4 & NW 1/4 Section 7, Township 24 North, Range 2 East, W.M. Kitsap County, Washington

Applicants / Declarants / Owners of Record:

Enetai Beach LLC and Ben B. Cheney Foundation

**CURRENT** Legal Descriptions:

### Parcel A

The Southwest Quarter of the Northeast Quarter of the Northwest Quarter of Section 7, Township 24 North, Range 2 East, W.M., Kitsap County, Washington; EXCEPT NE 30th Street.

### Parcel B

The Southeast Quarter of the Northeast Quarter of the Northwest Quarter of Section 7, Township 24 North, Range 2 East, W.M., Kitsap County, Washington; EXCEPT Ridgeview Drive NE and EXCEPT NE 30<sup>th</sup> Street.

# Parcel C

The South Half of the South Half of Government Lot 1, Section 7, Township 24 North, Range 2 East, W.M., Kitsap County, Washington; TOGETHER WITH Tidelands of the Second Class to the Line of Extreme Low Tide fronting or abutting thereon.

# Parcel D

That part of Government Lot 2, Section 7, Township 24 North, Range 2 East, W.M., in Kitsap County, Washington, described as follows:

Beginning at the Northwest Corner of said Lot 2; thence south along the west line of said lot to the Southwest Corner thereof; thence east along the south line of said lot, 660 feet; thence north 1320 feet, more or less, to a point on the north line of said Government Lot 2 which is 660 feet east of the Northwest Corner of said Government Lot 2; thence west along said north line to the Point of Beginning; EXCEPT that portion conveyed to Kitsap County for Hillside Drive NE under Auditor's File No. 1026662.

EXCISE TAX EXEMPT HAY 0 6 2016

Property Taxes are paid thru: 12/31/2016.

# Parcel E

That part of Government Lot 2, Section 7, Township 24 North, Range 2 East, W.M., in Kitsap County, Washington, described as follows:

Commencing at the Southwest Corner of said Government Lot 2; thence east along the south line of said Government Lot 2, a distance of 660 feet; thence North 330.24 feet to the TRUE POINT OF BEGINNING; thence S 88°29'35" E, 925.0 feet, more or less, to the Government Meander Line; thence northerly along said Meander Line to the Northeast Corner of said Lot 2; thence west along the north line of said Government Lot 2 to a point 660 feet east of the Northwest Corner of said Government Lot 2; thence south to the True Point of Beginning; TOGETHER WITH Tidelands of the Second Class, as conveyed by the State of Washington, situate in front of, adjacent to or abutting the south 330 feet of said land.

# **NEW** Legal Descriptions:

# Parcel A

The Southwest Quarter of the Northeast Quarter of the Northwest Quarter of Section 7, Township 24 North, Range 2 East, W.M., Kitsap County, Washington; TOGETHER WITH the west 200 feet of the Southeast Quarter of the Northeast Quarter of the Northwest Quarter of Section 7, Township 24 North, Range 2 East, W.M., Kitsap County, Washington; EXCEPT NE 30th Street.

### Parcel B

The Southeast Quarter of the Northeast Quarter of the Northwest Quarter of Section 7, Township 24 North, Range 2 East, W.M., Kitsap County, Washington; EXCEPT the west 200 feet thereof; EXCEPT Ridgeview Drive NE and EXCEPT NE 30<sup>th</sup> Street; TOGETHER WITH the South Half of the South Half of Government Lot 1, Section 7, Township 24 North, Range 2 East, W.M., Kitsap County, Washington; TOGETHER WITH Tidelands of the Second Class to the Line of Extreme Low Tide fronting or abutting thereon.

# Parcel C

That part of Government Lot 2, Section 7, Township 24 North, Range 2 East, W.M., in Kitsap County, Washington, described as follows:

Commencing at the Southwest Corner of said Government Lot 2; thence east along the south line of said Government Lot 2, a distance of 660 feet; thence North 330.24 feet to the TRUE POINT OF BEGINNING; thence S 88°29'35" E, 925.0 feet, more or less, to the Government Meander Line; thence northerly along said Meander Line to the Northeast Corner of said Lot 2; thence west along the north line of said Government Lot 2 to a point 660 feet east of the Northwest Corner of said Government Lot 2; thence south to the True Point of Beginning; EXCEPT the west 200 feet thereof. EXCEPT that portion thereof lying southerly of a line running from a point on the west line thereof, 500 feet south of the northwest corner thereof northeasterly 875 feet, more or less, to a point on the east line thereof which is 200 feet south of the northeast corner thereof.

### Parcel D

That part of Government Lot 2, Section 7, Township 24 North, Range 2 East, W.M., in Kitsap County, Washington, described as follows:

Beginning at the Northwest Corner of said Lot 2; thence south along the west line of said lot to the Southwest Corner thereof; thence east along the south line of said lot, 660 feet; thence north 1320 feet, more or less, to a point on the north line of said Government Lot 2 which is 660 feet east of the Northwest Corner of said Government Lot 2; thence west along said north line to the Point of Beginning; EXCEPT that portion conveyed to Kitsap County for Hillside Drive NE under Auditor's File No. 1026662;

TOGETHER WITH the west 200 feet of the following described property:

That part of Government Lot 2, Section 7, Township 24 North, Range 2 East, W.M., in Kitsap County, Washington, described as follows:

Commencing at the Southwest Corner of said Government Lot 2; thence east along the south line of said Government Lot 2, a distance of 660 feet; thence North 330.24 feet to the TRUE POINT OF BEGINNING; thence S 88°29'35" E, 925.0 feet, more or less, to the Government Meander Line; thence northerly along said Meander Line to the Northeast Corner of said Lot 2; thence west along the north line of said Government Lot 2 to a point 660 feet east of the Northwest Corner of said Government Lot 2; thence south to the True Point of Beginning.

# Parcel E

That part of Government Lot 2, Section 7, Township 24 North, Range 2 East, W.M., in Kitsap County, Washington, described as follows:

Commencing at the Southwest Corner of said Government Lot 2; thence east along the south line of said Government Lot 2, a distance of 660 feet; thence North 330.24 feet to the TRUE POINT OF BEGINNING; thence S 88°29'35" E, 925.0 feet, more or less, to the Government Meander Line; thence northerly along said Meander Line to the Northeast Corner of said Lot 2; thence west along the north line of said Government Lot 2 to a point 660 feet east of the Northwest Corner of said Government Lot 2; thence south to the True Point of Beginning; EXCEPT the west 200 feet thereof.

EXCEPT that portion thereof lying northerly of a line running from a point on the west line thereof, 500 feet south of the northwest corner thereof northeasterly 875 feet, more or less, to a point on the east line thereof which is 200 feet south of the northeast corner thereof.

# **DECLARATION AND WAIVER OF CLAIMS**

This Declaration is made by Enetai Beach LLC, a Washington limited liability company, and Ben B. Cheney Foundation, Inc., a Washington non-profit corporation, "Declarants" and owners of the real property legally described herein for the purpose of adjusting the common property line between the said parcels without creating any additional lot, tract, parcel or site.

We, the owners of all the property described herein, do hereby acknowledge and agree to hold Kitsap County harmless in any cause of action arising out of this Boundary Line Adjustment or recordation of same.

IN WITNESS WHEREOF, we have se	t our hands this day of May, 2016.
Enetai Beach LLC, by	Ben B. Cheney Foundation, Inc., by
~ · · · ·	
Brad Cheney Manager	Brad Cheney President
STATE OF WASHINGTON )	
County of Pierce ) ss.	

I certify that I know or have satisfactory evidence that **Brad Cheney** is the person who appeared before me, and said person acknowledged that he signed this instrument, on oath stated that he was authorized to execute the instrument and acknowledged it as the **Manager** of **Enetai Beach LLC**, a **Washington limited liability company**, to be the free and voluntary act for the uses and purposes mentioned in the instrument.

Dated this 5th day of May, 2016.

ANN

NOTARY

PUBLIC

Debra Cun Martin
(Name) Debra Ann Martin
NOTARY PUBLIC in and for the State of
Washington residing at: Araham
My Commission Expires: 1-15-17

# **DECLARATION AND WAIVER OF CLAIMS (Con't)**

STATE OF WASHINGTON	)	
	)	SS.
County of Pierce	)	

I certify that I know or have satisfactory evidence that **Brad Cheney** is the person who appeared before me, and said person acknowledged that he signed this instrument, on oath stated that he was authorized to execute the instrument and acknowledged it as the **President** of **Ben B. Cheney Foundation**, **Inc.**, a **Washington non-profit corporation**, to be the free and voluntary act for the uses and purposes mentioned in the instrument.

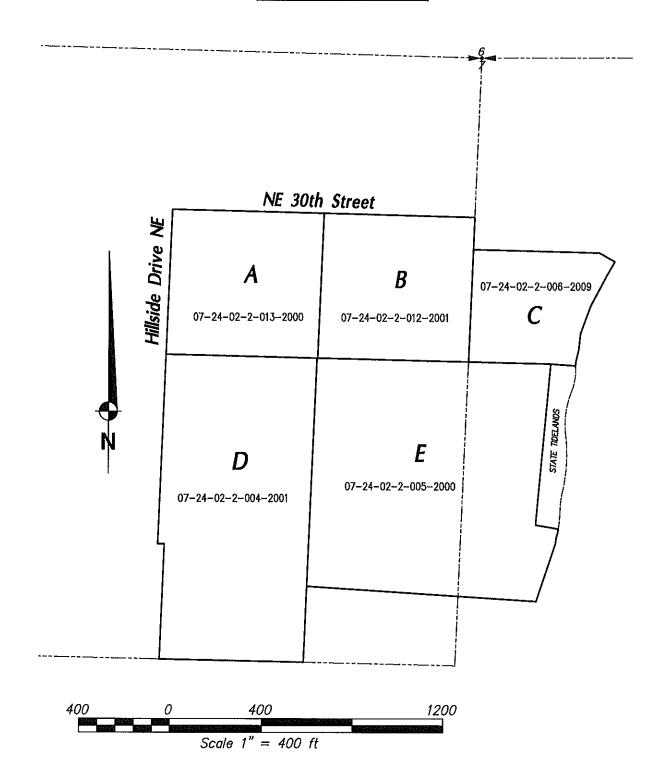
Dated this 5th day of May, 2016.



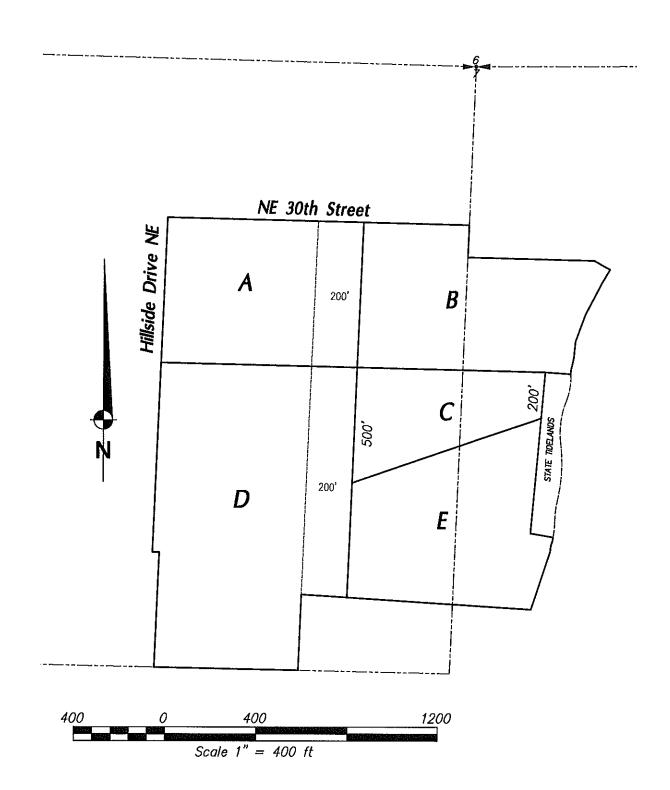
Name) Debra Ann Martin
(Name) Debra Ann Martin
NOTARY PUBLIC in and for the State of
Washington residing at: Mraham

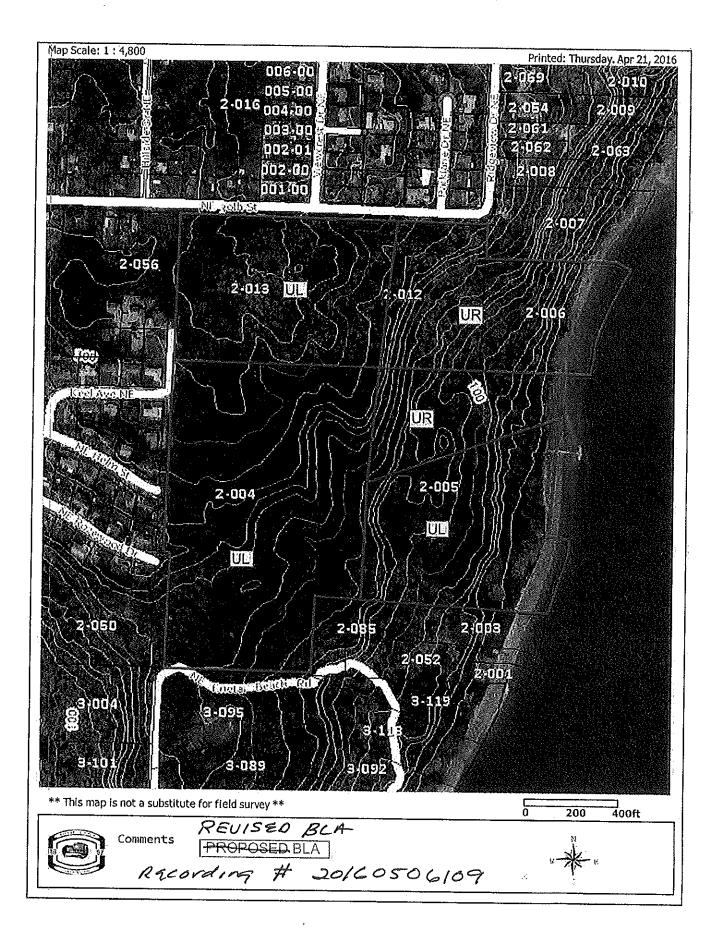
My Commission Expires: /-/5-/7

# ORIGINAL PARCELS



# **REVISED PARCELS**







# FISHER PLAT PROJECT PROPOSAL / NARRATIVE

September, 2021

# **Name of Project:**

Fisher Plat

# **Address of Project:**

[two parcels, both with "No Situs Address" per Kitsap County Parcel GIS]

# **Applicant and Property Owner (per Kitsap County Parcel GIS):**

FISHER JOHN C & EPP SHAWNA L 6964 WING POINT RD NE BAINBRIDGE ISLAND, WA 98110

# **Contacts:**

Team 4 Engineering (consultant):

- Mark Kuhlman, P.E. (project manager)
   5819 NE Minder Rd
   Poulsbo, WA 98370
   (360) 297-5560
- Timothy Witten (project coordinator, alternative contact) (206) 858-0162

# <u>Project Location, Assessor's Account Numbers and Legal Descriptions:</u>

The proposed project is located in the Bremerton Urban Growth Area, but has not been annexed into the City of Bremerton, and remains in unincorporated Kitsap County. It is located in what is known as the Enetai neighborhood, just north of the city boundary of the City of Bremerton, overlooking Port Orchard (the water body) to the east, and bounded by the following streets: Hillside Drive NE, NE 30th Street and NE Enetai Beach Road.



The project will span and encompass the following two parcels:

- Parcel 072402-2-104-2000, described as follows:
   RESULTANT PARCEL A OF BOUNDARY LINE ADJUSTMENT RECORDED UNDER
   AUDITOR'S FILE NO. 201605060109, RECORDS OF KITSAP COUNTY,
   WASHINGTON, BEING A PORTION OF THE NORTHEAST QUARTER OF THE
   NORTHWEST QUARTER OF SECTION 7, TOWNSHIP 24 NORTH, RANGE 2 EAST,
   W.M., IN KITSAP COUNTY, WASHINGTON.
- 2. Parcel 072402-2-107-2007, described as follows:

  RESULTANT PARCEL D OF BOUNDARY LINE ADJUSTMENT RECORDED UNDER

  AUDITOR'S FILE NO. 201605060109, RECORDS OF KITSAP COUNTY,

  WASHINGTON, BEING A PORTION OF GOVERNMENT LOT 2, OF SECTION 7,

  TOWNSHIP 24 NORTH, RANGE 2 EAST, W.M., IN KITSAP COUNTY, WASHINGTON.

# **Project Location Photographs**



From the north –  $30^{th}$  Street



From the west – Hillside Drive



From the west – Hillside Drive



From the west – Keel Avenue

# **Comprehensive Plan Designation and Zone**

Both parcels for the proposed project are zoned Urban Low Residential, and are situated in the East Bremerton Urban Growth Area (see Exhibit D).

# **Existing and Adjacent Land Use:**

Site: Currently, two parcels, totaling 36.7 acres. The site is vacant, densely forested

and the terrain is flat to rolling to steeply sloped -- up to approximately 40% in

areas.

North: ROW of 30th Street NE, across which lie approximately seven single-family house

lots, including some in Wischhoefer's Second Addition. The area is zoned Urban

Restricted.

East: Four parcels, all vacant/undeveloped and all zoned Urban Restricted – three of

which are owned by the Pensco Trust/John Fisher IRA, and one of which is owned by Thomas and Sharon Kubisa. The parcels range in size from

approximately 2.5-11.5 acres.

West: ROW of Hillside Drive NE (constructed) and Cheney Street (platted); Rozewood

Estates Number Three, Short Plat 7283, Short Plat No. 61, all single-family homes

and the area is zoned UL and UR.

South: One single-family house lot of approximately 5 acres in size, owned by Mark and

Jennifer Hightower. NE Enetai Beach Road runs parallel, and in close proximity,

to the shared boundary.

# **Project Proposal - Introduction:**

The proposed project is to develop this UL-zoned property into a single-family, detached home subdivision. At this preliminary, investigative stage – three similar, but different lot configurations – or "options" – are being considered for development of the property into single-family residential lots, with general conformance with Kitsap County zoning specifications for Urban Low Residential zoning (5-9 du/ac) and City of Bremerton R-10 zone requirements. While all three options have in common the characteristics, features and issues discussed below in the "Topics for Discussion" portions of this proposal, the differences among them are as follows:

Option 1: (by Map Ltd.) 166 single-family detached house lots, as depicted in Exhibit A

<u>Option 2</u>: (by Team 4) 189 single-family detached house lots, with a minimum width of 50 feet per lot, as depicted in Exhibit B

<u>Option 3</u>: (by Team 4) 189 single-family detached house lots, with a mix of 62 lots at 40 feet wide and 127 lots at 50 feet wide, as depicted in Exhibit C

In brief, the three options offer diverse balances of the variables of density, affordability, preservation of existing landforms and habitat, and connectivity to existing neighborhood and as follows:

- Option 1 provides the lowest density and the greatest natural feature preservation, but offers less affordable lots, a lower variety of lot size and only minimum connectivity.
- Option 2 is the most intense, but offers more desirable lots in part because they are almost entirely uniform in size, offers significant street connectivity, but has a lower level of preservation.
- Option 3 offers a greater variety of lot size, improves natural feature preservation to a greater degree than Option 2, and has the highest level of street connectivity and attendant traffic dispersal.

# **Project Proposal – Topics for Discussion:**

- 1) Jurisdiction: The property is in unincorporated Kitsap County, but is in the City of Bremerton Urban Growth Area (see Exhibit D). The City and County do not have an Interlocal Agreement and therefore the review and approval process will be through Kitsap County DCD with the County Zoning Ordinance and Critical Area Ordinance to be followed unless we annex into the City.
  - As discussed below, sanitary sewer will be provided by the City of Bremerton. The City, through Ordinance 5306 has revised Section 15.03.040 of the Zoning Ordinance to require properties requesting sanitary sewer service to be annexed to the City. There is an exemption section that will allow the City Council to extend service without annexation if annexation appears unfeasible. We must address this with the City in order to finalize the site plan for compliance with the appropriate Zoning Ordinance.
  - Therefore, we need to discuss and determine the viability of annexation in concert with the City. The site is remote from existing city limits, but existing Power of Attorney agreements with existing parcels may allow a successful process.
- 2) Utilities: The site is within the City of Bremerton Sanitary Sewer service area as stated above. The site will need a Pump Station with a force main delivering the sewage to the existing City system. We anticipate that the city will require the sewage to be pumped to an existing pump station near 30th Street and Perry Avenue. We should discuss the capacity of the City's existing infrastructure and identify any upgrades that may be required.

Water service will be from North Perry Water System. At this time, we do not know if the District's existing infrastructure is suitably sized for our additional demand. We will coordinate with NPWS for service and any required upgrades. We expect the development will be served by Puget Sound Energy and Cascade Natural Gas.

**3) Critical Areas:** The Fisher holdings include areas not included in this development proposal. These areas, as well as areas within the development proposal, include critical areas such as steep slopes, streams, wetlands, and eagle trees.

We will retain a Geotechnical Engineer to identify the steep slopes to define setbacks and work methods to allow reconfiguration of the slopes, and to define other geotechnical design parameters. This work will address all the Fisher holdings as future work outside of the plat boundaries will occur in or near steep slopes.

It is intended that the proposal will include the development and enhancement of the views from the site through selective tree removal. The geotech, together with the arborist, will define the requirements for the safety of this work.

The geotechnical analysis will determine the acceptability of our grading plan to ensure slope stability and erosion control. Setbacks from top of slope and methodology of fill on existing slopes will be important factors in the ultimate configuration of the lots and associated infrastructure.

Stormwater management infrastructure and possibly water distribution facilities will be built on land outside the plat boundary. The construction of these facilities will need to comply with Geotech requirements provided in the Geotechnical Engineering Report for the project.

We will retain a biologist to address any wetlands or streams that may exist onsite of the plat or near the boundary of the plat as buffers may encroach onto the development. The Biologist will need to address the Bald Eagle nests/perch trees reported to be on the site. The Bald Eagle is no longer listed as an endangered species, but some construction limitations may be proposed or required within 300 feet of a nesting eagle.

**4) Traffic:** The project will engage a Traffic Engineer to prepare a Traffic Impact Analysis (TIA). This project will generate about 2000 end trips per day that may negatively impact Level of Service in the surrounding road network.

The development options include varying degrees of street connectivity. We will look to the City and/or the County to provide input on a preferred option; once that option has been chosen, the TIA will be undertaken.

The Traffic Consultant will coordinate with the Engineering Departments at the County and City as those agencies will review the predicted trip generation and distribution and

identify intersections for potential further study. We hope the City will share known concerns at the Pre-Submittal Meeting.

- 5) Views: The desirability of lots within the development will be increased significantly if the view potential of the site can be enhanced. Currently the view is obstructed by trees on adjacent Fisher holdings (to the east; see figure on page 2). Therefore, tree removal outside of plat boundaries is proposed. We hope the City can provide guidance on this process.
- 6) Streets: Kitsap County and the City of Bremerton have Street Standards that define construction of streets to be Public Right of Way streets to be maintained by the jurisdiction. The standards do not match. The County discourages development of public streets in residential developments; private streets are preferred to eliminate long term maintenance expenses. On the other hand, our understanding is that the City of Bremerton still accepts Public Streets. We will need to determine which jurisdiction will process the application and select which standards we will adhere to. Because this area will ultimately if not immediately be within the Bremerton city limits, we may choose to use the Bremerton Street Standards so that the streets will in due course be dedicated to, and maintained by, the City.

Please note that Map Ltd's layout (Option 1) did not include improvements to the Hillside ROW; it is assumed this was done to allow the neighbors to see/feel less change by retaining a somewhat wooded strip and pedestrian path.

We consider this as an option for us, but we want to hear from the City and perhaps the County on their preference/thoughts on the concept of street connectivity. The Rozewood Estates plat (to the west) has dead end streets that likely expected Hillside to be constructed and provide connectivity for emergency vehicle access and safety.

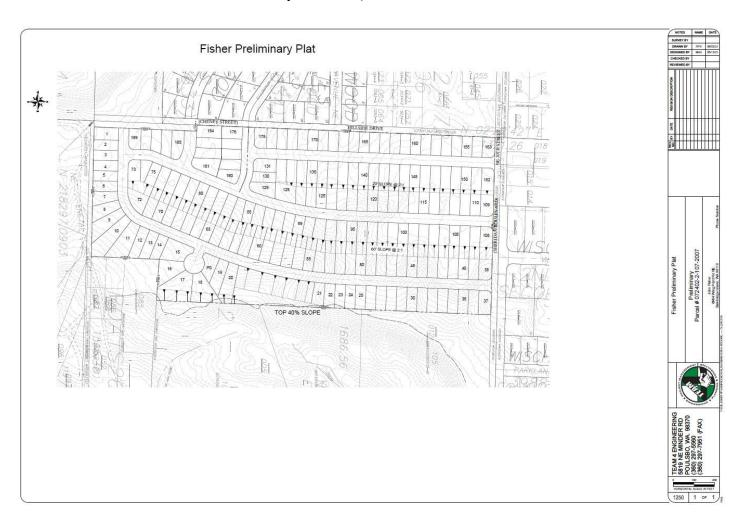
- 7) Stormwater Management: The stormwater management systems today require Quantity Control and Quality Enhancement facilities to comply with state mandated requirements. Because the Fisher holdings include waterfront, we propose to provide quantity control by using direct discharge to the bay. The use of direct discharge will simplify the design and construction required. This approach may require a Shoreline Substantial Development Permit (SSDP) unless we can keep the cost of construction within 200 feet of the shoreline below a threshold cost. We hope the City can clarify and stipulate if the SSDP is required.
- **8) Process:** Both the City and County include the SSDP and the Preliminary Plat as Type III processes, meaning a public hearing is required.

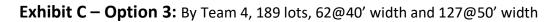
# **Exhibits**

Exhibit A – Option 1: By Map Ltd, 166 lots, 40' x 100'



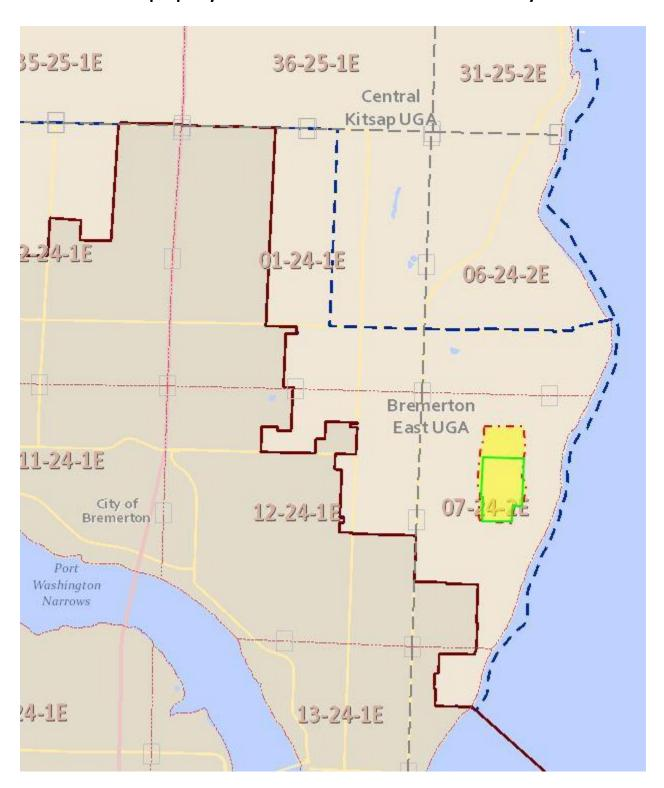
**Exhibit B – Option 2:** By Team 4 189 lots, 50' x 100'







**Exhibit D: Fisher property in relation to area UGAs and current City Limits** 





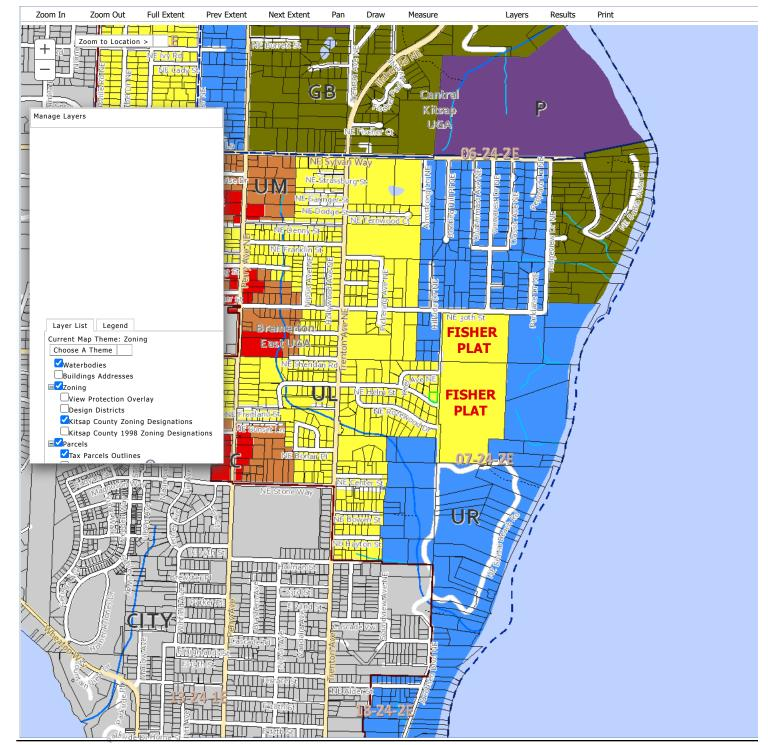
Search Options Parcel No
Site Address
Mail Address

### Parcel Search

Show results in a table, not the map.

Contact GIS Disclaimer

Map Scale: 1: 10,000





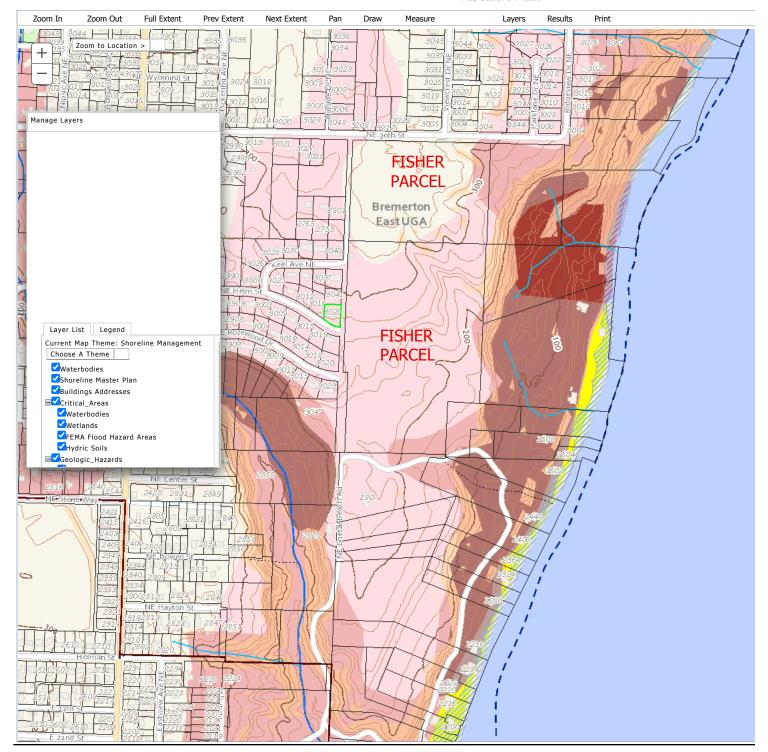


### Parcel Search

Show results in a table, not the map.

Contact GIS Disclaimer

Map Scale: 1: 4,800



# Published for October 25 Study Session

# ITEM A4 – Public Comments

From: christie schultz <christiesue5150@yahoo.com>

**Sent:** Wednesday, October 18, 2023 9:35 PM **To:** City Council < City.Council@ci.bremerton.wa.us>

Subject: Proposed sewer hook-up for Fisher plat development

I live on Candy Cane Lane, otherwise known as Viewcrest Drive, just to the north of this proposed development. Lived here 22 years now. My family was associated here years prior, working on the Bangor base construction. I am happy being in the county, and believe me, my property taxes pay for services, it's not like I'm enjoying urban benefits for free. My septic system works just great and is well maintained.

The question before the Bremerton City Council right NOW is, whether to allow a hook-up for the Fisher plat proposed development of 186 units. At the meeting of Oct 18, 2023, it was plain the locals don't want it, anymore than they wanted to be annexed into the city, and we sure don't want sewer lines and sewer taxes. It looks like both proposals are being driven by the same person, a developer with a desire for high density housing.

Two speakers at the meeting made good sense, Gary Anderson (spoke for the development team) and Judith Krigsman on open mike (please review what they had to say.) I'm sorry to say I was really put off by the presentation by Ms. Hitch, she did not speak clearly and I have no idea what facts and figures she was putting out; perhaps that was intentional, I'd hate to think so. It sounded like more taxes, and your average citizen doesn't want that either!!! Indeed, the entire proposal is VERY vague, the developer is trying to get an ok for a sewer hook-up (so he can get a loan!!!) with absolutely NO clear plan for the type of sewer piping, where it will be laid; is it above ground, below ground, how much street is he planning to dig up, will it rupture in a tectonic event and flood the area and salmon streams with high pressure fecal matter??? I liked VERY much what Mr. Anderson said, because there is a LOT of research that needs to be done yet, and for that reason alone, with no clear reliable plan, the city should take pause prior to facilitating ANYTHING regarding the development. Make them do their homework first. Please.

There aren't very many "pros" to this development, not for citizens and local residents. Invoking the UGA/GMA ordinance(s) sounds great until you take a closer look at the terrain. The Fisher annex is NOT a good place to build, **which is probably why no one has built on it yet**, the land slopes (a 15 foot drop off 30th at the end of Viewcrest), the soil is friable.

The City of Bremerton needs to consider if their sewer system can handle 186 more homes hooked to their system. Can the roads in that area handle the new units? There USED to be an elementary school sitting where Mountain View Middle School is right now, but that was scooped off the map. Where did you plan to bus all those small children (K-5th grade) from the 186 units, for education? Have you planned for all the traffic from the buses?

There is no plan for storm-water run off from this proposed development, you can't just dump it into an ecologically fragile zone. There are many other concerns involving salmon streams, environmental impact and geological fitness of the terrain and soil in the area, but those are more properly addressed with the county. In the long run, what is the City of Bremerton letting themselves in for if they green-light the hookup for this proposed development? And what will the Bremerton of the Future inherit when all this grows into reality? The citizens who live in the area of the Fisher Plat are pretty upset. There is talk of hiring lawyers and filing injunctions.

Judith Krigsman brought up something I worked on with her and the rest of the Illahee community some years ago. As I recall, the entire eastern shore of our peninsula, from Gilberton, through Illahee, Illahee Park, Candy Cane Lane, and the Cheney estates (now the Fisher properties) was designated a Greenbelt BY THE COUNTY and along with that comes certain restrictions on building, not the least of which is a low, protected density zone. Candy Cane Lane (Viewcrest) is designated a wildlife corridor (and believe me, it is.... lots of critters in our yards!)

You need to consider whether removing this aquafer recharge area will impact the supply from North Perry Water; we LIVE here, and know that every hot summer, North Perry Water runs incredibly low.... adding 186 units, and subtracting all that aquifer recharge forest is going to strain our water supply. Septic systems help to recharge the aquafer, which is why they are preferable to sewer systems when considering the "green" aspect of any development.

Please don't approve a sewer hook-up for this development. My concern is, once the high pressure, lift-station-enabled sewer system has been installed for the development (going over one or two salmon creeks) THEN a developer will come in and disrupt the forest and that ecosystem, then suddenly find there are geological problems with this development, and the land will sit there, naked and un-used for years. If you look at Illahee Creek delta, you will see what deforestation and urban-growth run-off does to the shoreline. Bare land erodes QUICKLY and urban sprawl creates massive storm run-off. This too will happen to the Enetai area, and the Fisher annex.

No one gives a hoot about the UGA/GMA except the developers. I heard repeatedly a cadence of "we need more homes" and that's a lot of hogwash. We need the high-density homes near the city core where the services are, not on the shoreline where there are no stores, no schools and no bus lines. There are empty places to develop all up and down the 303 (Wheaton Way) corridor. This is a situation where a developer got some unbuildable land for a relatively cheap price and wants to make a killing with a high-density development. Stripping away all the emotions and greed attached to this proposition (yea or nay) what this seems to be boiling down to is Greenbelt vs. Development. You as our elected officials, need to consider, do we allow our community on the peninsula to become an ugly, over-developed extension of the Seattle side? Or do we try and preserve a bit of nature next to our homes, and make the Bremerton area a beautiful upscale place to be? All the "Quincy Square" art is not going to make this an attractive destination; those tourists on the ferry and cruise ship want to see trees, not "art." How about building a few natural walking trails???

We citizens who LIVE here would beg you to look at the bigger picture, and understand that developing the eastern shoreline is NOT an inevitability, it's badly thought through and an ill-considered proposition. It's causing more problems than it is solving. Please do not facilitate high density development in this region. Maybe you should consider taking some of the money you plan to pour into the "art" for Quincy square, and think of buying the Fisher plat for a park! What a concept.

Thank you for your time, best regards, Christie Schultz

**From:** Bill Gannon <wilgan47@yahoo.com> **Sent:** Thursday, October 19, 2023 1:41 PM

To: City Council < City. Council@ci.bremerton.wa.us>

**Subject:** City council meeting Oct 18

My name is William Gannon and I live in the county at 3118 Viewcrest Dr. which is very close to that Fisher Plat project. At the council meeting last night, the public presented evidence this project will destroy the habitat for a substantial amount and variety of wild life, plus decrease the quality environment. This area has low vehicle traffic and a beautiful forest, which city and county residents to escape the summer heat and visit nature.

This area as it is improves the quality of life for everyone that uses it. It is also provides vital living area for wild life.

By a narrow interpretation of your operating guidelines, you just provide a sewage removal service to the community. Your service is not needed in the county, the county has it's own standards for development.

This developer is trying to squeeze through the laws to maximize his profit by offering to build a expensive sewage line for free. It is not free. It will drive up the cost of community services provided to the residence.

This project does not fit into the Kitsap County Comprehensive Plan 2044. The plan talks about planning community growth around government provided services, transportation hubs and upgraded utilities. It also states we should protect the environment. Everyone in the room could see that this attempt by a small, but very wealthy corporation to make a large profit at the expense of county, city and people of Bremerton.

Please do your civic duty and vote no on the sewer expansion project.

Bill Gannon

From: Sarah Palama-Hoffer <sarahpalama@gmail.com>

Sent: Thursday, October 19, 2023 12:05 PM

**To:** City Council <City.Council@ci.bremerton.wa.us>; Garrett Jackson

<Garrett.Jackson@ci.bremerton.wa.us>; Janelle Hitch <Janelle.Hitch@ci.bremerton.wa.us>; Ned Lever

<Ned.Lever@ci.bremerton.wa.us>; kwalters@kitsap.gov

Subject: Public meeting.

# Good morning,

I just wanted to start by saying thank you for letting all of my neighbors and myself speak yesterday. I know it was overwhelming to hear from so many people that are not technically any of your constituents. You can understand why a lot of us were so passionate when it felt like the developers engineering team was making it very clear that we were not Bremerton residents. Which was ironic because none of them are Bremerton residents and neither is the developer. Councilwoman Frey, thank you so much for speaking up for us. A lot of us felt acknowledged by your comments and want you to know we appreciate it. Looking at the urban growth boundaries for east Bremerton, it seems a large majority of that 303 corridor and residents along illahee are also not considered Bremerton residents so I am sure they also share our passion for feeling under represented in situations like this. We contribute to businesses in Bremerton just as much as city residents ,have our children in bremerton school district and support city businesses in numerous ways. I for one saw that our children's school, Kitsap Lake Elementary, did not have a PTA so I figured out how to start a nonprofit and incorporated through the state and IRS in a month so that the school did not go without a parent teacher organization. If you're wondering why we do not go to our district school which is view ridge, it's because our oldest is a highly gifted student and Kitsap Lake is the only school in the district that provides those services to the gifted kids in the district. We miss our district school but knew this was the right choice for his academics. We love this community dearly and while we are not city residents, we are part of Bremerton. That being said, is there a way to be notified on when this decision will be made so we are able to be there in person? All of us are running on hopes and dreams at this point but I know we all want to make sure to stay on top of the decision if there are further questions to be had or answered. Thank you again and have a great rest of the week. Below you will find a few articles to have on hand.

One published in the Kitsap Sun and the other from a King 5 story from last night.

Sincerely, Sarah Hoffer

https://www.king5.com/article/news/local/bremerton/development-proposal-bremertonconcerns/281-c0518811-a450-4945-bbad-0bc556ab5bb3

https://www.kitsapsun.com/restricted/?return=https%3A%2F%2Fwww.kitsapsun.com%2Fstory%2Fnew s%2F2023%2F10%2F17%2Fdeveloper-asks-bremerton-to-approve-sewer-utility-for-189homes%2F71171467007%2F#lnwapr62m93v0xc6xee

**From:** City Council <City.Council@ci.bremerton.wa.us>

Sent: Friday, October 20, 2023 10:57 AM

**To:** City Council <City.Council@ci.bremerton.wa.us>

**Cc:** Greg Wheeler < Greg. Wheeler @ci.bremerton.wa.us>; Kylie Finnell

<Kylie.Finnell@ci.bremerton.wa.us>; Thomas Knuckey <Thomas.Knuckey@ci.bremerton.wa.us>; Andrea

Spencer < Andrea. Spencer@ci.bremerton.wa.us>; Garrett Jackson

<Garrett.Jackson@ci.bremerton.wa.us>; Janelle Hitch <Janelle.Hitch@ci.bremerton.wa.us>; Robert

Endsley < Robert. Endsley @ci.bremerton. wa. us>; kwalters @kitsap.gov

Subject: Citizen Message - Public Comments on Fisher Plat (Steven Harris)

Attn: Council Members (FYI)

A voice message was received at the Council Office on October 19 at 8:54 AM from Steven Harris. He provided comments in support of "Resolution No. 3367 to authorize the Extension of Wastewater Utility Services to the Fisher Plat located within the East Bremerton Urban Growth Area"; and emphasized the need for more housing.

Since he also referenced King 5 News, I've copied the link below to the online article and newsclip for your reference:

https://www.king5.com/article/news/local/bremerton/development-proposal-bremerton-concerns/281-c0518811-a450-4945-bbad-0bc556ab5bb3

Mr. Harris did not request a call, but left his contact information as (315) 657-1870.

Lastly, a copy of this email will be included in the record for the October 25 Study Session.

Christine Grenier
Legislative/Auditor Assistant
Bremerton City Council
(360) 473-5280
www.BremertonWA.gov



From: Anthony Augello <chipaugel77@gmail.com>

Sent: Friday, October 20, 2023 9:24 AM

To: City Council <City.Council@ci.bremerton.wa.us>

Subject: Fisher plat concern

To Whom It May Concern,

Please provide the code that the Bremerton City Council is considering that gives Bremerton a potential right to extend sewer utility service through a non-contiguous unincorporated area in which the residents voted 90% not to be annexed so that the sewer system will reach a proposed urban growth area (UGA).

Also, please provide information that shows the proposed UGA is actually considered part of the City of Bremerton already.

Thank you, Anthony Augello From: Anthony Augello <chipaugel77@gmail.com>

Sent: Tuesday, October 24, 2023 9:47 AM

**To:** City Council < City.Council@ci.bremerton.wa.us> **Subject:** Re: Concerns RE: Fisher Plat (Anthony Augello)

Thank you. Also, if legal at all, what is being done to ensure the plans, proposed scope of work, and details of the project are reviewed beforehand to address all the environmental impacts resulting from this proposal, including wildlife, fisheries and Puget Sound contamination, as well as increased traffic, emergency access concerns, infrastructure, and pollution?

SUBJECT: Sewer Availability for the Development on the Fisher Estate for everyone

The environment is the source of life for everyone. We must balance the natural cycle that exists between the environment and the lives of human beings, plants, and animals.

Team 4 Engineering needs to understand that the Illahee community saw this coming back in 2006 and 2008, so the community got together and wrote a Community Plan. I was part of that committee. Our Board of County Commissioners approved this plan, and you will find it part of the KC Comprehensive Plan. Illahee's boundary is a stone's throw from 40 St. In our Illahee Community Plan this area is zoned Restricted, and Greenbelt with a View Protection Overlay for this area. There is a reason for this. I suggest Team 4 Engineering revisit the Illahee Community Plan and the Kitsap County Comprehensive Plan. This would benefit them. The terrain is not suited for sewers. Illahee's zoning reflects this.

In the Illahee Community Plan we address the Bremer-Cheney-now Fisher Estate. This wildlife patch connects to Illahee State Park and then to the Illahee Preserve. There is a reason the zoning is Restricted, Greenbelt. Kitsap County recognizes the fragility of the area and chose to listen to its Illahee neighbors and enforce and endorse Illahee's Community Plan. It works well and rearranging the environment with 189 new homes and sewers would be a grave mistake.

In closing, this property contains this land of historical significance. The very founder of Bremerton, Mr. Bremer, saw this property as a special place to live, The Cheney family saw the value of the forest, this is our history, Bremerton's history. Will the Fisher family find a way to recognize the historical and environmental value of what they are proposing? Sewer approval for this property will open Pandora's Box beyond what we can imagine now and would be a travesty to our community and the wildlife community existing there now. Do not allow this to become unbalanced.

It is our responsibility to see this does not happen and work together for a more sustainable future. This request by Team 4 is not viable.

Respectfully submitted: Judith Krigsman 5171 Illahee Rd. 360 792 6934

From: Judith Krigsman < KRIGSMAN83@msn.com>

Sent: Friday, October 20, 2023 7:58 PM

To: City Council <City.Council@ci.bremerton.wa.us>

Subject: Public Comment re: Sewer Availability for the Fisher Plat

Please distribute the attached public comment letter to each City Council member.

Thank You

Judith Krigsman 5171 Illahee Rd. NE Bremerton, WA. 98311 360 792 6934 email: krigsman83@msn.com From: Larry Thomas <stonetheking@hotmail.com>

Sent: Sunday, October 22, 2023 7:57 AM

**To:** City Council < City.Council@ci.bremerton.wa.us>

**Subject:** New housing development in Enetai.

We the people in Illahee and Enetai do not want a new housing development in this peaceful neighborhood. We do not want you superseding the residences sediment of a developers sewer system.

**From:** Suzanne Rowley <smrowley@gmail.com> **Sent:** Monday, October 23, 2023 12:45 AM

To: KWalters@kisap.gov; City Council <City.Council@ci.bremerton.wa.us>

**Cc:** Kathie.lustig@icloud.com

Subject: Land development between E 30th Street, Trenton and Rozewood

Bremerton City Council and County Commissioner Katie Walters,

The City of Bremerton and the County of Kitsap have an important decision in front of them. Some may say, "our decision is only," Is the city able to handle sewer hook up for this development?". Others may say, "our decision is only whether we will allow the permitting of this development". But as we all know personally and professionally, especially if we are in public or elected service, all decisions have rippling ramifications.

When the "circle" was drawn to decide where to attempt to keep high density zoning so that Bremerton did not proceed into urban sprawl, probably it was innocent enough deciding on a distance from the City center without looking at specific areas within that distance. If people had looked at this land in particular, they would see that it is not flat like the land above Safeway, or behind Wilco for example, [offered as an example where high density housing was allowed to be built], the property of the old Cheney estate, in contrast, consists of steep hillsides and ravines.

I do not know how many of the County Commissioners or City Council has walked the trail from the end of Keel to the end of 30th but if they had they would see, not only the beauty of this old forest- [maybe 2nd growth],- but how fragile it truly is. I am offering to meet anyone so inclined to walk this trail with me. I am flexible on my time on most days besides Tuesdays. You would see the site of the huge cliff collapse of 8 to 10 years ago that fell, giving an unobstructed view straight across the water to Port Orchard and the thicket of Alders that have grown up in the aftermath. You would also see where the new cliff edge is being eroded with the potential to break off a new section. You would see the small erosion near the trail that probably by next spring, will have opened to a larger gully funneling rain water down below. These are examples of the incline of this forested area and how rain is continually trying to wash it down to sea level.

You would also realize that what is holding this area of land is the trees. Huge old trees. In order to build at this density a person would have to do 1 of 2 things: after cutting down all the trees, either build each house as a house on a hillside, driving pilings deep into the earth, or take the dirt off the high points and fill in the ravines and gullies to make it more flat. And of course when you cut down all the trees you create more problems with rain and water runoff without the roots taking up a huge quantity of water. Not to mention the carbon dioxide not being absorbed and the oxygen not being released.

The City and County both talk about preserving the environment but then one decision at a time, in isolation, they allow construction to build on fragile land by making small mitigations. Mitigations that really are not equal to what has been destroyed. They look at each decision in isolation and say, "well, ok with this one". And then, "ok with that one". At times the companies even cut down trees, or make other beginnings to their plan without proper clearance or approval and then go, "opps, my bad. Fine me and I will pay" and the city or county goes, 'ok, what can we do about it now'.

So, if you are interested in looking at the real repercussions of what your decision means, contact me, in a group or individually, and I will walk you thru the trail so you can see the true meaning of your decisions.

At that point you will have sufficient information along with the other information you already have, to make this important decision.

I am thinking that 1 house per 1 acre or 1 house per 2.5 acres would make these houses safe enough not to end up down at the bottoms of the ravines, would preserve the integrity of the land and still make the developer gobs of money.

Suzanne Rowley

2507 NE 30th Street

Bremerton

360-509-9263

#### Fisher Plat - Public Hearing from Bremerton City Council on 10/18/2023

#### **Developer Response to Comments**

<u>Developer Reputation</u>: Comments were made disparaging the Fishers as having a poor record and reputation as developers.

- This must be an error.
- The Fishers are from outside of the area and have never engaged in land development in Kitsap County, or anywhere else for that matter.
- The Fisher family spends their summers at the property; they have 4 young children, they purchased the property because they love the area.

#### **Zoning and Density**:

- The zoning for the property is Urban Low Residential (5 − 9 DU/AC). Kitsap County may object or challenge any development that does not meet that target. That density is not achievable with onsite septic systems.
- Kitsap County recognizes community drainfields as a suitable method (under GMA) to achieve urban densities for properties within the UGA where sewer is not readily available or cost effective to provide.

#### Total Acres owned by Fishers:

- Someone stated they own 100 acres, they own ~65 acres. The proposed development area is ~35 acres on the Western most two parcels.
- Furthermore, the contributing area served by the proposed sewer pump station does not include the waterfront Fisher properties.

<u>Previous Property Owners Intent</u>: Comments were made suggesting the previous owners (Cheney family) intended for the property to remain undeveloped and/or developed at much less density.

• In May 2016, the Cheney family wrote a letter to the Kitsap County Planning Supervisor which strongly opposed against changing the zoning from Urban Low Residential (5-9 DU/AC) to Urban Restricted (1-5 DU/AC).

#### **Sewer Capacity Analysis:**

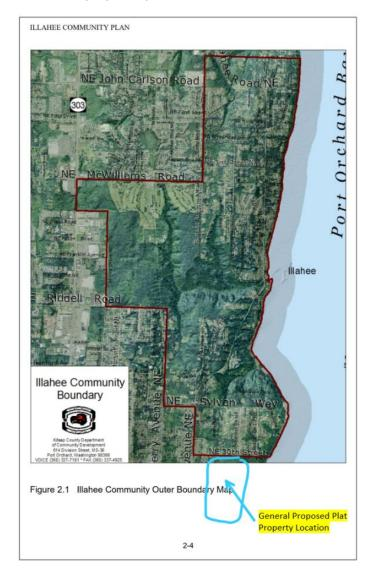
- The Perry Avenue sanitary sewer collection system is well under the capacity of the full buildout of the existing service area and the proposed pump station contributing area.
- The City Engineers concur there is enough capacity in the collection and treatment systems.

#### **General Topics:**

- We are at the start of a multi-year process
- Granting us permission to connect to the sewer isn't approving a housing development
- We don't even know if the project is viable.
- We are asking permission to connect to sewer because we think it's the best long-term solution for development in the area. The property is in the UGA and eventually will be part of Bremerton. The alternative is septic systems or a community drain field.
- The purpose of the plat presented as 189 units was for the purpose of the sewer study. We had to complete a study that represented the density provided by the zoning. We do not know what a potential development could look like because that process hasn't started. Again, we are at the very beginning of the process.

#### Illahee Community Plan:

• Someone mentioned the 2008 Illahee Community Plan. This property was NOT included in that plan. We found the plan and it discusses many topics as presented, although the Illahee community plan boundary is North of the proposed parcel location, see below. Therefore, the plan is not applicable to the proposed plat area.



**From:** kathie.lustig@icloud.com <kathie.lustig@icloud.com>

Sent: Tuesday, October 24, 2023 1:38 PM

To: City Council < City.Council@ci.bremerton.wa.us>

**Subject:** Public Comments re: Enetai Sewer Extension request

Dear City Council,

I thank you for giving the public opportunity to express their opinions and feelings about the pending sewer extension request and the serious ramifications it could have on our neighborhoods. To make a decision that impacts the lives of all the surrounding residents to this proposed subdivision AND NOT consider the ramifications is irresponsible leadership. It appears that based on some of the City Council members comments, that they have not walked the parcels or the surrounding areas adjacent to it. Im not sure how members can vote on this sewer extension request under these circumstances without doing due diligence on these parcels. This is a historical property once owned by Bremerton founder William Bremer with topography that is the same as Illahee State Park. It is adjacent to a wildlife corridor. The council, at a minimum owes it our community the effort to walk the area and visually see how their decision could open the door to destroy a fragile old growth forest and destroy neighborhood character and safety before making this decision. To put blinders on and state that this is a "deceptively" complex and reduce it to only a "utility" provider service using a loophole in the rules is an insult to the community.

The CC Chair has made some statements on Instagram that are, in part, inaccurate and with no ability for anyone to comment or correct the information. The proposed draft subdivision is **189 homes** vs 100+ stated on the instagram post. Minimizing the density does not serve to inform the public. Claims the developer will pay the entire cost of extending the sewer to the parcel but fails to mention those costs will be passed on clouds the facts. Passed on to anyone purchasing a home in his proposed subdivision and other residences forced to hookup (when septics fail) to that reside 200' of the sewer line and have to pay the developer a fee. This cannot be simplified as a no-cost benefit to the city or to the residents in the area. The developer is only bearing the "initial" costs of the sewer line connection that he needs to build his subdivision with potential gross income of \$140 Million dollars (based on \$700K x 200 homes). This is nothing more than an investment with high returns. Don't sell out our neighborhoods and old growth forest for short-term gain being dangled in front of you for the profit of one developer and/or investor partnerships. The real value is in the residents who live here and truly care about their properties and community.

The map posted on Instagram shows the developer's other adjacent properties for "potential development". One only has to walk the beach and the property, to see those adjacent parcels have little "development" potential given the slope and unstable soils alone. The attached maps showing hazards make it abundantly clear how unsuitable it is. The developer wants to removed trees at the top of the other parcels so his subdivision could have better views. Those adjacent parcels are zoned "Urban Restricted" (Blue) just as most all the parcels and lots around it. There is a reason the county came in, in 2016 and rezoned a large swath of coastal parcels in this area to Urban Restricted. It's unclear why the zoning in the area even didn't go a step further.

#### **HISTORICAL ZONING ON THESE PARCELS**

"The proposed development is currently zoned Urban Low-Density Residential, e.g., the County has already slated it for development.". Perhaps some history on the zoning changes to this property

would be helpful to put into perspective. My attached maps hopeful provide some detail and simplicity. The information is pulled off the current Kitsap County GIS Parcel Search map and the date of the data used to create it is unknown. The information I have conflicts with the information submitted and presented by Jon Rose, with the company designation of Alchemy Development in this weeks study packet. It has no address or identifying information below the logo.

As a professional Cartographer/ graphic artist, I have designed maps, charts and graphs to present information accurately, properly sourced and in a professional reader-friendly form. The one-page "Fisher Plat Comprehensive Plan and Regulatory History" and attached maps of comprehensive plans by year are not reader-friendly by any means. The maps are illegible and cover too big of area to see any real detail. An unreadable map serves no purpose and nothing more than a filler to back up a one page undated typed statement with no letterhead that doesn't represent all the facts.

#### The facts are:

- 1. The County rezoned a large swath of parcels abutting the shoreline from Manette up to the north to 30th for these purposes in 2016 to Urban Restricted. See <u>blue areas</u> that surround the Proposed Fisher Plat on ZONING.pdf.
- 2. Kitsap County has NOT planned for 25 years that these parcels are targeted for Urban-level growth. **The County deemed these parcels should be Urban Restricted in 2016**.
- 3. The Cheney Foundation (former owners) opposed the rezoning to Urban Restricted. They did some lot line adjustments to the parcels resulting in reconfigurations with the less steep areas combined into the top two for future development purposes and just prior to putting the property up for sale for 5 million dollars. The Cheney Foundation then offered a compromise to the County, that allowed the other parcels to be rezoned Urban Restricted and the top two parcels to remain Urban Low Residential.
- 4. The other property owners adjacent on all boundaries to the Cheney Foundation parcels (now Fisher) were NOT notified by the county of any changes/rezoning or the Compromise Agreement between the County and the Cheney Foundation prior to its sale in 2017. (Attached) Apparently the County has no requirements to notify adjacent property owners of lot line adjustments within contiguous parcels.
- 5. The property owners adjacent to (west of) the Fisher parcel on Hillside (south of 30th) had their properties rezoned in 2016 to Urban Restricted apparently <u>without</u> notification from the county. **Residents are only learning now what has transpired**.
- 6. It is unknown how and when they Cheney Foundation was notified of the rezoning on their parcels, allowed to oppose it, when other property owners were not? The Hillside owners parcels are flat relative to the former Cheney parcels allowed to remain Urban Low-Residential.
- 7. The shaded and colored areas reflected on the Hazards map show the significant Critical Areas on the Fisher properties. IE: Dark is bad. That hazards are too numerous to address at this time.
- 8. A map with smaller contour intervals would reflect the actual detail of topography of the proposed subdivision. I have requested updated data and smaller scale maps.

- 9. The steep and uneven topography on these parcels is essentially the same as **Illahee State Park**. A wildlife corridor connects it to the Fisher parcels.(See olive green on ZONING map)
- 10. It is unclear why the GB (Wildlife Corrider) directly adjacent to the Fisher parcels did not continue south. Anyone whom has walked the area or resides around the Fisher Plat parcels knows full well the animals that move through here. It is a wildlife corridor.
- 11. The proposed Narrative for the sewer line extension mentions the Fisher Parcel has a west boundary with Hillside, most of which is unopened ROW (Right -of-Way) and part of the old growth forest. There is no mention that the development could and likely would open roads (Keel, Helm, Rozewood & Hillside) that feed to Rozewood Estates creating safety hazards in that neighborhood. Opening these roads to 200 homes would essential destroy the quiet safety of this neighborhood. The same would happen to the residents on and off 30th. This property is on an island with only one way in and one way out.
- 10. The preferred sewer extension route construction on Helm would slice Rozewood Estates in half making it a nightmare in our quiet neighborhood.

I sincerely hope that the City Council will fully evaluate this proposed sewer extension request and consider all the facts. Again, I encourage you all to go and get boots on the ground to see for yourself the impacts your decision will have on the neighborhoods around this proposed subdivision and the old growth forest before you sign off on it's destruction. You will see for yourself, that a density of this magnitude is NOT appropriate in this setting. Additionally, it does not fit the City priorities for Regional Urban Growth targeted areas of already existing density and infrastructure. Short-term fiscal benefits do not pencil out at this time in the long-term. Another day, and another parcel. You are their to build, not destroy.

Sincerely,

Kathie Lustig Rozewood Drive Resident

#### BEN B. CHENEY FOUNDATION

"Helping people and their communities"

May 6, 2016

Delivered by Hand May 10, 2016
To: David Greetham
Kitsap County Planning Supervisor

Re:	Parcel No.	Acres
	072402-2-005-2000	22.34
	072402-2-004-2001	19.66
	072402-2-006-2009	3.96
	072402-2-012-2001	<i>9.58</i>
	072402-2-013-2000	9.59
	Total acres	65.13

Dear Mr. Greetham:

I am writing to you as authorized agent for the above-referred properties. These properties have been owned by the Cheney family or their related entities since 1955. Currently, the properties are owned as tenants in common between Entetai Beach, LLC (owned in part by my sister Piper Cheney and me, or related trusts) and the Ben B. Cheney Foundation (referred together as "Owners").

As noted in the Central Kitsap Preferred Alternative Zoning Changes, Kitsap County Planning Department is recommending that the above-referenced properties be restricted by changing the zoning designation for the property from Urban Low Residential (5-9 du/ac) to Urban Restricted (1-5 du/ac).

# We Owners are strongly opposed to rezoning the property to Urban Restricted and request that the zoning designation remain as Urban Low Residential.

The rationale for our request includes the following:

- 1. Kitsap County performed a thorough comprehensive plan analysis in 2012 and designated the properties Urban Low Residential (5-9 du/ac). There is little justification to reduce the potential density of the site to Urban Restricted (1-5 du/ac). Planning staff has advised that the rationale for restricting the zoning designation to Urban Restricted (1-5 du/ac) is due to the steep slopes and other physical characteristics of the parcels. The Owners note that all physical features relating to the Property, including critical areas, have remained unchanged since 2012 and the Urban Low Residential designation was reasonable at that time, and remains reasonable at the present time.
- 2. The Property remains one of the largest, undeveloped water-front, residential properties in Kitsap County. Due to its size, any development of the Property would need to be approved through the Kitsap County subdivision code, Chapter 16.04. This subdivision code provides broad authority to Kitsap County to "regulate the segregation of land and to promote the public health, safety and general welfare in accordance with standards established by the state and county to prevent the overcrowding of land…" and address adverse impacts arising from the development of the parcels. See, KCC 16.04.020. A "strategic" reduction of the density for these parcels is not necessary to mitigate for topography or steep slope as those issues will need to be addressed through the subdivision process.

- 3. The Property is diverse in nature and does not deserve an overall designated change. Surrounded by residential subdivisions to the west and north the Property lends itself to future residential development. The Property does have slopes, wetlands, and habitat protection areas. If future development occurs it would need to be approved through a variety of additional codes within Kitsap County to address density and development concerns, including without limitation Title 12, Storm Water Drainage; Title 13, Water and Sewers; 14, Buildings and Construction; Title 18, Environment; Title 19, Critical Areas Ordinance; and Title 22, Shoreline Management Master Program. A "strategic" reduction of the density for these parcels is not necessary to mitigate for topography or steep slope as those issues will need to be addressed through the various development regulations noted above.
- 4. A reduction to the potential density within the properties is inconsistent with several policies within the Kitsap County Comprehensive plan to encourage growth within the urban areas. This property is designated within the Urban Growth Boundaries for the City of Bremerton. Moreover, the website for Kitsap County acknowledges that a reduction in density may impact "zones being suggested for changes to decreased density, generally to avoid development in critical areas and protect rural areas." Again, this Property is located in an urban area, not rural. The properties immediately adjacent to the Enetai Beach community, which remains highly developed at a much higher density than is being proposed for the property as Urban Restricted. To the undersigned's knowledge, the planning department's request for a reduced density of the property to Urban Restricted is the only decreased density proposal for residential use in an urban area in Kitsap County.

#### Proposed Mitigation.

We Owners of the Property are strongly opposed to changing the existing zoning from urban low residential to urban restricted. As a compromise to the County's proposal we have filed and recorded boundary line adjustments (Recording #201605060109-May 6, 2016). We propose and would support the property having two zoning designations. As you can see by the attached map "Revised Parcels" as file with the County, we propose that the parcels A, D, and E remain Urban Low Residential (5-9 du/ac). As a note, Parcels A & D abut the residential neighborhood and Parcel E has opportunity for further waterfront development. Parcels B & C we propose be designation Urban Restricted (1-5 du/ac) due to slopes, springs and topography constraints.

We greatly appreciate your consideration of this proposed mitigation. If you have any questions I can be reached at (253) 572-2442 or brad@benbcheneyfoundation.org.

Very truly yours,

Bradbury F. Cheney

HAR CHENNES

Cc: Mark Holcomb, Attorney

After Recording, Return to:

Ben B. Cheney Foundation 3110 Ruston Way, Suite A Tacoma, WA 98402-5307

BEN CHENEY FOUNDATION 201605060109

Boundary Line Adjustment Rec Fee: \$ 79.00
05/06/2016 12:13 PM Page: 1 of 7
Dolores Gilmore, Kitsap Co Auditor

### **DECLARATION OF BOUNDARY LINE ADJUSTMENT**

Assessor's Tax Account Numbers:

07-24-02-2-013-2000, 07-24-02-2-012-2001, 07-24-02-2-006-2009, 07-24-02-2-004-2001 & 07-24-02-2-005-2000

Location:

NE 1/4 & NW 1/4 Section 7, Township 24 North, Range 2 East, W.M. Kitsap County, Washington

Applicants / Declarants / Owners of Record:

Enetai Beach LLC and Ben B. Cheney Foundation

**CURRENT** Legal Descriptions:

#### Parcel A

The Southwest Quarter of the Northeast Quarter of the Northwest Quarter of Section 7, Township 24 North, Range 2 East, W.M., Kitsap County, Washington; EXCEPT NE 30th Street.

#### Parcel B

The Southeast Quarter of the Northeast Quarter of the Northwest Quarter of Section 7, Township 24 North, Range 2 East, W.M., Kitsap County, Washington; EXCEPT Ridgeview Drive NE and EXCEPT NE 30<sup>th</sup> Street.

#### Parcel C

The South Half of the South Half of Government Lot 1, Section 7, Township 24 North, Range 2 East, W.M., Kitsap County, Washington; TOGETHER WITH Tidelands of the Second Class to the Line of Extreme Low Tide fronting or abutting thereon.

#### Parcel D

That part of Government Lot 2, Section 7, Township 24 North, Range 2 East, W.M., in Kitsap County, Washington, described as follows:

Beginning at the Northwest Corner of said Lot 2; thence south along the west line of said lot to the Southwest Corner thereof; thence east along the south line of said lot, 660 feet; thence north 1320 feet, more or less, to a point on the north line of said Government Lot 2 which is 660 feet east of the Northwest Corner of said Government Lot 2; thence west along said north line to the Point of Beginning; EXCEPT that portion conveyed to Kitsap County for Hillside Drive NE under Auditor's File No. 1026662.

EXCISE TAX EXEMPT HAY 0 6 2016

Property Taxes are paid thru: 12/31/2016.

#### Parcel E

That part of Government Lot 2, Section 7, Township 24 North, Range 2 East, W.M., in Kitsap County, Washington, described as follows:

Commencing at the Southwest Corner of said Government Lot 2; thence east along the south line of said Government Lot 2, a distance of 660 feet; thence North 330.24 feet to the TRUE POINT OF BEGINNING; thence S 88°29'35" E, 925.0 feet, more or less, to the Government Meander Line; thence northerly along said Meander Line to the Northeast Corner of said Lot 2; thence west along the north line of said Government Lot 2 to a point 660 feet east of the Northwest Corner of said Government Lot 2; thence south to the True Point of Beginning; TOGETHER WITH Tidelands of the Second Class, as conveyed by the State of Washington, situate in front of, adjacent to or abutting the south 330 feet of said land.

#### **NEW** Legal Descriptions:

#### Parcel A

The Southwest Quarter of the Northeast Quarter of the Northwest Quarter of Section 7, Township 24 North, Range 2 East, W.M., Kitsap County, Washington; TOGETHER WITH the west 200 feet of the Southeast Quarter of the Northeast Quarter of the Northwest Quarter of Section 7, Township 24 North, Range 2 East, W.M., Kitsap County, Washington; EXCEPT NE 30th Street.

#### Parcel B

The Southeast Quarter of the Northeast Quarter of the Northwest Quarter of Section 7, Township 24 North, Range 2 East, W.M., Kitsap County, Washington; EXCEPT the west 200 feet thereof; EXCEPT Ridgeview Drive NE and EXCEPT NE 30<sup>th</sup> Street; TOGETHER WITH the South Half of the South Half of Government Lot 1, Section 7, Township 24 North, Range 2 East, W.M., Kitsap County, Washington; TOGETHER WITH Tidelands of the Second Class to the Line of Extreme Low Tide fronting or abutting thereon.

#### Parcel C

That part of Government Lot 2, Section 7, Township 24 North, Range 2 East, W.M., in Kitsap County, Washington, described as follows:

Commencing at the Southwest Corner of said Government Lot 2; thence east along the south line of said Government Lot 2, a distance of 660 feet; thence North 330.24 feet to the TRUE POINT OF BEGINNING; thence S 88°29'35" E, 925.0 feet, more or less, to the Government Meander Line; thence northerly along said Meander Line to the Northeast Corner of said Lot 2; thence west along the north line of said Government Lot 2 to a point 660 feet east of the Northwest Corner of said Government Lot 2; thence south to the True Point of Beginning; EXCEPT the west 200 feet thereof. EXCEPT that portion thereof lying southerly of a line running from a point on the west line thereof, 500 feet south of the northwest corner thereof northeasterly 875 feet, more or less, to a point on the east line thereof which is 200 feet south of the northeast corner thereof.

#### Parcel D

That part of Government Lot 2, Section 7, Township 24 North, Range 2 East, W.M., in Kitsap County, Washington, described as follows:

Beginning at the Northwest Corner of said Lot 2; thence south along the west line of said lot to the Southwest Corner thereof; thence east along the south line of said lot, 660 feet; thence north 1320 feet, more or less, to a point on the north line of said Government Lot 2 which is 660 feet east of the Northwest Corner of said Government Lot 2; thence west along said north line to the Point of Beginning; EXCEPT that portion conveyed to Kitsap County for Hillside Drive NE under Auditor's File No. 1026662;

TOGETHER WITH the west 200 feet of the following described property:

That part of Government Lot 2, Section 7, Township 24 North, Range 2 East, W.M., in Kitsap County, Washington, described as follows:

Commencing at the Southwest Corner of said Government Lot 2; thence east along the south line of said Government Lot 2, a distance of 660 feet; thence North 330.24 feet to the TRUE POINT OF BEGINNING; thence S 88°29'35" E, 925.0 feet, more or less, to the Government Meander Line; thence northerly along said Meander Line to the Northeast Corner of said Lot 2; thence west along the north line of said Government Lot 2 to a point 660 feet east of the Northwest Corner of said Government Lot 2; thence south to the True Point of Beginning.

#### Parcel E

That part of Government Lot 2, Section 7, Township 24 North, Range 2 East, W.M., in Kitsap County, Washington, described as follows:

Commencing at the Southwest Corner of said Government Lot 2; thence east along the south line of said Government Lot 2, a distance of 660 feet; thence North 330.24 feet to the TRUE POINT OF BEGINNING; thence S 88°29'35" E, 925.0 feet, more or less, to the Government Meander Line; thence northerly along said Meander Line to the Northeast Corner of said Lot 2; thence west along the north line of said Government Lot 2 to a point 660 feet east of the Northwest Corner of said Government Lot 2; thence south to the True Point of Beginning; EXCEPT the west 200 feet thereof.

EXCEPT that portion thereof lying northerly of a line running from a point on the west line thereof, 500 feet south of the northwest corner thereof northeasterly 875 feet, more or less, to a point on the east line thereof which is 200 feet south of the northeast corner thereof.

#### **DECLARATION AND WAIVER OF CLAIMS**

This Declaration is made by Enetai Beach LLC, a Washington limited liability company, and Ben B. Cheney Foundation, Inc., a Washington non-profit corporation, "Declarants" and owners of the real property legally described herein for the purpose of adjusting the common property line between the said parcels without creating any additional lot, tract, parcel or site.

We, the owners of all the property described herein, do hereby acknowledge and agree to hold Kitsap County harmless in any cause of action arising out of this Boundary Line Adjustment or recordation of same.

IN WITNESS WHEREOF, we have se	t our hands this day of May, 2016.
Enetai Beach LLC, by	Ben B. Cheney Foundation, Inc., by
~ · · · ·	
Brad Cheney Manager	Brad Cheney President
STATE OF WASHINGTON )	
County of Pierce ) ss.	

I certify that I know or have satisfactory evidence that **Brad Cheney** is the person who appeared before me, and said person acknowledged that he signed this instrument, on oath stated that he was authorized to execute the instrument and acknowledged it as the **Manager** of **Enetai Beach LLC**, a **Washington limited liability company**, to be the free and voluntary act for the uses and purposes mentioned in the instrument.

Dated this 5th day of May, 2016.

ANN

NOTARY

PUBLIC

Debra Cun Martin
(Name) Debra Ann Martin
NOTARY PUBLIC in and for the State of
Washington residing at: Araham
My Commission Expires: 1-15-17

#### **DECLARATION AND WAIVER OF CLAIMS (Con't)**

STATE OF WASHINGTON	)	
	)	SS.
County of Pierce	)	

I certify that I know or have satisfactory evidence that **Brad Cheney** is the person who appeared before me, and said person acknowledged that he signed this instrument, on oath stated that he was authorized to execute the instrument and acknowledged it as the **President** of **Ben B. Cheney Foundation**, **Inc.**, a **Washington non-profit corporation**, to be the free and voluntary act for the uses and purposes mentioned in the instrument.


Dated this 5th day of May, 2016.




Name) Debra Ann Martin
(Name) Debra Ann Martin
NOTARY PUBLIC in and for the State of
Washington residing at: Mraham


My Commission Expires: /-/5-/7

## ORIGINAL PARCELS



# **REVISED PARCELS**










#### Parcel Search

Show results in a table, not the map.

Contact GIS Disclaimer

Map Scale: 1: 4,800






Search Options Parcel No
Site Address
Mail Address

#### Parcel Search

Show results in a table, not the map.

Contact GIS Disclaimer

Map Scale: 1: 10,000



From: Blake Hoffer <black-ejhoffer@gmail.com>
Sent: Wednesday, October 25, 2023 11:03 AM
To: City Council <City.Council@ci.bremerton.wa.us>

**Cc:** Andrea Spencer < Andrea. Spencer@ci.bremerton.wa.us>; Garrett Jackson

<Garrett.Jackson@ci.bremerton.wa.us>; Greg Wheeler <Greg.Wheeler@ci.bremerton.wa.us>; Janelle
Hitch <Janelle.Hitch@ci.bremerton.wa.us>; Robert Endsley <Robert.Endsley@ci.bremerton.wa.us>;

Thomas Knuckey < Thomas. Knuckey@ci.bremerton.wa.us>; kwalters@kitsap.gov

**Subject:** Re: Public Comments - Fisher Plat Project (Blake Hoffer)

Resending to correct a unit conversion error I made when calculating depth of wastewater piping from my property to Hillside Drive below. Apologies for the error and multiple emails.

Blake Hoffer

On Wed, Oct 25, 2023 at 9:55 AM Blake Hoffer < <a href="mailto:blakejhoffer@gmail.com">blakejhoffer@gmail.com</a>> wrote: Good morning-

I have been reading through the Fisher Plat Sewer Analysis from Team4 and there appears to be some incorrect conclusions detailed in the report. Paragraph III.A. (Contributing Area) states the following:

"Per a request from the City of Bremerton Engineering Department (see Appendix B), the gravity portion of the proposed service area has been requested to also include the adjacent areas within TRT-2, TRT-3, and TRT-4 that will flow by gravity to the proposed project Pumping Station location."

My property is shown inside the Kitsap County UR - Gravity area to the west of the Fisher plat when referencing Figure 3 of this report. Due to the topography of this area, it is totally unrealistic for my property, or many others in surrounding areas, to flow by gravity to the proposed Pumping Station location. This area is down slope and sloping away from the Fisher plat. Assuming a standard downward slope for wastewater piping of 0.25"/foot, my gravity wastewater piping would be just short of 15 feet deep just to get it up to Hillside Drive. The piping would have to then continue deeper still until it could intersect with a lateral somewhere on the Fisher plat. Other properties in the area further downslope and away from the Fisher plat would have even more extreme difficulties installing gravity wastewater systems. This effort would place an enormous burden on my neighbors and me. A burden that is not represented well in the statement by the developers at the City Council meeting last week, "Surrounding properties would have the opportunity to hookup to City sewer." The Sewer Analysis is drawing erroneous conclusions about the surrounding areas and not exhibiting just how much of an impact this has on the community.

Blake Hoffer

From: Jeff Coughlin < Jeff.Coughlin@ci.bremerton.wa.us>

**Sent:** Wednesday, October 25, 2023 3:03 PM **To:** Anthony Augello <chipaugel77@gmail.com>

**Cc:** Greg Wheeler < Greg. Wheeler @ci.bremerton.wa.us>; Kylie Finnell

<Kylie.Finnell@ci.bremerton.wa.us>; Thomas Knuckey <Thomas.Knuckey@ci.bremerton.wa.us>; Andrea

Spencer < Andrea. Spencer@ci.bremerton.wa.us>; Garrett Jackson

<Garrett.Jackson@ci.bremerton.wa.us>; Janelle Hitch <Janelle.Hitch@ci.bremerton.wa.us>; Robert

Endsley <Robert.Endsley@ci.bremerton.wa.us>; kwalters@kitsap.gov; City Council

<City.Council@ci.bremerton.wa.us>

**Subject:** Re: Continued Concerns RE: Fisher Plat (Anthony Augello)

Hi Mr. Augello,

I wanted to provide the attached PDF that is a portion of the Council packet from the Oct. 18 public meeting (all publicly available via <a href="https://www.bremertonwa.gov/706/Agenda-Packet">https://www.bremertonwa.gov/706/Agenda-Packet</a>). It should contain all the information you are requesting regarding relevant laws and procedures regarding the city and the proposed sewer extension.

Regarding Urban Growth Areas (UGAs) and Annexation, this webpage has a wealth of information and shows a graphic of all of Bremerton's UGAs, including the East Bremerton UGA where the plat in question is located: <a href="https://www.bremertonwa.gov/170/Annexation">https://www.bremertonwa.gov/170/Annexation</a>

Should this area be developed, since it is in the County, the County would oversee all permitting, planning, environmental review, access, etc. The County Commissioner that represents the area in question, Commissioner Katie Walters, is CCed to provide you answers on that process and concerns.

Cheers, Jeff

\_\_



This e-mail and further communication may be subject to public disclosure, if requested under the Washington Public Records Act (RCW 42.56).



# DEPARTMENT OF PUBLIC WORKS, UTILITIES & ENGINEERING

# **M**EMORANDUM

To: City Council

From: Janelle Hitch, Managing Engineer – Development, of Public Works and Utilities

Date: 9/15/2023

Re: Fisher Plat Request for Utility Services outside the City of Bremerton City Limits

<u>Request:</u> The Applicant, John Fisher and Shawna Epp, have requested City wastewater utility services for a proposed 189-lot subdivision in the Enetai neighborhood. The Fisher Plat is proposed for tax parcels 072402-2-107-2007 & 072402-2-104-2000 overlooking Port Orchard Narrows (the water body) to the east and bounded by the following streets: Hillside Drive NE, NE 30<sup>th</sup> Street and NE Enetai Beach Road (see Exhibit 1 Site Map).

<u>City Council's Decision:</u> Pursuant to Bremerton Municipal Code (BMC) 15.03.040, "It is the general policy of the City of Bremerton that properties located outside the City limits annex into the City before wastewater utility services are provided to those properties. For the purpose of this section, "service" means extension of and/or service connections to City wastewater utilities to property located outside City limits." The City Council may, in its sole and absolute discretion, provide wastewater utility services to properties outside of the City limits if certain conditions are met. The relevant exception for the Council to allow wastewater utility services without annexation falls under BMC 15.03.040 (b) (1) "Annexation Not Feasible."

<u>Department of Community Development (DCD) Analysis of Annexation:</u> Pursuant to Bremerton Municipal Code (BMC) 15.30.040 when an owner of a property located outside the City limits requests extension of utility service, the City Council may provide wastewater utility services to those properties if annexation is not feasible. This portion of this document summarizes why annexation for tax parcels 072402-2-107-2007 & 072402-2-104-2000 (the subject parcels) is not considered feasible at this time.

Exhibit 2, attached, shows the location of the potential annexation request in Enetai. The figure shows the city limits of Bremerton and the Kitsap County jurisdiction.

Per state law and Kitsap Countywide Planning Policies, you may annex property if it is contiguous to City of Bremerton limits. As the subject properties are not contiguous to the City limits, the City could not annex this property alone. To make annexation possible, more properties would

need to be included into the annexation area to make this area contiguous to the City of Bremerton limits.

When reviewing a larger possible annexation area (identified as the Annexation Study Area in Exhibit 1), annexation analysis using the Petition Method of Annexation was performed. This commonly used annexation method requires the signatures of property owners representing 60% of the total assessed property value of the area to be in support of the proposed annexation. This proposed annexation area does not have the required 60% of the total assessed property value as illustrated here:

#### **Proposed Area includes:**

- ~350 acres; see the Annexation Exhibit for the proposed annexation area.
  - o 483 parcels;
  - Assessed property value of \$169,023,410
- 60% of the total property value needed to finalize the process = \$101,414,046

In order to make this annexation viable, the City needs to obtain annexation agreements or petition signatures with the property owners within this area which equates to about \$100 million in assessed property value.

Therefore, if the City received a Petition to Annex from the property owner, this request will not be successful as the City does not currently have the support of 60% of the total assessed property values for the properties proposed to be annexed. With the requester petitioning the City to annex, the City would have 7.2% of the total assessed property values in the area proposed to be annexed.

<u>Proposed Wastewater Service Extension:</u> In order for the City to provide wastewater service to the Fisher Plat, the developer will be required to extend the existing sewer service. Per the 2014 Wastewater Comprehensive Plan Update, the project area is within the Trenton Avenue Sewer Basin service area ("TRT-1"). The preliminary design of the extension that would service the Fisher Plat is in accordance with the Comprehensive Plan and sized to accommodate future development. The extension would include approximately 4,000 feet of 6-inch force main and a lift station. Capacity analysis of the existing system suggests that there is capacity in the system to handle the additional flow at full future build-out.

Fiscal impacts of not providing utility service are:

- Not receiving the system extension.
- Loss of revenue of approximately \$1.5 million in General Facility Charges; and
- Loss of approximately \$250,000 annually in usage charges.

<u>Summary:</u> As demonstrated in the DCD Annexation Analysis, a significant number of additional properties are needed to support annexation of this area. As such, Public Works staff consider annexation as currently infeasible. The City Council must decide in its sole and absolute discretion whether to provide wastewater service to this property in accordance with BMC 15.03.040 (b)(1) - Annexation Not Feasible.

Exhibit 1: Site Map






Exhibit 2 – Annexation Study

From: Gretchen Ritter-Lopatowski <info@threeleavesdesign.com>

Sent: Wednesday, October 25, 2023 1:18 PM

To: Kwalters@kitsap.gov; Janelle Hitch < Janelle.Hitch@ci.bremerton.wa.us>; City Council

<City.Council@ci.bremerton.wa.us>

**Subject:** Public Comment Regarding Fisher Plat Development

To the Bremerton City Council in regard to the proposal of allowing sewer access to the Fisher Plat in Enetai.

I am a resident of the Enetai Beach Community (on the private Enetai Beach Rd), and though this proposal of land development doesn't directly connect to my property, the Fisher forest connects to the forest on my land, and it connects to my community and will inevitably change the fabric of this peaceful community.

It's pretty clear that the popular vote is that the community overwhelmingly doesn't want this sewer connection to happen. These are quiet, peaceful cul-de-sacs, and the City could allow them to become pass-through streets for a mass development of homes.

Yes, the land is within the Urban Growth Area, but that area was established over 25 years ago, and a lot has changed in our climate awareness in 25 years. People appreciate green spaces now more than ever before. Not just for our personal health but for the health of our communities, wildlife, and, most importantly, our planet.

It seems the biggest argument for sewer expansion from the developers was because of the UGA borders. I have no evidence as to how or why the UGA borders were established back in 1998, but it seems pretty clear that it's just a blanket over most of East Bremerton. I'm fairly confident that none of the land typography or existing forests were taken into consideration when establishing the UGA. Just because the area was established in this zone doesn't mean that it should be developed that way especially when the voices of the residents who live in the area are begging you to reconsider it.

We all understand that this land will most likely get developed at some point in time, but it should be developed with consideration to the neighbors and landscape upon which it rests. I ask you please, in your review, to consider the following:

- If I recall correctly, a council member stated that how the land is developed isn't a concern of
  the City Council but instead for the County to determine. "We're a utility provider like power,
  water..." Yes, but currently, the Council has the ability to determine how this land will be
  developed by providing them with sewer. So it is, in fact, currently the Council's job to
  determine if this land will be developed to its max capacity or not.
- 2. By providing the Fisher Plat sewer access, you will be going against the wishes of over 90% of the residents in this area. The annexation survey that was sent received an overwhelming response that 90% of the residents had no interest in annexing to the city. However, Fisher's development could exceed the 60% of the property values in this area required to annex, effectively forcing us all to annex when development is finished. Please consider that 90+% of residents who requested not to annex and don't want access to the city sewer system. Those same residents will be forced to join the city sewer system if something ever happens to their septic. Consider those quiet, peaceful cul-de-sacs you have to trench through to allow this developer to develop the land to a capacity no one in the area welcomes.

3. Consider the critical zones on this area of land. Consider the water aquifers. Consider the thousands of animals that have called this land their home for generations. There are bald eagles and their nests, owls, ospreys, coyotes, deer, foxes, river otters, and potentially bears and cougars. Again, just because this area was zoned for urban growth doesn't mean that the planners took into account all of the wildlife that will have nowhere to go when their land is destroyed. They will be forced into the backyards of those around them, and with less food and shelter, many will die. I hear the coyotes almost every night in the ravine and forests, I wonder whose backyard they will go to find food when their home is destroyed.

If the Council doesn't want to be a part of how this land gets developed, then we ask you to vote no on approving sewer access to the Fisher Plat. You can then leave it up to the County, which one of you already said was their responsibility anyway. Don't provide sewer to them and then tell us that it's no longer your problem and we need to deal with the county for complaints. The Council has the power to dictate at what capacity this land will be developed. Please don't just look at the bottom dollar and extra income it could earn the city; look to the residents and hear our voices.

Gretchen Ritter-Lopatowski Owner. Graphic Designer. THREE LEAVES DESIGN (m) 619.325.9609 threeleavesdesign.com



# Published for November 1 Council Meeting

# **ITEM 7A – Public Comments**

#### Fisher Plat - Bremerton City Council on 11/1/2023

#### **Platting Process**

#### **Platting Process:**

- There are dozens and dozens (maybe up to one hundred) specific individual tasks that need to be performed before a new subdivision is ready for individual home construction.
- If approved, the entire process will take many, many years
  - o For example: the failed annexation and sewer capacity analysis have taken 1 ½ years
- The following summarizes the general platting process:

# Platting Process

#### 1. Project Development

- X Topographical Surveying
- ∠ Annexation to City of Bremerton
- ▼ Sanitary Sewer Capacity Analysis
- Utility Availability Letters
- Geotechnical Report

#### 2. Preliminary Subdivision

- State Environmental Policy Act (SEPA)
- Prelim Storm Report
- Prelim Plans
- □ Traffic Concurrency
- Approval by County Hearing Examiner

#### 3. Site Development Activity Permit

- ☐ Final Storm Report
- Final Construction Plans
- Approval by County Administrative Decision

#### 4. Subdivision Construction & Final Plat

- Construction of Roads, Lots, & Utilities
- ☐ Final acceptance & approval of final plat

#### 5. Building Permits

Construction of Individual Homes



**From:** Blake Hoffer <br/> <br/> **Sent:** Wednesday, October 25, 2023 8:19 PM

To: City Council < City.Council@ci.bremerton.wa.us>

**Cc:** Andrea Spencer <Andrea.Spencer@ci.bremerton.wa.us>; Garrett Jackson

<Garrett.Jackson@ci.bremerton.wa.us>; Greg Wheeler <Greg.Wheeler@ci.bremerton.wa.us>; Janelle
Hitch <Janelle.Hitch@ci.bremerton.wa.us>; Robert Endsley <Robert.Endsley@ci.bremerton.wa.us>;

Thomas Knuckey <Thomas.Knuckey@ci.bremerton.wa.us>; kwalters@kitsap.gov

**Subject:** Re: Public Comments - Fisher Plat Project (Blake Hoffer)

#### Good evening-

There was a misstatement at the study session tonight regarding the proposed density of the subdivision. It was stated during the meeting that the developer is proposing the lowest density allowed to them under current zoning (five houses per acre). Per the Sanitary Sewer Feasibility Report, Table 1 shows the proposed plat as 27.8 acres making the proposed density by the developer 7 houses per acre.

Blake Hoffer

From: Sarah Palama-Hoffer <sarahpalama@gmail.com>

Sent: Thursday, October 26, 2023 6:03 AM

**To:** City Council <City.Council@ci.bremerton.wa.us>; Janelle Hitch <Janelle.Hitch@ci.bremerton.wa.us>;

Kitsapcommissioners@kitsap.gov; Ned Lever < Ned.Lever@ci.bremerton.wa.us>

Subject: Fisher sewer extension

#### Hello and good morning,

I was unable to attend the study session but watched the playback early this morning and have a few comments I would like to make. The playback started midway through the discussion on the sewer extension so I plan to discuss with my husband the meeting at length. I am assuming a vote will be made next Wednesday so I wanted to submit my thoughts beforehand so the council was able to have time to perhaps get a better sense of why a majority, if not all of us in the Enetai community are opposed to a city sewer extension at this time.

Regarding the actual sewer design, I have had countless questions for Janelle go unanswered regarding by concerns for this design. I assume this is because the engineering team has said this is only a preliminary design and they, meaning city engineers are unable to answer my questions. You can understand how frustrating that is since city council is set to approve a sewer extension on essentially hopes and dreams. In hopes this will help develop the urban growth area while also simultaneously crushing our dreams when we are FORCED to tap into city sewer. Financially this would rob many of us. This subdivision would be uphill from almost every home that will be required to tap into city sewer in the event of septic failure. We would somehow have to get into the extension by pumping our sewer( by means of a mini pump) up hill to even get CLOSE to the extension to then make it into a gravity holding tank to then be carried down the force main 4000ft to the closest city sewer. This would be even more complicated for all our other neighbors on hillside as they are further downhill than us. Is this really the best way to get city sewer to the urban growth area? The initial design may be relatively sound for the subdivision but certainly is not technically sound for anyone that will need to tap into the system. Financially this would be a nightmare for a majority of us in the community and I am assuming a nightmare for the city to maintain. Are we just overlooking how this property is not contiguous to city limits? Most of the other properties that have outside utility agreements are much closer to a city sewer and not pumping 189 PLUS homes through 4000ft of piping to the closest city sewer.

Is there a financial impact on the city now? No, and we heard that a lot tonight. "It will make the city money in user fees. He will be paying us and maintenance is paid by the developer". I think we can acknowledge the builder will be paying in full now but are we certain the city will not be paying for maintenance at some point? This

will be fully on the city to maintain once it's passed over to city worker hands and historically, user fees almost never cover the entirety of maintenance fees. So where can that extra money come from? Likely the raising of city rate payers fees. This very much feels like a "shiny new penny" situation. The city sees a shiny new penny in this subdivisions. A way to get city sewer to the urban growth area without annexation. You gave the builder two options in 2021 when annexation failed. The two alternatives were what the city felt needed to be done in order for city sewer to make it to the UGA. The developer used neither alternative and hasn't looked into other alternatives. Now an exception is being made for him circumventing annexation and he will build this extension to the specifics that will benefit HIM and HIS subdivision, NOT the urban growth area as an entirety. So the homes that may not be required to tap in because they are far enough from the subdivision, the city will somehow need to figure out how to tie that portion of city sewer into the already existing uphill extension, further complicating future extensions into the urban growth area.

We can all acknowledge that not allowing a development is unlikely. No development all together would be beneficial for the environment, wildlife, and the sheer historical value of this property but private property is private property and even though this property has gone over 100 years undeveloped we are now facing the destruction of untouched old growth. That being said, a simple look at this plat and it is clear that it should had been designated urban restricted when the surrounding areas were rezoned urban restricted 7 years ago. During that rezoning effort in 2016, surrounding areas, OUR TWO PROPERTIES INCLUDED were rezoned to urban restricted. WE WERE NEVER NOTIFIED OF THIS CHANGE. One of our parcels is an empty lot and is in much better condition that the entire fisher plat and yet the zoning was changed to urban restricted without our knowledge. How was the previous plat owner able to appeal this new designation? Why were we not informed and they somehow, in the veil of night, were able to KEEP this designation? I've been asking myself this a lot lately as we just found out 3 weeks ago after looking at archived maps that we were re-zoned UR from UL. A breakdown of the document shows the previous owner said there were no characteristics changes to their plat. They did not live on or near this property. They even went as far as saying rural and urban are two different areas and the new designation was not appropriate because it only applied to rural areas. So because of this appeal and a small boundary line change, a part of their 66 acres was able to retain its urban low density while the other portion was rezoned to urban restricted. A year later, it was purchased by the fishers. Again, I understand this is not something the city deals with because it's a county issue but we heard a lot from Ned about how we should follow the designation of the county but it's unfair NOT to point out that the county TRIED to rezone to urban restricted and for some unknown reason, did not require this parcel to follow that redesignation.

I really urge any of you that have not been out to this parcel to come out, look at the surrounding areas and tell me if you think 189 homes on 27.8 acres is appropriate. Drive enetai, rozewood and hillside drive NE. My husband and I would be happy to show you around our two parcels on hillside Dr this at were rezoned to urban restricted. It's a stark contrast when you can see the plat and our property side by side. An approval of city sewer extension is agreeing that 189 homes is appropriate amount for this area.

A lot of different parcel size numbers were being thrown around but 27.8 is the number listed in table 1 of the sewer analysis so based on that number that's around 7 houses per acre.

We really do love this city and community and while we don't have millions of dollars to throw at a subdivision or fancy engineering firms we whole heartedly just want what is best for our children and our neighbors. A subdivision of this magnitude would be a devastation to this neighborhood.

Thank you for your time and please do not hesitate to reach out. We would be happy to show you around.

Sincerely, Sarah Hoffer From: Ned Lever < Ned.Lever@ci.bremerton.wa.us>

Sent: Tuesday, October 31, 2023 7:41 AM

To: City Council < City. Council@ci.bremerton.wa.us>

**Cc:** Greg Wheeler < Greg. Wheeler@ci.bremerton.wa.us>; Thomas Knuckey < Thomas.Knuckey@ci.bremerton.wa.us>; janelle.hitch@earthlink.net

**Subject:** FW: Fisher Plat Sewer Extension

City Council, I have reached out to get a perspective from the Kitsap Public Health District (KPHD). John Kiess is the Environmental Health Director for KPHD and he offered the following response. Please see below.

Please add this to the public comment section of the agenda packet.

Thank you,

Ned Lever, P.E.
City Engineer
City of Bremerton
ned.lever@ci.bremerton.wa.us

From: John Kiess < John. Kiess@kitsappublichealth.org >

Sent: Monday, October 30, 2023 3:53 PM

To: Ned Lever < Ned.Lever@ci.bremerton.wa.us > Cc: Janelle Hitch < Janelle.Hitch@ci.bremerton.wa.us >

Subject: RE: Fisher Plat Sewer Extension

Hello Ned, thank you for reaching out to the Health District. I will try and provide as much information about applicable wastewater regulatory requirements and both the historic and current work the Health District is involved with in the Enetai area.

Regarding wastewater disposal requirements, the Health District reviews both land subdivision and building permit applications for appropriate wastewater disposal that meets the requirements of either the applicable development code and/or the <a href="Kitsap County Board of Health Ordinance 2008A-01 Onsite">Kitsap County Board of Health Ordinance 2008A-01 Onsite</a> <a href="Sewage Systems">Sewage Systems and General Sewage Sanitation Regulations</a> (Regulations). To date, there have been no submittals made to our office for review of the proposed wastewater disposal for the Fisher plat.

Section 6.H. of the Regulations addresses sewer connection requirements at the time a septic is determined to be failing. Generally speaking, property owners are required to connect to sewer *only* when a failure is determined to be occurring, they cannot install a conforming replacement system, the sewer system has capacity, and sewer is located within 200 feet of the property. Municipalities can adopt other code requirements if they deem it appropriate.

As you mentioned, the Health District was involved with sewer extension discussions with this community in the past. In both 2005 and 2015, the Health District solicited feedback from the community on the idea of a Utility Limited Improvement District (ULID) to extend sewers into the broader Enetai area to address water quality concerns in Enetai Creek and the number of failed/failing

septic systems the Health District had found during its many years of pollution investigation work. During this timeframe, Enetai Creek failed to meet water quality standards and there were multiple septic systems that required correction. The community did not express an interest in the LID and the Health District worked with many property owners over the years to address failures and replace septic systems in the area. This work has been very successful, as Enetai Creek now meets water quality standards, and has only failed Part 2 of the standard one time since 2015.

That being said, the larger Enetai area could benefit from sewer expansion in the future as there are many properties with older septic systems (average age close to 40 years), a large percentage of small lots, and some areas with more challenging soils due to soil type or depth. I know the City's comprehensive wastewater plan addresses this expansion and it seems logical that the proposed Fisher plat extension may address part of this future utility development.

Please let me know if you have additional questions, thanks.

#### John Kiess, RS

Environmental Health Director 360-728-2290 office | 360-620-0538 cell | 360-728-2235 main john.kiess@kitsappublichealth.org | website | social media



From: Ned Lever < Ned.Lever@ci.bremerton.wa.us>

**Sent:** Friday, October 27, 2023 10:38 AM

**To:** Grant Holdcroft < <u>Grant.Holdcroft@kitsappublichealth.org</u>>; John Kiess

<John.Kiess@kitsappublichealth.org>

Cc: Janelle Hitch < Janelle. Hitch@ci.bremerton.wa.us >

Subject: Fisher Plat Sewer Extension

The City has received a request for sewer service in the Enetai area east of Trenton Avenue and south of Sylvan Way. The property is located within the East Bremerton UGA assigned to Bremerton and is located within our sewer service area. Per the Bremerton Municipal Code properties located outside of the City limits must annex prior to being provided with sewer service. I have provided the code language below. The City Council is currently considering the request for an exception based on annexation being infeasible. The developer petitioned the neighborhood unsuccessfully and the City does not have enough properties with Outside Utilities Agreements to move annexation forward. I have also attached the staff presentation to council and the annexation memo for context.

#### 15.03.040 SERVICE BEYOND CITY LIMITS.

(a) General Policy. It is the general policy of the City of Bremerton that properties located outside the City limits annex into the City before wastewater utility services are provided to those properties. For the purpose of this section, "service" means extensions of and/or service connections to City

wastewater utilities to property located outside City limits. "Extension" means to modify, expand, or extend the existing City wastewater infrastructure such as sewer mains and related appurtenances. This policy does not apply to water utilities. Exceptions to this policy are set forth in subsection (b) of this section.

- (b) Exceptions. In cases where an owner of property located outside the City limits requests extension of utility service, the City Council may, in its sole and absolute discretion, provide wastewater utility services to those properties if the property owner executes an outside utility agreement pursuant to the provisions set forth in subsection (d) of this section and:
  - (1) Annexation Not Feasible. In cases where the City Council determines that annexation of a property located within the City's urban growth area is not currently feasible; or
  - (2) Failed Systems. In cases where an existing septic system serving property has failed, and:
    - (i) The Health District local health official certifies that an existing septic system has failed and is physically incapable of being repaired or replaced in a manner meeting applicable health standards; and
    - (ii) Connection is shown to be necessary to protect basic public health and safety and the environment; and
    - (iii) For property located outside an urban growth area, the utility services provided by the connection are financially sustainable at rural densities and do not permit urban development pursuant to RCW 36.70A.110(4); or
  - (3) Other Circumstances. In any other circumstances where the City Council determines, at its sole and absolute discretion, that it is necessary or appropriate to allow the provision of wastewater utility service.

There is a significant amount of public interest in this issue as the neighbors are not in favor of development of the property at the current zoning density. The City Council will be deciding whether to approve or disapprove this service from the City next Wednesday.

I think it would be helpful for Council to have the KPHD perspective regarding a sewer extension in this area as onsite septic systems have been identified as an alternative to sewer service. I know we have been approached by KPHD in the past to investigate the viability of a sewer extension to the Enetai neighborhood and other unsewered UGA areas. Would you be willing to provide some thoughts on this issue for the council to include in their consideration? The council is working very hard to consider all points of view.

If you can respond to this email prior to next Wednesday I will be sure to include it in the City Council packet for their consideration.

Thanks.

Ned Lever, P.E.
City Engineer
City of Bremerton
ned.lever@ci.bremerton.wa.us

From: Terry Bryant < <a href="mailto:tbryants45@yahoo.com">tbryants45@yahoo.com</a>>
Sent: Tuesday, October 31, 2023 9:16 PM

To: City Council < City. Council@ci.bremerton.wa.us>

**Subject:** Fisher Plat off East 30th St

I live off of East 30th St. and attended the meeting on 25 Oct. First, I want to clarify, that I am not antiland development when it is done properly within the preview of city, county, state, and federal guidelines. I also understand, as it was made clear at this meeting, that the plan for development is in the very early stages with much to do before moving forward. This said, there are some issues that will have to be mitigated and clarified prior to beginning development of this plat and these are listed below:

- 1. Roadways in and out of this property: can they handle and support both the equipment and usage necessary for this development and future use?
- 2. What about the neighborhoods adjacent to this property regarding the dust and debris stirred-up during development? The prevailing winds come from the Southwest.
- 3. How many Doug Fir and Hemlock trees will be cut down and the impact of their removal upon the existing neighborhoods and wildlife habitat?
- 4.Can North Perry Water support this development?
- 5. How much of both the East 30th and Trenton Ave. roadway will have to be torn/dug up to provide water, power, and sewage for this development?
- 6. Will this development use septic or sewage? If septic, the perk tests must eliminate any chance of eventual seepage into Puget Sound.
- 7. There is a variety of wildlife that live in this forested area, which involve both State Fish and Game and Federally protected wildlife. Examples: Bald Eagle,

Blue Herons, Red Hawks, Blacktail Deer, Ringneck Pheasants, and Barn Owls (which are Federally protected under the Migratory Bird Treaty Act) as an example.

8. On the Southern end of this property, are there Wet Land issues?

These are just a few concerns that should be noted and properly mitigated and explained prior to beginning development of this Plat. I, like many others have lived in this neighborhood for many years (forty-three to be exact) and my wife and I, like others, don't want many of the reasons why we purchased property here and raised our children here to be radically changed or possibly eliminated.

Sincerely,

**Terry Bryant** 

**From:** <u>kathie.lustig@icloud.com</u> < <u>kathie.lustig@icloud.com</u>>

**Sent:** Wednesday, November 1, 2023 1:20 PM **To:** City Council < <u>City.Council@ci.bremerton.wa.us</u>>

Subject: Sewer Extension - Enetai Resolution 3367 Public Comments 11/1

Attachments available until Dec 1, 2023

Dear Bremerton City Council,

I sincerely hope you all have taken the time to go out to the Enetai parcels and surrounding areas. You will then see for yourself why the entire community is up and arms about the inappropriately placed subdivision at such high density on these 2 parcels. To make this decision in a vacuum with blinders on does not serve the community. Attached you will find the following files that follows a general timeline.

- 1. 2016 Zoning Map re: Comprehensive Plan published March 8, 2016.
- 2. Cheney Letter dated May 6, 2016 to Planning Supervisor (Cheney PC Hearing-May 10 2016)
- 3. Planning Commission minutes (Minutes 5-1–206)
- 4. Zoning Map (Commissioner District 3) Amended June 30, 2016.
- 5. Illahee Watershed Aquifer Protection Plan (final)
- 6. Illahee Community

Plan https://www.kitsapgov.com/dcd/PEP%20Documents/Illahee%20Community%20Plan.pdf

The Fisher parcels abut the "Illahee Community Plan" which includes a wildlife corridor along the water. See Figure 4.7 (page 4-18) that shows the Illahee Community Washington Department of Fish & Wildlife Habitat Evaluation. On page 4-16 outlines that Illahee including the former Cheney Estate south of Illahee has the highest habitat rating. "This is largest and highest habitat rating in the Central Kitsap and East Bremerton area, and shows the connectivity to another high habitat area, the Cheney Estate area south of the Illahee community."

In about **June 2014**, as part of the Kitsap County 2016 Comprehensive Plan, a request for land use classification was made. "All requests will be reviewed holistically by the Board of County Commissioners and evaluated on their consistency with the final Kitsap County Comprehensive Plan goals and policies. Those requests that move forward will be included in the preliminary alternatives in 2023 for Environmental Review." A request was put in for an area-wide rezoning that included the former Cheney estate and the western portions of Rozewood Estates, including but not limited to the entire Enetai Beach community going south into Manette. In 2015 leading up to adoption of the Comp Plan, considerable input is made, compiled and prepared for final adoption.

On **March 8, 2016**, A zoning map was published that shows the areas being rezoned (lower right corner). The now Fisher Proposed Plat was a part of the area-wide rezoning from Urban Low-Residential to Urban Restricted. **A several year process was followed and ALL of the (Cheney Estate) Fisher parcels were rezoned <b>RESTRICTED**.

Just weeks before the 2016 Comprehensive Plan was set to be adopted, Ben Cheney (Cheney Foundation) submitted a letter to County DCD with an attachment showing lot line adjustments and was essentially an offer of compromise to allow that (2) of the parcels to remain Urban Low.

The matter was heard before the Planning Commissioners on May 10, 2016 (see minutes). I am in the process of obtaining though a Public records request the recording of the hearing, written decision and whether there was any additional supporting documentation used as a basis to support a change beyond this letter. I would have hoped the planning commissioners considered all the reason why this area-wide rezoning was to be implemented in the first place. The public was never notified about the decision to reverse the decision to rezone these two parcels back to Urban Low.

This last minute change, out of the public eye is suspicious to say the least. In fact, all the property owners whose parcels were rezoned to Restricted apparently were only notified by a possible posting in the local newspaper? The county claims they met notification guidelines pursuant to state law. Residents of the eastern boundary of Rozewood Estates are only now finding out (7) years later their properties were rezoned. What's wrong with this picture? Does this feel right to you? The circumstances leading up to this point (sewer extension request) justifies the community uproar because it holds an improper zoning designation. We all know this parcel is NOT suitable for a subdivision of the proposed density. Just days ago, while walking with a wildlife biologist, we heard the calls of bald eagles that nest there. Can you really justify voting to allow destruction of this wildlife habitat? You are a cog in the wheel and a YES vote to allow this will open the door to this destruction.

<u>Illahee Aquifer protection plan</u> (see attached) developed by Parametrix Consulting Engineers for Illahee contains an extensive evaluation of the Manette Peninsula. The report, in part includes the Fisher parcel. Main points within the report recommend:

#### A.2.1. Limit future groundwater withdrawal from areas within and adjacent to the Illahee Creek watershed

#### A.2.4 Require or encourage low-impact development to help maintain or improve groundwater recharge rates and base flow conditions

#### A.2.7 Support the development of a groundwater model for the Manette Peninsula

Regional groundwater models provide useful tools for water resources management. No model has been developed for simulating flow conditions and impacts on the Manette Peninsula. A groundwater model similar to what has been developed for the western portions of Kitsap County by the U.S. Geological Survey (van Heeswijk and Smith, 2002) is needed to help manage groundwater resources on the Manette Peninsula

#### **B.1.3** Amount of groundwater extraction on the Manette Peninsula

AGI (1997) estimated that groundwater withdrawal on the Manette Peninsula in 1997 was approximately 6,000 to 7,000 acre-feet/year. They estimated that approximately one-half of this amount (3,000 to 4,000 acre-feet/year) was withdrawn from wells completed in the deeper aquifers and that the remaining one-half was withdrawn from wells completed in the more shallow surficial and upland aquifers (AGI, 1997a, p. 8.3). Based on a comparison between groundwater recharge and 1997

groundwater withdrawal, AGI concluded that 3,000 to 4,000 acre-feet/year was discharging to Puget Sound or deeper aquifers (AGI, 1997, p. 5.3).

Ecology issued Reports of Examination (ROE's) in 2001 that allow NPAWD Well 14 to be an additional point of withdrawal for the certificated rights associated with NPAWD's Gilberton and Center Street wells. The 2001 Ecology decisions on Well 14 were based in part on an assumed available groundwater yield for the Manette Peninsula in 2001 of 4,000 acre-feet/year (Ecology, 2001, ROE for G1-23075C, page 8). According to Ecology, this estimate of available groundwater yield was based on the 1997 AGI report.

The water balance produced through the WRIA 15 watershed planning process (Golder, 2005) suggests that the groundwater system on the Manette Peninsula is <u>likely over-allocated</u>. For example, NPAWD claims water rights that add to over 4,000 acre-feet per year (Ecology, 2008, ROE for Certificate 2865, Table 3, page 8). These rights alone exceed the estimated deep groundwater recharge rate of 3,100 acre-feet per year developed by Golder (2005). In addition, the City of Bremerton holds water rights certificates authorizing the extraction of 1,888 acre-feet per year from their Wells 13 and 14 on the Manette Peninsula (City of Bremerton, 2006).

Observed aquifer water level declines in the aquifer tapped by NPAWD's Perry Avenue and Pickering Street wells also suggest that portions of the groundwater system may be overallocated.

#### **SEPTIC SEWER ANALYSIS**

I think other residents will be commenting on more technical issues related to septic vs sewer. Sewer in this area isn't necessarily better. Septics allow for recharge of groundwater. Sewer does not and gets discharged into the puget sound albeit it is treated. According to KPHD, there hasn't been any septic failures in this area for many years due to KPHD efforts and improvement of water quality in Enetai Creek has significantly improved. I do not believe that this gravity sewer design would meet the long-term needs of the Rozewood Estates subdivision if residents are forced to hook up. For instance, with the sewer main going up Helm, myself and adjacent neighbors on Rozewood Drive would be required to hook via a lateral connection. It is downhill from the main. How is that supposed to go back up to the main in a gravity system? It would require another pump station located at the bottom of Rozewood directly adjacent to Enetai Creek at my neighbors house. Is this really feasible? Who would be paying for that pump station in the future? Long-term implications need to be considered and studies done before approving TEAM4 design.

Approving this sewer extension request is premature. The community which is highly impacted by this, has had very short notice to respond. We need more time to gather information. I sincerely hope the City Council will give us that time and put this request on PAUSE allowing for everyone, including the City Council to perform due diligence on this request.

It may be time to consider Parametrix recommendation that a Groundwater Model be developed
for the Manette Peninsula? An Illahee- Enetai Community Plan? I am in ongoing discussions
with the Illahee community to develop a collaborative effort to work towards that goal.

Sincerely

Kathie Lustig

# Published for November 1 Council Meeting

<u>Item 3 – Mayor's Report</u>



# MAYOR'S REPORT November 1, 2023 BREMERTON WASHINGTON



#### YOU'RE INVITED!

#### West Kitsap Way Planning Study



The City of Bremerton invites the community to an online open house and virtual presentation to learn about the preferred alternative for the West Kitsap Way Planning Study.

This study examined the existing and future conditions of the corridor and has developed the preferred alternative for Kitsap Way between SR 3 and Chico Way NW for all modes of transportation.



#### **Online Open House**

WestKitsapWayStudy.infocommunity.org

November 7-22, 2023

Visit any time and provide your written feedback.



#### **Virtual Presentation**

Thursday, November 9, 2023

6-7 p.m.

Log on and learn about the final phase of the study!

Registering is easy. Sign up at:

bit.ly/west-kitsap-way-project

FOR PROJECT INFORMATION, PLEASE VISIT:

WestKitsapWayStudy.infocommunity.org

#### **Public Works Facebook Page**





## Public Works & Utilities new Facebook is Live! www.facebook.com/bremertonpublicworks

#### Goals:

- Communicate proactively issues that have historically generated questions, including water flushing, snowplows, etc.
- Highlight issues of general interest to the public
- Highlight positions and programs
   traditionally less visible from the public,
   such as stormwater, Customer
   Response communication, safety
   programs, etc.





#### Washington & 11th Street Update

#### **Construction Status and Anticipated Schedule**

- Initial Lower Washington Ave reconstruction substantially completed in October
  - New sidewalk, storm drainage improvements, added local parking, and street paving
- Temporary construction suspension estimated to occur through late January 2024 due to weather and delivery timelines
- Full closure and detour of 11th St and Washington Ave (Pacific Ave Manette Bridge)
  to occur in February 2024 for approximately 4 months to expedite remaining
  construction
  - Local access to be provided No impacts to Manette Bridge traffic
  - Further information will be communicated by Public Works prior to remaining construction
  - Monthly construction reports are available on the project website



#### **Washington & 11th Street Update**

**Lower Washington Avenue Improvements** 





# THE SALMON ARE COMMINICATION November 4, 10 am - 2 pm SALMON TOURS 2023

Check out this year's Kitsap Salmon tours on **November 4, 2023** from **10-2pm**. Visit various stream sites across Kitsap County, including City of Bremerton's Jarstad Park! Explore all things salmon with local environmental organizations, trained docents and more. Event being held rain or shine!

More information and list of sites are available on kitsapsalmontours.com.



#### **Creative Art District**



The Washington Arts Commission just notified the City of Bremerton they have approved our Creative District Certification!

We will be providing more information in a future meeting. Thank you to all involved in making this certification possible!



\*A Certified Creative District is a geographically defined area of cultural and economic activity recognized by the State of Washington as a place for people to gather and enjoy their community's arts, culture, and creativity.

# Published for November 1 Council Meeting

<u>Item 5 – Public Recognition</u>

**From:** Travis Merrigan <br/> <br/> bikebremerton@gmail.com>

Sent: Thursday, October 26, 2023 12:26 PM

To: City Council <City.Council@ci.bremerton.wa.us>

**Cc:** Greg Wheeler <Greg.Wheeler@ci.bremerton.wa.us>; Thomas Knuckey <Thomas.Knuckey@ci.bremerton.wa.us>; David.nelson@kitsapsun.com **Subject:** Request: include article in Nov 1 City Council Meeting documents

Council Meeting documents. The article which I wrote is also available here: <a href="https://www.theurbanist.org/2023/10/26/the-17-year-odyssey-for-bremertons-6th-street-bike-lane/">https://www.theurbanist.org/2023/10/26/the-17-year-odyssey-for-bremertons-6th-street-bike-lane/</a>

Thank you,

Travis Merrigan



https://www.theurbanist.org/2023/10/26/the-17-year-odyssey-for-bremertons-6th-street-bike-lane/

## The 17-Year Odyssey for Bremerton's 6th Street Bike Lane

By <u>Travis Merrigan</u> October 26, 2023



A young cyclist rides a narrow sidewalk on Bremerton's 6th Street. (Travis Merrigan)

#### Public Works continues to delay longpromised safety upgrades even as a repaving project presents an opportunity to redesign the dangerous street.

Bremerton has planned to convert 6th Street from a dangerous four-lane street into a three-lane street with a bike lane, commonly known as a 'road diet.' The road diet was explicitly and repeatedly recommended in numerous official City of Bremerton studies or reports dating back to 2007. In 2024, 6th Street will undergo the third and final phase of the \$3.7 million resurfacing project — constituting a low-cost chance to make the improvement. So why is the Wheeler administration planning to complete a 6th Street repaving project next year without including the road diet and bike lane?



The first known photograph (approx. 1910) of the boardwalk that became 6th Street. One mile separated the cities of Bremerton and Charleston. The two cities merged in 1927. (Kitsap History Museum)

#### 6th Street: The Lowest Hanging Fruit

A bike lane on 6th Street has been studied extensively, and every single study – 10

in a row — have explicitly recommended a road diet on 6th. It's not hard to see why. A 2020 study noted that 6th Street has "crash rates which are approximately 2.5 times the Kitsap County average." (p. 38). A 2020 study predicted the road diet would result in a "29% reduction in intersection crashes."

6th Street's short 1.4-mile length runs near five schools, a park, Bremerton's largest homeless shelter, and dozens of homes and businesses. The 6th Street road diet has ample support, including from both Downtown and Charleston Business Associations, which are connected by 6th Street, and virtually nobody outside of the Mayor's office opposes the road diet, at least not publicly.

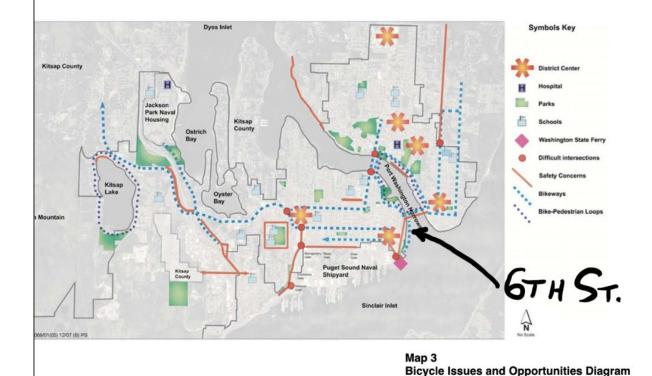
And yet, the City plans to complete the \$3.6 million repaving project and not paint the bike lanes. Baffled? Let's learn more.

#### The Most Studied Bike Lane in Bremerton

As mentioned, the 6th Street road diet has been supported by no fewer than 10 official City of Bremerton documents since 2007. Bremerton City Council voted in favor of documents supporting a 6th Street road diet by a combined tally of 31-4 and signed by three different Bremerton mayors.

#### Here's a list:

• 6th Street was first formalized in the 2007 Non-Motorized Transportation Plan (NMTP), an addition to the 2004 Comprehensive Plan. "In Bremerton, several streets appear to have more width than is currently needed for vehicles and this excess capacity could be stripped for non-motorized uses. 6th Street in West Bremerton currently provides four vehicle travel lanes, yet traffic volumes are relatively low compared with nearby parallel routes such as 11th Street and SR 304/Burwell Street."



The first ever Bremerton map showing a future bike lane on 6th Street was in the 2007 Non-Motorized Transportation Plan. (City of Bremerton)

- <u>2007 Downtown Sub Area Plan</u>, which passed unanimously, designated 6th Street as a 'Multimodal Street' and argued, "Sharrows or dedicated bike lanes should be added to all multimodal streets." (p. 5-72).
- <u>2012 Complete Streets Ordinance</u> (BMC 11.10) stated, "Public Works and Utilities Department will plan for, design, and construct all new transportation improvement projects to provide appropriate accommodation for pedestrians, bicyclists, transit riders, and persons of all abilities..."
- 2016 Comprehensive Plan 6th Street designated as a 'Minor Arterial.' "These corridors could be the focus of targeted bicycle and pedestrian improvements." It stated, "Bremerton's walking and bicycling results indicate that many streets near Downtown Bremerton are especially attractive for walking and biking uses. Vital streets that serve as a link to a variety of uses and destinations scored highly, including...6th Street."
- Bremerton's Complete Street Ordinance (BMC 10.11) passed in 2012, updated in 2017, combined votes 12-2, signed by Mayors Lent & Wheeler.
   "The complete streets program shall apply to all phases of City transportation capital projects [including]...new transportation projects, reconstruction projects, and retrofit projects..." More on this later.
- 2018 Bremerton Complete Streets Map 6th Street is labeled an official 'Complete Street,' thus requiring 6th Street bike facility to be 'Completed' during any City reconstruction or repaving project, (BMC 11.10). Thus, not building the 6th Street road diet during the current repaving violates BMC 11.10.

• <u>2020 Bremerton Strategic Road Safety Plan</u> – "6th Street Countermeasure: Rechannelization ... 29% reduction in intersection crashes."

#### 6th St Countermeasure: Rechannelization



Project Description

A rechannelization typically includes reducing the number of general purpose travel lanes to improve safety for

all road users.



Cost Estimate 10 \$600,000 (assuming pavement overlay required)



Benefit / Cost Ratio 18.98



<u>Time Frame</u> Long-term



**Crash Reduction** 

29%

Reduction in intersection crashes.

**History:** 189 crashes observed from 2014-2018 (37.8 crashes per year).

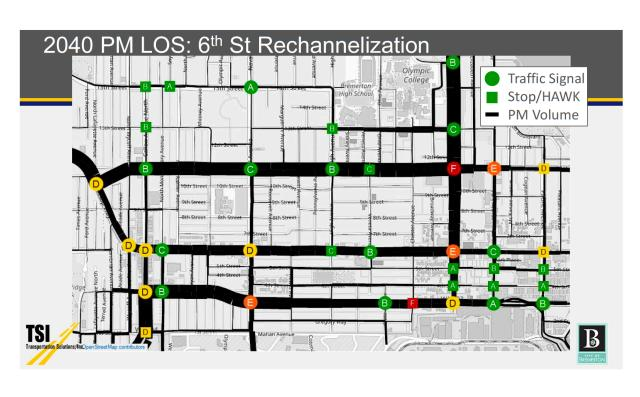
Expected Benefit: 10.9 fewer

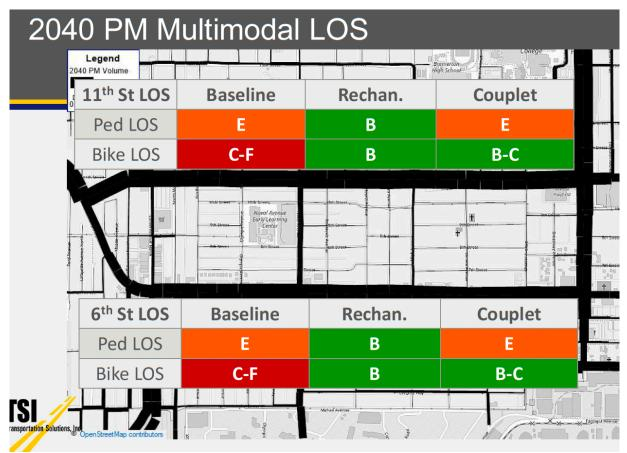
crashes per year

• <u>2020 6th Street Road Diet Traffic Engineering Maps</u> – Created for the City of Bremerton by PH Consulting, completed as part of a grant application.

• 2020 6th/11th Corridor Feasibility Study – This \$100,000, 250-page '6th/ 11th 2020 Corridor Study' analyzed pre-pandemic traffic flows at every major intersection in Central Bremerton's 6th Street. The study concluded: "A road diet is typically the preferred tactic for minor and collector arterials, while access management is typically the preferred tactic for principal arterials. Following this logic, 6th Street is a logical candidate for a road diet." (p. 42) As shown below, the study found Projected Car Level of Service comparing 'Baseline' (stays four lanes for cars) and 'Rechannelization' (4-to-3 road diet). 'A' is no backups, 'F' is bad traffic. The 6th Street road diet has hardly any effect at all on cars. Bikes and Pedestrian Level of Service improves dramatically with the rechannelization.



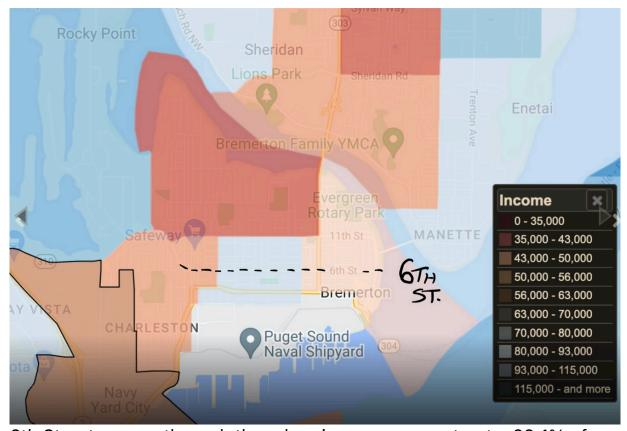




• <u>2023 Joint Compatibility Transportation Plan</u> – "Build Active Transportation projects downtown and near NBK that will support/drive mode shift." First project recommendation: 6th Street Road Diet. JCTP Chair: Mayor Wheeler.

# The Wheeler Administration Violates the Complete Streets Ordinance for 6th Street

For 17 years, Bremerton City Council has been crystal clear about the ideal future state of 6th Street. By passing the Complete Streets ordinance (BMC 11.10), Council sought to require improved bike infrastructure on certain streets, especially, "High need area/community of need," defined as "(1) Any census tract in which the median household income is less than 80% of the statewide median (2) An area that has a high number of pedestrian and/or bicycle collisions." (BMC 11.10.020.c.1-2).



6th Street passes through three low-income census tracts. 69.1% of Bremerton Public School students are low income. OSPI (Image: www.justicemap.org)

There's no question that 6th Street fits the ordinance's definitions. The three census blocks that 6th Street passes through have a <u>median income of 67% of State</u> average and the City's <u>2020 Corridor Study</u> noted "[c]rash rates for 6th Street... are approximately 2.5 times the countywide average" (p. 8). Furthermore, 6th Street is clearly delineated on the <u>City's Complete Streets Map</u>.

Thus, the Wheeler administration has no plausible claim that 6th Street is exempt from the requirement that, "The complete streets program shall apply to all phases of City transportation capital projects... from the start of planning and design work through construction." And yet, when Phase I (\$1.1 million total, \$444,000 City match) and Phase II (\$1.6 million) of the 6th Street repaving project went to bid in 2020 and 2022, neither included multimodal improvements.

However, the <u>Phase III grant application</u> seemed set to include bike lanes. The application included <u>detailed engineering drawings</u> of where bike lanes would be painted, and included this phrase (p. 3) "An increase in bicycle trips is anticipated due to the increase in safety and comfort achieved by the road diet and buffered bicycle lanes. Road diets calm traffic, and reduce vehicle speeds. Buffered bicycle lanes increase horizontal separation between bicyclists [sic] and cars. All users [sic] groups who desire to walk or bike in the corridor will benefit." But it was just a bait-and-switch, and the administration now claims unprotected bike lanes are too

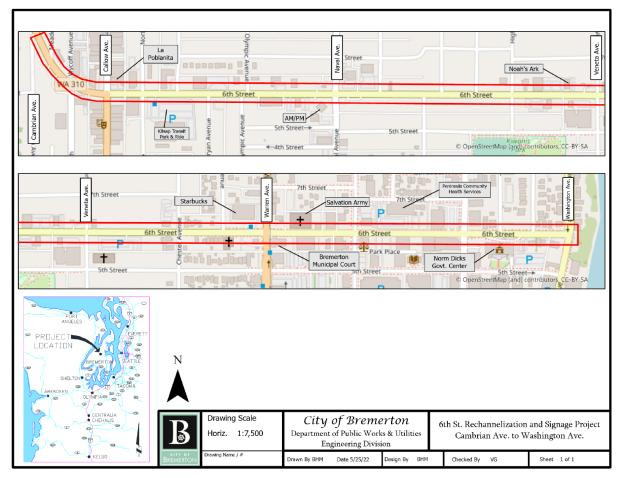
complicated for Phase III. More on that later.

The 'Exemptions' clause in the Bremerton Complete Streets Ordinance notes that the 6th Street repaving project is not an obvious candidate for any of those exemptions, and an exemption was never sought by Public Works. According to BMC 11.10, the administration had the option to exempt itself from complete streets requirements, but they ignored that process. To activate an exemption, "[t]he Director of Public Works will notify the Public Works Committee of project exceptions to the complete streets program set forth in subsection (b) of this section prior to exception being granted..." Public Works Director Thomas Knuckey has never presented an exemption to the Public Works committee for any of the first two Phases of the 6th Street Repaving, in violation of BMC 11.10.

The complete streets ordinance has no enforcement mechanism, such as fines or an appeals process, despite decisions like these failing to implement it endangering the hundreds of kids who go to school near 6th Street. Such a toothless ordinances can be ignored. In the absence of a means to legally enforce this code, a political solution is required.

#### The \$3 Million Per Mile Bike Lane

Clearly unsupportive of a near-term, inexpensive bike lane on 6th, the Wheeler administration instead showed what a champagne budget might buy. In 2022, the administration applied for (but did not win) a \$737,000 Federal grant administered via the Puget Sound Regional Council (PSRC), The grant only covered engineering (\$700,000) and right-of-way purchases (\$150,000) to blow out intersections. The eventual \$4.1 million price tag would have included \$3 million plus for construction and would have required a nearly \$600,000 match from city funds. Construction wouldn't have begun until 2028. A 1.4-mile bike lane that costs \$4.1 million might have been the most expensive paint-only bike lane in American history.



A portion of the street engineering drawings of the 6th Street bike lane from the \$4.1 million 2022 PSRC grant. The City did not win this grant. (City of Bremerton)

The Wheeler administration's preference for grand, expensive streets projects forces two great costs upon Bremerton. The first cost is that large grants require large matches from City funds, which compete with sidewalks and homeless services. Secondly, the large grants reduce focus on practical solutions, like connecting existing bike lanes into a comprehensive network. For instance, a two-block gap separates Bremerton's new 11th Street (Manette neighborhood) bike lane from the Manette Bridge bike lane.

# "It's Too Hard" – The City's Resistance to a Safe 6th Street

The Wheeler administration claims they want a bike lane on 6th Street, just not now and not inexpensively. The administration provides two rationales against building the 6th Street road diet in 2024. First, they say, it's impossibly difficult to 'rechannelize' the street on such short notice. Secondly, they will win a large grant

to complete the work at some point in the distant future.

The 'it's too hard' argument was elucidated in an <u>email Public Works Director Knuckey sent to City Council</u> on Oct 18, 2023. Several points are easily rebutted.

- It's too hard #1: "There is a common misconception regarding [that] believing the project would be low-cost and limited... to re-channelize 6<sup>th</sup> Street," Stuckey wrote. Yes we do think that, because that's what Public Works repeatedly told citizens and Council. In multiple statements from 2020 to 2022, Public Works officials repeatedly stated that the road diet could be easily achieved in Phase III (presumably to avoid having to complete it section by section in Phases I and II.) One example from a July 2020 Public Works committee meeting when Councilmember Lori Wheat said: "Did you say that the third phase of the 6th street preservation project from Warren Avenue to Naval... could be done concurrent with the third phase of the project, the Naval to Warren portion?" Shane Weber, Public Works engineer replied, "When you convert from a four to three lane facility you are not moving the curb, you are just changing the channelization in-between, so it's a pretty easy forward compatibility project for us to implement."
- It's too hard #2: "We currently estimate the cost to design and construct the re-channelization at \$2.5 million" Lots of cities do road diets during repaving, when machinery is already in place and they are painting lines anyway. From a 2013 study of the costs of building bike infrastructure projects in Portland, Oregon. "The City of Beaverton, Oregon, installed bike lanes on a one-mile stretch (two miles of bike lanes total) of a residential, collector road ... The project cost \$5,000 for design and engineering, \$2,400 for labor, \$6,000 for materials, and \$250 for equipment, for a total of \$13,750, or \$1.30 per foot." A separate, 2018 Federal Highway Administration study estimated the cost of a road diet to be \$100,000 per mile.
- Phase III funds can't build bike lanes: "A further note that the grant funding that is being used for this work is for "pavement preservation" only, which generally includes the overlay and related work." That's simply untrue. The official Phase III\_Notice to Consultants also included language placing the bike lane firmly inside the anticipated 'Scope of Work.' "...The City may elect to have the re-channelization completed as part of the project or have the project designed to be forward compatible with a future project to rechannelize to this lane configuration. The CONSULTANT shall consider this in their approach to the project."
- "[N]one of the evaluations or design has been completed yet": In fact, a tremendous amount of work has been done to plan for the 6th Street road diet since 2007. One recent example is the: 2020 6th Street Road Diet Traffic Engineering Maps that were created for the City of Bremerton by PH Consulting, completed as part of a grant application. Another is the 2020 6th/11th Corridor Feasibility Study This \$100,000, 250-page '6th/11th 2020 Corridor Study' analyzed pre-pandemic traffic flows at every major intersection along Central Bremerton's 6th Street and 11th Street. The study concluded: "A road diet is typically the preferred tactic for minor and collector arterials, while access management is typically the preferred tactic

- for principal arterials. Following this logic, 6th Street is a logical candidate for a road diet."
- Too much traffic: Bremerton's 6th Street has a 12,000 average daily traffic (ADT) count, which opponents claim is too high for a simple Road Diet. That's simply not factual. The <u>Federal Highway Administration</u> compiled maximum 'Average Daily Traffic' ADT recommendations for road diets from local transportation departments across the country. Seattle was up to 25,000 ADT, Chicago: 15,000-18,000 ADT, and Kentucky up to 23,000 ADT.

Opponents of a road diet on 6th Street view the project as 'anti car.' While 4-to-3 road diets do have some negative effects on rush hour commuters, like lengthening rush hour queues at stoplights, dozens of studies show road diets <u>don't</u> <u>significantly</u> increase travel time.

And road diets provide a <u>plethora of benefits to cars</u>, including reducing crashes and improvements for cars entering the road diet street from driveways and side streets. Road diets reduce both excessive speeding and erratic driving by impatient drivers (like sudden weaving to avoid a turning car or bus stop). And road diets make congested car/bike/pedestrian interactions less stressful for drivers by making bikes and peds more predictable — bikes stay in the bike lane and kids don't dash across four lanes of traffic. The 6th Street road diet is not part of the so-called 'war on cars.'

### The Politics of Bremerton's 6th Street Road Diet

The single greatest obstacle to 6th Street – and the larger multimodal network – is Bremerton Public Works Director Tom Knuckey. Knuckey has a long history (26 years in Bremerton Public Works) of opposing bike projects in general and 6th Street in particular. Presumably, he believes a 6th Street road diet will have negative impacts on car traffic, which is a defensible position. But Knuckey doesn't make the traffic case, instead he argues that it's simply impossible to build a paint-only road diet in 2024, given various and sundry technical and funding complications.

The Public Works director's boss, Mayor Wheeler, has full authority to change his mind and support the 6th Street road diet, and he just might. Mayor Wheeler showed keen understanding of the importance of a multimodal (buses, bikes and cars) transportation network with the results of the 2023 Joint Compatibility Transportation Study (JCTP) a Department of Defense-funded, long-term transportation study he chaired. JCTP recommended an enlightened set of recommendations to accommodate sailors and citizens for Bremerton's rapid growth, including a 6th Street road diet. But the Mayor has been unable or unwilling to direct his staff to accomplish the long term goals which he championed in the JCTP. Maybe that will change.

#### **Preferred Alternative (continued)**

- Build transit capacity and reliability
  - More bus routes to the shipyard
  - High frequency shuttle service between Park-and-Rides and downtown.
  - Support BAT lane on SR 303
- Build Active Transportation projects downtown and near NBK that will support/drive mode shift
  - · 6th Street Road Diet
  - · Naval Avenue Road Diet
  - Add bike facilities on 1st Street between Naval Ave and Calloway
  - · Active transportation projects in SR 303 Study, south of Warren Ave Bridge
  - Support Mobility Hubs at Gateway Park-and-Ride
  - Build Mobility Hub on City owned property at 4<sup>th</sup>/Park
  - Bike lane between 4<sup>th</sup>/Park mobility HUB and 6<sup>th</sup> Street
  - Bike facility on Shorewood Drive, connecting to bike facilities on Kitsap Way
  - Bike lockers near State, Burwell and Bremerton gates
  - Improve sidewalks within 10-minute walkshed of all gates
  - · Pedestrian improvements at strategic locations

B Parametrix
ISANTING, PANNING, DYNORMANIA SCINCIS

13

A slide of the 'Preferred Alternative' for Bremerton's transportation future from the Joint Compatibility Transportation Plan, chaired by Bremerton Mayor Wheeler. Note that the 6th Street road diet is the first active transportation recommendation. (Parametrix Engineering)

The other political force in Bremerton is the city council. At least four councilmembers have expressed to advocates that they favor the 6th Street road diet, as a majority of council always has. Council is considering a resolution to reinforce the complete streets ordinance, with a focus on 6th Street. But the City council can't force the mayor to obey the law. The council's strongest power is the 'power of the purse,' which they could use to attach a rider to the \$350,000 City match, requiring the bike lane and providing extra city funds to support engineering studies. Maybe they will.

By 2040, Bremerton's population is projected to increase by 50%, and employment at the Central Bremerton Naval Shipyard will increase by 25%. Bremerton simply cannot increase its car carrying capacity to meet that growth. It must focus on transit and multimodal travel and create safe transportation options for residents and commuters to coexist in a crowded city. 6th Street is the lowest hanging multimodal fruit in a city that desperately needs future-oriented transportation solutions.

Join others to support safe and active streets in Bremerton at the <u>Rally for 6th</u> <u>Street Road Diet, Wednesday, November 1, 5:30pm</u>. Meet at the Norm Dicks Government Building, Kitsap County Health.

Bremerton's Bike Network Approaches Its Moment of Truth

Thank you Council members for the opportunity to speak today.

I'm Dianne Iverson, resident of Bremerton. I'm here today to show my support for a road diet on 6th street.

The City of Bremerton's 2007 non-motorized plan describes in graphical detail a future road diet on 6th street, otherwise known as a four to three lane conversion. A more upbeat description is a road *upgrade*, since it is safer for pedestrians, cyclists and cars. Many cities **require** that 4 lane roads be converted to three lanes plus bike lanes when road resurfacing occurs, unless a specific request is made for an exception to that rule. The decision to do this 6th street road upgrade was made 16 years ago when it became part of the Bremerton Comprehensive Plan.

Road diet conversions typically occur during road preservation projects because it saves money if you combine the preservation project with the re-channelization. Once the road is resurfaced, it doesn't cost any more to lay down new lane markings as replacing the old ones. The less time you spend re-constructing a street, the less time businesses are fighting to survive during the construction process. It's a win win for the city, small businesses, and residents to do re-channelization during routine road preservation projects.

A 4 to 3 lane conversion significantly reduces car, bike, and pedestrian accidents. Communities usually see an increase in pedestrian and bicycle volumes. Vehicle throughput generally stays about the same, but there is a reduction in top vehicle speeds and crash rates.

That is why I support a 4 to 3 lane conversion.

The city already paid PB engineering in Tacoma to design the re-channelization with bike lanes using just paint. Based on this design, the road diet can be painted now. The option to do the road diet on 6th street is included in the phase 3 road preservation grant. It's eligible, within scope.

Save the taxpayers money, and mandate that a 6th street road diet be implemented as promised during phase 3 of the road preservations project. The grant has a deadline of 2025, not 2024. There's enough time to do this right. It's been 16 years in policy. It's time to follow policy and do what the community wants.

From: dianne iverson < diverson 1950@gmail.com>

Sent: Thursday, November 2, 2023 8:52 PM

To: City Council < City. Council@ci.bremerton.wa.us>

Cc: Dianne Iverson <a href="mailto:diverson1950@gmail.com">diverson1950@gmail.com</a>

Subject: Copy of Public Recognition: Dianne Iverson Nov 1, 2023

## Madrona-Shorewood Neighborhood Concerns regarding Proposed Homeless Shelter adjacent to 100 Bay Vista Avenue Presented to Bremerton City Council Wednesday, November 1, 2023

### **Introduction:**

Good evening councilmembers. Although not on your agenda tonight, but certainly of great concern to residents of Shorewood, Madrona Point and Bay Vista neighborhoods, is the notion of the City determinedly pushing to site a particular type of homeless shelter at 100 Bay Vista avenue; without adequate consideration of the needs of our homeless population or the safety of the neighborhoods in which we live.

Our biggest concern is that the Mayor appears to be dictating a solution without the meaningful input of critical stakeholders, - - promoting to this Council only the model he has already chosen and limiting this Council's ability to consider this issue holistically. Also concerning, is that the Mayor may use informal or formal declaration of an "emergency" to further circumvent the council's decision making authority and allow the City to force a shelter through without the voice of the people and the Council elected to represent us.

### We want to be clear about two things:

- 1.) Building a structure on an unprepared site in NOT an "emergency" response. It would be ludicrous for the City to (formally or informally) declare this an emergency when it intends to take 6-8 months to provide a response. The Mayor has already acknowledged that Salvation Army has opened its Emergency Winter Shelter through April of 2024....so any plan by the City for a project that stems well into the next calendar year needs to follow established public process.
- 2.) The solution Mayor is insisting upon a "Sprung Shelter" is a model of the past, not the future. Sprung shelters were initially designed to meet the needs of able-bodied males prospectors and cowboys in 1887 and the concept went on to be applied to military, sports and industrial population uses. But, without significant modification, the simplistic design of a sprung shelter have been proven inadequate to meet the needs of our most marginalized, vulnerable homeless females, children, high medical needs, and LGBTQ– and can, in fact, be quite dangerous for them.

We are here tonight to present a number of questions and concerns that must be meaningfully addressed before the Council can properly determine what location and what type of shelter will best serve the homeless in our community. We ask you to engage with us on this issue - listen carefully to our questions, seek out the additional information needed, demand the cooperation of the city, and hold robust and thoughtful discussion on these issues – for as long as it takes – before voting on any proposal to begin construction of a shelter in Bremerton.

1. Initially, the Mayor stated that he would bring forth three possible shelter models for consideration – campground, pallet, and congregate.

However, since last month he has spoken to City Council only about the "congregate housing" model, referred to as a "Sprung Shelter." Sprung shelters focus on bulk overnight warehousing of the homeless and are the least compassionate, least safe shelter model.

Why has the Mayor chosen not to provide the council with objective information (pros & cons, costs, timelines) for each of the three models he initially identified?

And, why have you, City Council, not insisted that the City fully educate you on each alternative?

At your last study session, the City showed you an eight minute marketing video in a blatant attempt to "sell" you on the idea of supporting a congregate "Sprung Shelter" model. The facilities successfully portrayed in that video were located in industrial or core city areas....not at all like the urban neighborhood that the City proposes be used for the Bremerton project. Does the City have similar slick videos touting the campground and pallet model approaches? Shouldn't these other models get equal time with you?

Are you content that you will be asked to make a decision on one model without understanding any other available options? Because we are not content with that.

This council has a duty to make a fully informed decision and not allow itself to be led by the Mayor's political desires. If the Mayor will not work collaboratively or provide you objective information on each model, what does the council intend to do to get yourselves that information before the scheduled December 6 vote?

2. The Mayor was quoted in The Kitsap Sun as saying: "The preferred alternative will be what provides the opportunity for folks to be able to transition from being homeless...".

However, It appears the Mayor has settled on the congregate (warehouse) model, which research shows has the absolute LEAST chance of successfully transitioning homeless people into stable housing.

And, he has championed his choice without providing any details at all to the public or the council. Can City Council articulate a full description of this proposed shelter and its intended purpose? Can you walk us through what 24 hours, or perhaps 2 weeks, in the Mayor's shelter looks like? Is it an overnight only facility?

Or will it provide full-time, longer shelter?

What does temporary mean for the people who come here?

Is there a curfew?

Are pets allowed?

Can a person securely lock up their possessions? Can they stay all day?

Is there a laundry?

Is there medical assistance?

Are support services available?

Where will they park their cars? (yes, some of them do have cars).

How, exactly does a homeless person "transition" into stable housing, unless they have a safe place to leave their valuables while they go on a job interview or access support services?

As they strive for self-sufficiency, how do they make this transition without a guaranteed 24 hour shelter spot to return to after they work all day, or all evening, or all night?

The Mayor has stated that there will be some availability to stay in the shelter during the day, but does that mean a person who finds employment working a night shift will be provided a quiet place to sleep during the day?

Exactly what evidence has the Mayor provided to you to support that his proposed "congregate/warehouse" shelter successfully addresses his stated goal and the concerns we have just mentioned?

3. What evidence does the City Council have that ANYONE in the Bremerton community is in support of the Mayor's congregate/warehouse model, other than his own administrative team?

Can you point to any public endorsement statements from our key social services and safety agencies in support of this proposed site and model?

We know the Mayor has had conversations with many agencies and organizations, however, **we** see **NO** evidence of public support for the proposal from any of these critical partners, including:

- Peninsula Health Services
- Kitsap Mental Health
- Kitsap Community Resources
- Bremerton Housing Authority
- St. Vincent de Paul
- Rescue Mission
- Kitsap Public Health Department
- CHI Franciscan Healthcare
- Bremerton Police Chief
- Bremerton Fire Marshall
- Bay Vista Residents Advisory Council

Where are their voices? What are they saying? You need to ask!

4. We are very concerned about the Mayor's inconsistent representation about whether this is an "Emergency" shelter, or a "temporary" shelter.

The Mayor first called this an "Emergency Shelter" however he has also acknowledged that the Salvation Army will be opening an Emergency Shelter for the winter beginning November 1st through April 30th. As such, it appears the emergent need has been addressed.

When a City Council member was asked why the City Council has not been included in the decisions on project site or type of structure, the Council member informed us, "Mayor Wheeler told us, when I asked about this, that he had diverged from the usual procedure ... because it was an emergency situation."

However, Mayor Wheeler has stated to members of our neighborhood that "I have not declared a state of emergency. All noticing and public outreach will be in accordance with local and state laws."

However, he has moved ahead with an agreement with Parametrix to do 30% design work for the site. We understand he does not have to appear before Council until costs expended rise above \$100 thousand, but when one of our neighbors noted that this kind of rolling expenditure is not at all usual policy, the Mayor indicated that the move was necessary "to resolve an emergency situation."

The narrative surrounding this project has contradicted itself:

- Is the term "emergency" just being thrown out informally as hyperbole to create cover for making decisions and spending public funds without following mandated processes?
- If an "emergency" truly exists, how can you approve a response that will take 6-8 months to manifest?
- If the structure itself is temporary, what is the proposed lifespan of the project?
- If the project is temporary, what is the long term plan for providing transitional shelter for our unhoused neighbors?
- If we spend resources on a "band-aid" proposal, how will that impact having resources to address the problem in the long term?

Given the amount of grading required for this site and the estimated construction costs of \$1.6 - 4 million dollars, this is a MAJOR project.

We as a community, and you Council Members as the voice of the tax payers, must demand that this project go through the full regulatory process – including true community engagement; more in depth studies into shelter types; assessment of all truly viable locations; and support needs services availability.

### 5. Who will staff and maintain this facility?

We have heard that the City intends to ask Salvation Arny to staff and run the facility. We have concerns about that, due to the fact that some of our currently unhoused population have already fully rejected organizations with religious ties; or been denied services by that establishment. And, it is our understanding that Salvation Army cannot accept anyone with medical issues (ie; incontinence) or other high medical needs.

In addition, the drop-in, congregate model has no apparent ability to screen for violent criminal history prior to admittance. What is the City's back-up plan if Salvation Army cannot/will not provide the necessary staffing?

Who will be providing security for this facility? Additionally, which entity will provide maintenance and repairs in this facility?

If it's the City, is this an efficient use of existing staff, or will the City be asking for even more employees to cover the work?

Also, we want to note that cities across the country that are better resourced and more fully staffed than Bremerton, have failed miserably in their attempts to direct manage homeless shelters.

How has the Mayor proven to you that his staff has the expertise, experience and time to manage this shelter directly, without it resulting in the same failure that other cities have experienced?

6. Why is the City not reaching out to local businesses near their proposed site to let them know what is happening?

Is the plan just to get this passed through City Council and then let businesses fend for themselves, or pack up and leave our area?

Our business neighbors on Kitsap Way have dealt with the increased challenges of homelessness for several years now. Many of our fast-food/coffee shops now limit access to their lobby, or close them entirely. This is because of the demand for toilet facilities and a place to sit/sleep out of the elements. If the congregate/warehouse model being pushed by the City does not provide adequate indoor shelter around the clock, it will simply be dumping more homeless to fend for themselves all day on Kitsap Way.

This will likely lead to more crime, more sanitation issues, more unsafe sidewalks and streets.... And more businesses that shutter and leave our neighborhood.

While we may survive just fine without these small businesses, we are also concerned with our few essential service providers. We have only one grocery store (Winco) and two essential pharmacies (Rite Aid & Walgreens) in our neighborhood. They each suffer the impact of the homelessness and mental health crises on an ongoing basis.

We are concerned that we are already approaching the tipping point for these businesses to decide to move out of our immediate community.

How has the City indicated they will support these businesses to ensure they are able to continue to provide essential goods and services in our neighborhood?

7. The City's proposed shelter site places at risk the vulnerable populations which live directly across the street in the Bay Vista Community.

Bay Vista was redeveloped by Bremerton Housing Authority to provide Section 8 public housing, as well as low-income (public voucher supported) housing for vulnerable populations - including women escaping domestic violence, single parents with young children, elderly requiring assisted living, and persons with physical, mental, and/or emotional disabilities.

These are people who have already suffered immense challenges in life and who rely on the City and Bremerton Housing Authority to ensure they reside in a safe, healthy and stable environment.

To import and house across the street from them an even more disadvantaged, vulnerable and unstable population seems unwise at best and perhaps even cruel. If the shelter is not well thought out and well implemented, the vulnerable residents of Bay Vista will be the victims of the City of Bremerton's collective leadership failure.

Residents in public housing do not have the option to move.

People receiving housing vouchers may be able to move but, in reality, such moves are unattainable, given the lack of available rentals in our city and the costs of security deposits and moving household goods.

So these folks are stuck with your decisions, for better or for worse.

Also, of notable concern, is the unsecured children's playground located directly across from the proposed shelter site.

Typical in a low-income area, this playground is the primary recreation/physical activity outlet available to the children of Bay Vista. Some of these children play unsupervised, as their parent(s) work or attend to other requirements of daily living.

Congregate/warehouse model shelters typically do not have the ability to screen for criminal history, and even if the shelter turns away a known violent offender or pedophile, it will already have drawn that harm to the immediate environment.

How does the Council intend to protect these vulnerable children from the increased number of adult strangers who will have unfettered access to this playground?

8. Both our housed and unhoused neighbors need the City Council to educate itself on other shelter models.

One that stands out to us, is Pallet Shelters.

Our own research has shown us that Pallet shelters are a much safer option for women, children, persons who identify differently than they may "present," and those with disabilities, or medical needs. Pallet shelters can be fenced from intrusion, require applications, screen for violent criminal history, and provide successful transition into long term stable housing by providing needed support services.

Also, Bremerton has several local social service agencies building an impressive track record for working collaboratively to create innovative, successful housing options for difficult to serve populations – for example: Pendleton Place; Mills Crossing, Evergreen Bright Start.

Why is the City refusing to engage meaningfully with these local agencies or accept their wisdom about which option truly will best serve the needs of Bremerton?

Kitsap Community Resources; Kitsap Mental Health; Bremerton Housing Authority; Peninsula Health Services; Rescue Mission... they have already created very successful housing options in Bremerton, and the wisdom and experience of these agencies is readily available for the asking.

While we understand the Mayor has talked *TO* these agencies, we see no evidence that he has yet been willing to accept their feedback or alter his course.

We encourage you, City Council, to invite these agencies to educate your further, before you are pressured into taking an uniformed vote.

### Closing:

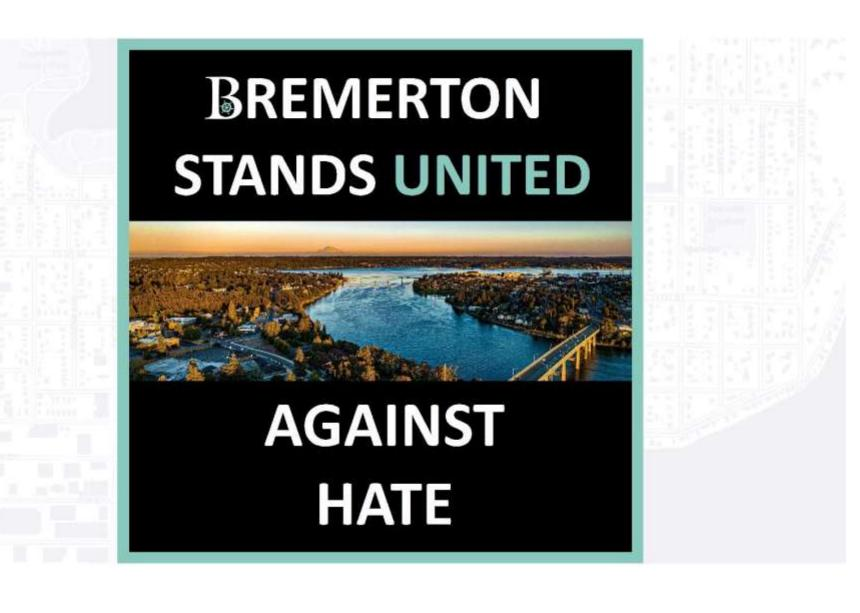
The homeless issue in our city is growing more desperate as time goes by. We understand that our city leaders are past due in timely addressing the plight of our unsheltered neighbors. We also absolutely insist that you take action only after engaging in a transparent, collaborative, informed process. The Mayor's proposal, while well intended, is inadequate to meet the needs of our community. The model he has chosen has little chance of successfully meeting his stated goals, or the broader goals of our community in effectively addressing the needs of our homeless. The Mayor and this Council must choose the option that best ensures that our unhoused residents using a transitional housing facility will be safe and receive the support they need to successfully move on to more stable housing. The Mayor and the Council must also ensure the safety and well being of the surrounding residential neighborhood(s) in which any transitional housing project is located. You, City Council, must stay in control of this process and ensure that adequate guardrails are put in place to protect all of us. It is not too late for this Council to do its job properly. Our unhoused and housed residents are relying on you to do so.

# Published for November 1 Council Meeting

<u>Item 8 – Council Reports</u>

## District 3 Report

November 1, 2023







LOCAL BIZ NATION SPORTS ENTERTAINMENT LIFE HOMES OPINION | THETICKET JOBS EXPLORE VAII Sections

Politics Law & Justice Watchdog Mental Health Project Homeless Education Traffic Lab Eastside Environment Obituaries

Local News | Puget Sound | Traffic Lab

### WA ferry fleet loses a Seattle to Bremerton boat; strain continues

Oct. 30, 2023 at 2:20 pm



The Space Needle is seen as a cross member walks the car duck of the Washington State Ferry Chinacian departing for Bernserton, (Ken Lambert / The Seattle Rines, 2021)



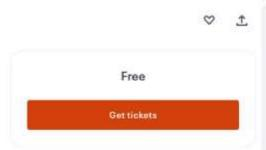
## TARGET HOUSING


KITSAP HOUSING SUMMIT

Thursday, November 9

### Target Housing Fall Breakout Session

Target Housing Breakout will feature a presentation addressing Affordable Housing in Kitsap as well as a Q&A Session with the audience.









### VETERAN'S DAY

HONORING ALL WHO SERVED

### **NOVEMBER 11th**

Ceremony (10:30-11:30)

Bremerton High School Band, Keynote Remarks, Ceremonial Bell Ringing, Rifle Salute, Taps

Displays (9:00-1:00)

Antique Military Vehicles, Vintage Military Uniforms, Displays by Community Partners, Free Refreshments, and more ...

Kitsap Sun Pavilion, Kitsap County Fairgrounds